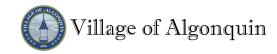


## **PERMITS ISSUED ANALYSIS**

DEPARTMENT: COMMUNITY DEVELOPMEN

PROJECT TYPE	PER ISSUED V		05/01/25 TO 0 EST VALUE	)5/31/25 FEES	ISSUED \		S YEAR TO DATE EST VALUE	 FEES
SHED SHED SLAB SHED PIERS FENCE	1 1 1	0 0 0	15,920 0	45.00 45.00 45.00	1 1 1	0 0 0	15,920 0	45.00 45.00 45.00
PROJECT TOTALS	3	0	15,920	135.00	3	0	15,920	135.00
NEW DWELLING (LEGACY) TEMP CERTIFICATE OCCUPANCY CERTIFICATE OF OCCUPANCY RES	1 1	0	0	75.00 50.00	1 1	0	0	75.00 50.00
PROJECT TOTALS	2	0	0	125.00	2	0	0	125.00
NEW RESIDENTIAL BUILDING NEW RESIDENTIAL BUILDING WATER METER TEMP CERTIFICATE OCCUPANCY CERTIFICATE OF OCCUPANCY RES	37 39 14 2	0 0 0 0	7,866,266 0 0 0	1,039,403.19 24,276.00 1,275.00 100.00	37 39 14 2	0 0 0	7,866,266 0 0 0	1,039,403.19 24,276.00 1,275.00 100.00
PROJECT TOTALS	92	0	7,866,266	1,065,054.19	92	0	7,866,266	1,065,054.19
ADDITION/ BUILDOUT RESIDENTIAL ADDITION/ BUILDOUT RESIDENTIAL	1	0	47,750	401.00	1	0	47,750	401.00
PROJECT TOTALS	1	0	47,750	401.00	1	0	47,750	401.00
ADDITION/ BUILDOUT COMMERCIAL ADDITION/ BUILDOUT COMMERCIAL CERTIFICATE OF OCCUPANCY RES	2 1	0	171,985 0	9,060.00 100.00	2 1	0	171,985 0	9,060.00 100.00
PROJECT TOTALS	3	0	171,985	9,160.00	3	0	171,985	9,160.00
PATIO PATIO WALKWAY ELECTRIC BASIC GAS PERMIT EXTENSION 1	20 2 1 1	0 0 0 0	0 0 0 0	945.00 90.00 45.00 45.00	20 2 1 1 1	0 0 0 0	0 0 0 0	945.00 90.00 45.00 45.00 .00
PROJECT TOTALS	25	0	0	1,125.00	25	0	0	1,125.00
DRIVEWAY/ APPROACH WALKWAY DRIVEWAY/ APPROACH	1 40	0	0	45.00 1,845.00	1 40	0	0	45.00 1,845.00
PROJECT TOTALS	41	0	0	1,890.00	41	0	0	1,890.00
WALKWAY PATIO WALKWAY	1 3	0	0	45.00 135.00	1 3	0	0	45.00 135.00
PROJECT TOTALS	4	0	0	180.00	4	0	0	180.00



## **PERMITS ISSUED ANALYSIS**

FIREPIT/ FIREPLACE

MAY 2025

DEPARTMENT: COMMUNITY DEVELOPMEN

PROJECT TYPE	PI ISSUED	ERMITS FRO VOIDED	M 05/01/25 TO 0 EST VALUE	05/31/25 FEES	 ISSUED	PERMIT VOIDED	S YEAR TO DATE - EST VALUE	FEES
FIREPLACE	2	0	0	90.00	2	0	0	90.00
PROJECT TOTALS	2	0	0	90.00	2	0	0	90.00
FENCE FENCE	27	0	0	1,215.00	27	0	0	1,215.00
PROJECT TOTALS	27	0	0	1,215.00	27	0	0	1,215.00
RETAINING WALL RETAINING WALL	1	0	0	178.00	1	0	0	178.00
PROJECT TOTALS	1	0	0	178.00	1	0	0	178.00
DECK DECK	11	0	0	1,695.00	11	0	0	1,695.00
PROJECT TOTALS	11	0	0	1,695.00	11	0	0	1,695.00
POOL/ HOT TUB PATIO POOL/ HOT TUB GAS FENCE	1 8 5 2	0 0 0 0	0 0 0 0	45.00 1,440.00 225.00 90.00	1 8 5 2	0 0 0 0	0 0 0 0	45.00 1,440.00 225.00 90.00
PROJECT TOTALS	16	0	0	1,800.00	16	0	0	1,800.00
PERGOLA/ ARBOR/ GAZEBO AWNING/ CANOPY	1	0	0	45.00	1	0	0	45.00
PROJECT TOTALS	1	0	0	45.00	1	0	0	45.00
ROOF ROOF SIDING WINDOWS	17 2 1	0 0 0	0 0 0	822.00 90.00 45.00	17 2 1	0 0 0	0 0 0	822.00 90.00 45.00
PROJECT TOTALS	20	0	0	957.00	20	0	0	957.00
SIDING SIDING WINDOWS	6 1	0	0	270.00 45.00	6 1	0	0	270.00 45.00
PROJECT TOTALS	7	0	0	315.00	7	0	0	315.00
DOORS SIDING DOOR	1 13	0	0	45.00 585.00	1 13	0	0	45.00 585.00
PROJECT TOTALS	14	0	0	630.00	14	0	0	630.00



## **PERMITS ISSUED ANALYSIS**

**WINDOWS** 

MAY 2025

DEPARTMENT: COMMUNITY DEVELOPMEN

PROJECT TYPE	P	ERMITS FROM	M 05/01/25 TO 05 EST VALUE	5/31/25 FEES	 ISSUED	PERMITS VOIDED	YEAR TO DATE EST VALUE	 FEES
WINDOWS	18	0	0	1,935.00	18	0	0	1,935.00
PROJECT TOTALS	18	0	0	1,935.00	18	0	0	1,935.00
REMODEL/ REPAIR RESIDENTIAL REMODEL/ REPAIR RESIDENTIAL	4	0	0	2,561.00	4	0	0	2,561.00
PROJECT TOTALS	4	0	0	2,561.00	4	0	0	2,561.00
REMODEL/ REPAIR COMMERCIAL CERTIFICATE OF OCCUPANCY RES	2	0	0	720.00	2	0	0	720.00
PROJECT TOTALS	2	0	0	720.00	2	0	0	720.00
COMMUNICATION ANTENNA COMMUNICATION ANTENNA(S)	1	0	0	85.00	1	0	0	85.00
PROJECT TOTALS	1	0	0	85.00	1	0	0	85.00
BLDG REROOF COM REROOF COM	1	0	0	85.00	1	0	0	85.00
PROJECT TOTALS	1	0	0	85.00	1	0	0	85.00
ELECTRIC ELECTRIC BASIC	1	0	0	45.00	1	0	0	45.00
PROJECT TOTALS	1	0	0	45.00	1	0	0	45.00
ELECTRIC GENERATOR GENERATOR	1	0	0	145.00	1	0	0	145.00
PROJECT TOTALS	1	0	0	145.00	1	0	0	145.00
SOLAR PANEL SOLAR PANEL	2	0	0	200.00	2	0	0	200.00
PROJECT TOTALS	2	0	0	200.00	2	0	0	200.00
FIRE SPRINKLER FIRE SPRINKLER	1	0	0	85.00	1	0	0	85.00
PROJECT TOTALS	1	0	0	85.00	1	0	0	85.00
FIRE ALARM FIRE ALARM	3	0	0	255.00	3	0	0	255.00
PROJECT TOTALS	3	0	0	255.00	3	0	0	255.00
HVAC HVAC (AC+FURNACE) REPLACE RES	7	0	0	315.00	7	0	0	315.00



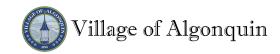
**PERMITS ISSUED ANALYSIS** 

**PROJECT TOTALS** 7 0 0 315.00 7 0 0 315.00

MAY 2025

DEPARTMENT: COMMUNITY DEVELOPMEN

PROJECT TYPE	PE		05/01/25 TO 0 EST VALUE	5/31/25 FEES	ISSUED '		TS YEAR TO DATE EST VALUE	FEES
HOME OCCUPATION HOME OCCUPATION REGISTRATION	1	0	0	.00	1	0	0	.00
PROJECT TOTALS	1	0	0	.00	1	0	0	.00
BUSINESS REGISTRATION BUSINESS REGISTRATION	2	0	0	.00	2	0	0	.00
PROJECT TOTALS	2	0	0	.00	2	0	0	.00
WATER HEATER/ SOFTENER PLUMBING REPLACE	10	0	0	100.00	10	0	0	100.00
PROJECT TOTALS	10	0	0	100.00	10	0	0	100.00
SEWER SERVICE REPAIR SEWER SERVICE REPAIR	1	0	0	75.00	1	0	0	75.00
PROJECT TOTALS	1	0	0	75.00	1	0	0	75.00
REPLACE WATER METER ONLY WATER METER	1	0	0	2,564.00	1	0	0	2,564.00
PROJECT TOTALS	1	0	0	2,564.00	1	0	0	2,564.00
IRRIGATION SYSTEM IRRIGATION PERMIT	1	0	0	90.00	1	0	0	90.00
PROJECT TOTALS	1	0	0	90.00	1	0	0	90.00
PARKING LOT COMMERCIAL PARKING LOT COMMERCIAL	3	0	0	329.15	3	0	0	329.15
PROJECT TOTALS	3	0	0	329.15	3	0	0	329.15
EVENT SPECIAL/ PUBLIC SPECIAL EVENT PUBLIC EVENT	2 1	0	0	250.00 50.00	2 1	0 0	0	250.00 50.00
PROJECT TOTALS	3	0	0	300.00	3	0	0	300.00
SIGN/ BANNER SIGN NON-ILLUMINATED SIGN GROUND OR FREESTANDING SIGN ILLUMINATED SIGN WALL/ PROJECTING	2 46 1 1	0 0 0	0 0 0 0	150.00 6,986.00 135.00 75.00	2 46 1 1	0 0 0	0 0 0 0	150.00 6,986.00 135.00 75.00
PROJECT TOTALS	50	0	0	7,346.00	50	0	0	7,346.00
DEPARTMENT TOTALS	383	0	8,101,921	1,102,230.34	383	0	8,101,921	1,102,230.34



#### **PERMITS ISSUED ANALYSIS**

REPORT TOTALS 383 0 8,101,921 1,102,230.34 383 0 8,101,921 1,102,230.34

\*\* END OF REPORT - Generated by Heena Lee \*\*



#### PERMITS ISSUED ANALYSIS

**MAY 2025** 

DEPARTMENT: COMMUNITY DEVELOPMEN

PROJECT : SHED DETAIL

APPLICATION REF EST COST LOCATION PARCEL CODE
OWNER
66683 15,920 1685 CEDARWOOD LANE 19-35-129-004

TIMOTHY GALLAGHER

PERMITS 05/01/25 - 05/31/25 PERMITS YEAR TO DATE PERMIT NUMBER EST COST ISSUED EXPIRES **TYPE STATUS** EST VALUE FEES **EST VALUE** FEES B20224673 SHED PIERS ISSUED 15,920 05/15/25 11/11/25 15,920 45.00 15,920 45.00 0 45.00 45.00 AF20224670 **FENCE ISSUED** 15,920 05/15/25 11/11/25 0

DESC OF WORK:

SHED REMOVAL AND REPLACEMENT, SHED FOOTINGS FOR NEW SHED

FENCE REPLACEMENT IN BACKYARD

PARTIES INVOLVED:

GEN CONTRA ROYAL FENCE INC GEN CONTRA SHED CRAFTERS OTHER SHED CRAFTERS

OTHER GUERO'S LAWN & LANDSCAPE

PROPOWNER TIMOTHY GALLAGHER

APPLICATION TOTALS 90.00 90.00

66692 7,500 1020 PAR DRIVE 18-36-451-004 JOHN MASSONG

PERMITS 05/01/25 - 05/31/25 PERMITS YEAR TO DATE PERMIT NUMBER TYPE STATUS EST COST ISSUED EXPIRES EST VALUE FEES EST VALUE **FEES** A20224575 SHED SLAB ISSUED 7,500 05/13/25 11/09/25 45.00 45.00 DESC OF WORK: INSTALL 10x12 STABLE STYLE SHED PARTIES INVOLVED: GEN CONTRA JOHN MASSONG PROPOWNER JOHN MASSONG APPLICATION TOTALS 45.00 45.00 PROJECT TOTALS 15,920 135.00 15,920 135.00

Report generated: 06/04/2025 11:50 User: hlee Program ID: pipiarpt



#### **PERMITS ISSUED ANALYSIS**

**MAY 2025** 

DEPARTMENT: COMMUNITY DEVELOPMEN
PROJECT : NEW DWELLING (LEGACY)
DETAIL

APPLICATION REF EST COST LOCATION PARCEL CODE

OWNER

55443 140,226 2 LIAM COURT 18-25-401-006

PULTE HOME LLC TAX DEPT

PERMITS 05/01/25 - 05/31/25 PERMITS YEAR TO DATE PERMIT NUMBER TYPE STATUS EST COST ISSUED EXPIRES FEES 75.00 FEES EST VALUE **EST VALUE** OT20224799 TEMP CO 140,226 05/29/25 08/27/25 75.00 ISSUED OR20224791 0 05/27/25 0 50.00 0 50.00 CO RES COMPLT DESC OF WORK: CONSTRUCT 1936 SQ FT SFD ASCEND MODEL HOME PARTIES INVOLVED: \*UNKNOWN CCA MIDWEST INC \*UNKNOWN FIVE STAR CONCRETE \*UNKNOWN INLAND ELECTRIC GEN CONTRA PULTE GROUP ADVANTAGE CONTRACTOR SOLUTINS \*UNKNOWN PULTE HOME LLC TAX DEPT PROPOWNER PLUMBING HD PLUMBING AND HEATING INC ROOFING RABY ROOFING INC \*UNKNOWN VERUNA LLC APPLICATION TOTALS 125.00 125.00 0 PROJECT TOTALS 125.00 125.00

# Village of Algonquin

#### PERMITS ISSUED ANALYSIS

**MAY 2025** 

DEPARTMENT: COMMUNITY DEVELOPMEN

PROJECT : NEW RESIDENTIAL BUILDING **DETAIL** 

APPLICATION REF EST COST LOCATION PARCEL CODE OWNER 249.712 123 ELLIS ROAD 18-36-328-011 63035

LENNAR HOMES

PERMITS 05/01/25 - 05/31/25 PERMITS YEAR TO DATE PERMIT NUMBER **TYPE STATUS** EST COST ISSUED EXPIRES EST VALUE **FEES EST VALUE FEES** 50.00 50.00 OR20224462 CO RES COMPLT 249,712 05/01/25

DESC OF WORK:

LENNAR WESTVIEW CROSSING: NEW HOME ELEV- K -5154 SQ FT HOME

LOT: 90 - PLAN: SEQUOIA / WATER METER 1"

PARTIES INVOLVED:

DEVELOPER LENNAR

ELECTRCIAN INDEPENDENT ELECTRIC CONTRACTORS

GEN CONTRA DELTA CARPENTRY CONTRACTORS

GEN CONTRA ADVANTAGE CONTRACTOR SOLUTINS

GEN CONTRA OBSIDIAN ASPLHAT PROPOWNER LENNAR HOMES

PLUMBING S3 PLUMBING AND MECHANICAL

APPLICATION TOTALS 50.00 50.00

63202 201,897 132 ELLIS ROAD 18-36-327-009 LENNAR HOMES

PERMITS 05/01/25 - 05/31/25 PERMITS YEAR TO DATE PERMIT NUMBER TYPE **STATUS** EST COST ISSUED **EXPIRES** EST VALUE FEES 50.00 **EST VALUE** FEES CO RES 50.00 OR20224767 COMPLT 201.897 05/22/25

DESC OF WORK:

LENNAR WESTVIEW CROSSING: NEW HOME ELEV G - 3773 SQ FT HOME

LOT:135 -BISCAYNE PLAN / WATER METER 1"

PARTIES INVOLVED:

DEVELOPER LENNAR

ELECTRCIAN INDEPENDENT ELECTRIC CONTRACTORS

GEN CONTRA DELTA CARPENTRY CONTRACTORS

GEN CONTRA ADVANTAGE CONTRACTOR SOLUTINS

GEN CONTRA OBSIDIAN ASPLHAT

PROPOWNER LENNAR HOMES

PLUMBING S3 PLUMBING AND MECHANICAL

APPLICATION TOTALS 50.00 50.00

65134 162,885 2916 HARNISH DRIVE 19-31-381-006 FORESTAR (USA) REAL ESTATE GROUP INC

PERMITS 05/01/25 - 05/31/25 PERMITS YEAR TO DATE PERMIT NUMBER **TYPE** EST COST ISSUED EXPIRES EST VALUE **EST VALUE FEES** STATUS FEES 162,885 05/01/25 07/30/25 OT20224446 TEMP CO ISSUED 75.00 75.00

DESC OF WORK:

HORTON GRAND RESERVE: NEW 1412 SQ FT NEW HOME

PLAN: F301 LOT #125 / WATER METER 1"

PARTIES INVOLVED:

ARCHITECT PREMIER ARCHITECTURE

Report generated: 06/04/2025 11:50 hlee Program ID: pipiarpt

# Village of Algonquin

#### PERMITS ISSUED ANALYSIS

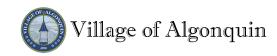
**ELECTRCIAN FORCE ELEC-TECH LLC** 

MAY 2025

DEPARTMENT: COMMUNITY DEVELOPMEN

PROJECT : NEW RESIDENTIAL BUILDING DETAIL

APPLICATION REF EST COST LOCATION PARCEL CODE OWNER GEN CONTRA D R HORTON INC GEN CONTRA ADVANTAGE CONTRACTOR SOLUTINS GEN CONTRA UPLAND CONCRETE GEN CONTRA CCA MIDWEST INC CUSTOM LAND SERICES OTHER VERUNA LLC OTHER OTHER TEMKO SIDING PROPOWNER FORESTAR (USA) REAL ESTATE GROUP INC PLUMBING ACTION PLUMBING CO INC LAZZARELLI INC ROOFING APPLICATION TOTALS 75.00 75.00 65135 168,693 2910 HARNISH DRIVE 19-31-381-005 FORESTAR (USA) REAL ESTATE GROUP INC PERMITS 05/01/25 - 05/31/25 PERMITS YEAR TO DATE PERMIT NUMBER EST COST ISSUED EXPIRES FEES TYPE STATUS EST VALUE **EST VALUE FEES** OT20224447 TEMP CO ISSUED 168.693 05/01/25 07/30/25 75.00 75.00 DESC OF WORK: HORTON GRAND RESERVE: NEW1820 SQ FT NEW HOME PLAN: F302 LOT #126 / WATER METER 1" PARTIES INVOLVED: ARCHITECT PREMIER ARCHITECTURE ELECTRCIAN FORCE ELEC-TECH LLC GEN CONTRA D R HORTON INC GEN CONTRA ADVANTAGE CONTRACTOR SOLUTINS GEN CONTRA UPLAND CONCRETE GEN CONTRA CCA MIDWEST INC CUSTOM LAND SERICES OTHER OTHER VERUNA LLC PROPOWNER FORESTAR (USA) REAL ESTATE GROUP INC PLUMBING ACTION PLUMBING CO INC PLUMBING HD PLUMBING AND HEATING INC ROOFING LAZZARELLI INC APPLICATION TOTALS 75.00 75.00 65352 226,006 357 WEST POINT CIRCLE 18-36-379-013 LENNAR HOMES PERMITS 05/01/25 - 05/31/25 PERMITS YEAR TO DATE PERMIT NUMBER **TYPE STATUS** EST COST ISSUED EXPIRES **EST VALUE FEES** EST VALUE **FEES** 226,006 05/08/25 08/06/25 от20224541 TEMP CO 100.00 100.00 ISSUED DESC OF WORK: LENNAR WESTVIEW CROSSING: NEW HOME ELEV F- 3,396 SQ FT HOME LOT: 26 - PLAN: RAINER / WATER METER 1" PARTIES INVOLVED: DEVELOPER LENNAR ELECTRCIAN INDEPENDENT ELECTRIC CONTRACTORS GEN CONTRA DELTA CARPENTRY CONTRACTORS



#### PERMITS ISSUED ANALYSIS

GEN CONTRA ADVANTAGE CONTRACTOR SOLUTINS

MAY 2025

DEPARTMENT: COMMUNITY DEVELOPMEN

PROJECT : NEW RESIDENTIAL BUILDING DETAIL

APPLICATION REF EST COST LOCATION PARCEL CODE OWNER GEN CONTRA OBSIDIAN ASPLHAT PROPOWNER LENNAR HOMES PLUMBING S3 PLUMBING AND MECHANICAL 100.00 100.00 APPLICATION TOTALS 65353 198,545 359 WEST POINT CIRCLE 18-36-379-014 LENNAR HOMES PERMITS 05/01/25 - 05/31/25 PERMITS YEAR TO DATE PERMIT NUMBER TYPE STATUS EST COST ISSUED EXPIRES EST VALUE FEES **EST VALUE FEES** OT20224538 TEMP CO **ISSUED** 198,545 05/06/25 08/04/25 100.00 100.00 DESC OF WORK: LENNAR WESTVIEW CROSSING: NEW HOME ELEV G - 3773 SQ FT HOME LOT: 27 -BISCAYNE PLAN / WATER METER 1" PARTIES INVOLVED: DEVELOPER LENNAR ELECTRCIAN INDEPENDENT ELECTRIC CONTRACTORS GEN CONTRA DELTA CARPENTRY CONTRACTORS GEN CONTRA ADVANTAGE CONTRACTOR SOLUTINS GEN CONTRA OBSIDIAN ASPLHAT PROPOWNER LENNAR HOMES PLUMBING S3 PLUMBING AND MECHANICAL APPLICATION TOTALS 100.00 100.00 65355 220.390 361 WEST POINT CIRCLE 18-36-379-015 LENNAR HOMES PERMITS 05/01/25 - 05/31/25 PERMITS YEAR TO DATE PERMIT NUMBER **TYPE STATUS** EST COST ISSUED EXPIRES EST VALUE **FEES EST VALUE FEES** 100.00 от20224539 TEMP CO ISSUED 220,390 05/06/25 08/04/25 100.00 DESC OF WORK: LENNAR WESTVIEW CROSSING: NEW HOME ELEV F- 3,396 SQ FT HOME LOT: 28 - PLAN: RAINER / WATER METER 1" PARTTES INVOLVED: DEVELOPER LENNAR ELECTRCIAN INDEPENDENT ELECTRIC CONTRACTORS GEN CONTRA DELTA CARPENTRY CONTRACTORS GEN CONTRA ADVANTAGE CONTRACTOR SOLUTINS GEN CONTRA OBSIDIAN ASPLHAT PROPOWNER LENNAR HOMES PLUMBING S3 PLUMBING AND MECHANICAL 100.00 100.00 APPLICATION TOTALS 228,906 355 WEST POINT CIRCLE 18-36-379-012 65358 LENNAR HOMES

PERMITS 05/01/25 - 05/31/25

FEES

EST VALUE

Report generated: 06/04/2025 11:50 User: hlee Program ID: pipiarpt

TYPE

STATUS

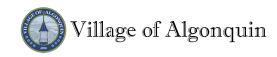
EST COST ISSUED EXPIRES

PERMIT NUMBER

PERMITS YEAR TO DATE

**EST VALUE** 

**FEES** 



PERMITS ISSUED ANALYSIS

OT20224451 TEMP CO ISSUED 228.906 05/02/25 07/31/25 0 100.00 100.00

MAY 2025

DEPARTMENT: COMMUNITY DEVELOPMEN PROJECT : NEW RESIDENTIAL BUILDING **DETAIL** 

APPLICATION REF EST COST LOCATION PARCEL CODE **OWNER** 

DESC OF WORK:

LENNAR WESTVIEW CROSSING: NEW HOME ELEV F- 3396 SQ FT HOME

LOT: 25 - PLAN:SANTA ROSA / WATER METER 1"

PARTIES INVOLVED: DEVELOPER LENNAR

ELECTRCIAN INDEPENDENT ELECTRIC CONTRACTORS

GEN CONTRA DELTA CARPENTRY CONTRACTORS

GEN CONTRA ADVANTAGE CONTRACTOR SOLUTINS

GEN CONTRA OBSIDIAN ASPLHAT PROPOWNER LENNAR HOMES

PLUMBING S3 PLUMBING AND MECHANICAL

TIM COTE INC ROOFING

100.00 APPLICATION TOTALS 100.00

65407 252,600 363 WEST POINT CIRCLE 18-36-379-016

LENNAR HOMES

PERMITS 05/01/25 - 05/31/25 PERMITS YEAR TO DATE EST COST ISSUED EXPIRES 252,600 05/09/25 05/09/26 PERMIT NUMBER STATUS EST VALUE FEES **EST VALUE FEES** WM20224559 584.00 584.00 WTR METER ISSUED 0 0 100.00 OT20224560 TEMP CO 252,600 05/09/25 08/07/25 100.00 **ISSUED** 0 0 DESC OF WORK:

LENNAR WESTVIEW CROSSING: NEW HOME ELEV- G -5154 SO FT HOME

LOT: 29 - PLAN: SEOUOIA / WATER METER 1"

PARTIES INVOLVED:

DEVELOPER LENNAR

ELECTRCIAN INDEPENDENT ELECTRIC CONTRACTORS

GEN CONTRA DELTA CARPENTRY CONTRACTORS

GEN CONTRA ADVANTAGE CONTRACTOR SOLUTINS

GEN CONTRA OBSIDIAN ASPLHAT

PROPOWNER LENNAR HOMES

PLUMBING S3 PLUMBING AND MECHANICAL

APPLICATION TOTALS 684.00 684.00

65409 227,468 365 WEST POINT CIRCLE 18-36-379-017 LENNAR HOMES

PERMITS 05/01/25 - 05/31/25 PERMITS YEAR TO DATE PERMIT NUMBER STATUS EST COST ISSUED EXPIRES EST VALUE EST VALUE TYPE FEES FEES 227,468 05/09/25 08/07/25 от20224561 100.00 100.00 TEMP CO ISSUED

DESC OF WORK:

ELEV F - SQ FT HOME LENNAR WESTVIEW CROSSING: NEW 4964

LOT: 30 - PLAN: ADAMS - WATER METER 1"

PARTIES INVOLVED:

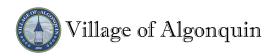
DEVELOPER LENNAR

ELECTRCIAN INDEPENDENT ELECTRIC CONTRACTORS

GEN CONTRA DELTA CARPENTRY CONTRACTORS

GEN CONTRA ADVANTAGE CONTRACTOR SOLUTINS

GEN CONTRA OBSIDIAN ASPLHAT



#### PERMITS ISSUED ANALYSIS

PROPOWNER LENNAR HOMES

MAY 2025

DEPARTMENT: COMMUNITY DEVELOPMEN

PROJECT : NEW RESIDENTIAL BUILDING **DETAIL** 

APPLICATION REF	EST COST	LOCATION OWNER	PARCEL CODE	
PLUMBING S	3 PLUMBING AND	MECHANICAL		
APPLICATION TOTAL	LS		100.00 1	.00.00

202,401 367 WEST POINT CIRCLE 18-36-379-018 65411

LENNAR HOMES

					PERMITS 05/01/25	- 05/31/25	PERMITS YEAR	R TO DATE
PERMIT NUMBER	TYPE	STATUS	EST COST ISSUED	EXPIRES	EST VALUE	FEES	EST VALUE	FEES
wm20224642	WTR METER	ISSUED	202,401 05/09/25		0	584.00	0	584.00
от20224643	TEMP CO	ISSUED	202,401 05/09/25	08/07/25	0	100.00	0	100.00
DESC OF WORK:								
LENNAR WESTVIEW	CROSSING: NE	W HOME EL	EV- G -4135 SQ FT	HOME				
	/		a II					

LOT: 31 - PLAN: BRYCE / WATER METER 1'PARTIES INVOLVED:

DEVELOPER LENNAR

ELECTRCIAN INDEPENDENT ELECTRIC CONTRACTORS GEN CONTRA DELTA CARPENTRY CONTRACTORS

GEN CONTRA ADVANTAGE CONTRACTOR SOLUTINS

GEN CONTRA OBSIDIAN ASPLHAT

PROPOWNER LENNAR HOMES

PLUMBING S3 PLUMBING AND MECHANICAL

684.00 684.00 APPLICATION TOTALS

65412 233.318 369 WEST POINT CIRCLE 18-36-379-019 LENNAR HOMES

				PERMITS 05/0	1/25 - 05/31/25	PERMITS YE	AR TO DATE
PERMIT NUMBER	TYPE	STATUS	EST COST ISSUED EXPIRE	EST VALUE	FEES	EST VALUE	FEES
от20224757	TEMP CO	ISSUED	233,318 05/22/25 08/20/	25 0	100.00	0	100.00
DESC OF WORK:							

LENNAR WESTVIEW CROSSING: NEW HOME ELEV F- 3396 SQ FT HOME

LOT: 32 - PLAN:SANTA ROSA / WATER METER 1"

PARTIES INVOLVED:

DEVELOPER LENNAR

ELECTRCIAN INDEPENDENT ELECTRIC CONTRACTORS

GEN CONTRA DELTA CARPENTRY CONTRACTORS

GEN CONTRA ADVANTAGE CONTRACTOR SOLUTINS GEN CONTRA OBSIDIAN ASPLHAT

PROPOWNER LENNAR HOMES

PLUMBING S3 PLUMBING AND MECHANICAL

ROOFING TIM COTE INC

100.00 100.00 APPLICATION TOTALS

65467 168,693 2900 HARNISH DRIVE 19-31-381-003 FORESTAR (USA) REAL ESTATE GROUP INC

PERMITS 05/01/25 - 05/31/25 PERMITS YEAR TO DATE PERMIT NUMBER TYPE STATUS EST COST ISSUED EXPIRES EST VALUE FEES EST VALUE **FEES** 



PERMITS ISSUED ANALYSIS

OT20224444 TEMP CO ISSUED 168.693 05/01/25 07/30/25 0 75.00 0 75.00

MAY 2025

DEPARTMENT: COMMUNITY DEVELOPMEN PROJECT : NEW RESIDENTIAL BUILDING **DETAIL** 

APPLICATION REF EST COST LOCATION PARCEL CODE OWNER DESC OF WORK: HORTON GRAND RESERVE: NEW1820 SQ FT NEW HOME PLAN: F302 LOT #128 / WATER METER 1" PARTIES INVOLVED: ARCHITECT PREMIER ARCHITECTURE ELECTRCIAN FORCE ELEC-TECH LLC GEN CONTRA D R HORTON INC GEN CONTRA ADVANTAGE CONTRACTOR SOLUTINS GEN CONTRA UPLAND CONCRETE GEN CONTRA CCA MIDWEST INC CUSTOM LAND SERICES OTHER VERUNA LLC OTHER PROPOWNER FORESTAR (USA) REAL ESTATE GROUP INC PLUMBING ACTION PLUMBING CO INC HD PLUMBING AND HEATING INC PLUMBING ROOFING LAZZARELLI INC

75.00 APPLICATION TOTALS 75.00

65534 227,468 371 WEST POINT CIRCLE 18-36-379-020 LENNAR HOMES

PERMITS 05/01/25 - 05/31/25 PERMITS YEAR TO DATE PERMIT NUMBER TYPE STATUS EST COST ISSUED EXPIRES EST VALUE FEES EST VALUE **FEES** от20224763 TEMP CO ISSUED 227.468 05/22/25 08/20/25 100.00 100.00

DESC OF WORK: LENNAR WESTVIEW CROSSING: NEW 4964 ELEV F - SQ FT HOME

LOT: 33 - PLAN: ADAMS WATER METER 1"

PARTIES INVOLVED: DEVELOPER LENNAR

ELECTRCIAN INDEPENDENT ELECTRIC CONTRACTORS

GEN CONTRA DELTA CARPENTRY CONTRACTORS GEN CONTRA ADVANTAGE CONTRACTOR SOLUTINS

GEN CONTRA OBSIDIAN ASPLHAT

PROPOWNER LENNAR HOMES

PLUMBING S3 PLUMBING AND MECHANICAL

APPLICATION TOTALS 100.00 100.00

65687 172,136 2740 HARNISH DRIVE 19-31-326-023

FORESTAR (USA) REAL ESTATE GROUP INC

PERMITS 05/01/25 - 05/31/25 PERMITS YEAR TO DATE PERMIT NUMBER STATUS EST COST ISSUED EXPIRES TYPE EST VALUE FEES **EST VALUE** FEES от20224752 172,136 05/20/25 08/18/25 75.00 75.00 TEMP CO **ISSUED** 

DESC OF WORK:

HORTON GRAND RESERVE: NEW 1863 SQ FT NEW HOME

PLAN: F402 LOT #3 / WATER METER 1"

PARTIES INVOLVED:

ARCHITECT PREMIER ARCHITECTURE ELECTRCIAN FORCE ELEC-TECH LLC

# Village of Algonquin

#### PERMITS ISSUED ANALYSIS

**GEN CONTRA D R HORTON INC** 

MAY 2025

DEPARTMENT: COMMUNITY DEVELOPMEN

PROJECT : NEW RESIDENTIAL BUILDING **DETAIL** 

APPLICATION REF EST COST LOCATION PARCEL CODE **OWNER** 

GEN CONTRA ADVANTAGE CONTRACTOR SOLUTINS

GEN CONTRA UPLAND CONCRETE GEN CONTRA CCA MIDWEST INC CUSTOM LAND SERICES OTHER

OTHER VERUNA LLC OTHER TEMKO SIDING

PROPOWNER FORESTAR (USA) REAL ESTATE GROUP INC

PLUMBING ACTION PLUMBING CO INC

ROOFING LAZZARELLI INC

APPLICATION TOTALS 75.00 75.00

65693 275.000 4140 WANDERLUST DRIVE 18-25-451-033

PULTE HOME LLC TAX DEPT

PERMITS 05/01/25 - 05/31/25 PERMITS YEAR TO DATE PERMIT NUMBER **TYPE** EST COST ISSUED EXPIRES EST VALUE FEES **STATUS** EST VALUE **FEES** 275,000 05/02/25 05/02/26 584.00 584.00 WM20224445 WTR METER ISSUED n OT20224540 TEMP CO **ISSUED** 275,000 05/06/25 08/04/25 0 75.00 0 75.00

DESC OF WORK:

PULTE TRAILS OF WOODS CREEK: NEW 2391 SQ FT NEW HOME

PLAN: LOT #161 NEWBERRY / WATER METER 1"

PARTIES INVOLVED:

ELECTRCIAN SUPERIOR ELECTRICAL TECHNOLOGIES GEN CONTRA ADVANTAGE CONTRACTOR SOLUTINS

GEN CONTRA EVANS & SONS

OTHER CCA MIDWEST INC

PROPOWNER PULTE HOME LLC TAX DEPT PLUMBING HD PLUMBING AND HEATING INC

PLUMBING SYSTEMS & REPAIR INC PLUMBING ROOFING RABY ROOFING INC

APPLICATION TOTALS 659.00 659.00

65840 275.000 4180 WANDERLUST DRIVE 18-25-451-029

PULTE HOME LLC TAX DEPT

PERMITS 05/01/25 - 05/31/25 PERMITS YEAR TO DATE PERMIT NUMBER **STATUS** EST COST ISSUED EXPIRES EST VALUE **FEES** EST VALUE **FEES** WTR METER ISSUED 584.00 WM20224803 275,000 05/29/25 05/29/26 584.00

DESC OF WORK:

PULTE TRAILS OF WOODS CREEK: NEW 2391 SQ FT NEW HOME

PLAN: LOT #157 NEWBERRY / WATER METER 1'

PARTIES INVOLVED:

ELECTRCIAN SUPERIOR ELECTRICAL TECHNOLOGIES GEN CONTRA ADVANTAGE CONTRACTOR SOLUTINS

GEN CONTRA EVANS & SONS

CCA MIDWEST INC OTHER

PROPOWNER PULTE HOME LLC TAX DEPT

PLUMBING HD PLUMBING AND HEATING INC PLUMBING PLUMBING SYSTEMS & REPAIR INC

# Village of Algonquin

#### PERMITS ISSUED ANALYSIS

ROOFING RABY ROOFING INC

MAY 2025

DEPARTMENT: COMMUNITY DEVELOPMEN

PROJECT : NEW RESIDENTIAL BUILDING DETAIL

APPLICATION REF	EST COST	LOCATION OWNER	PARCEL CODE		
APPLICATION TOTALS				584.00	584.00
66408	172,136	2611 HARNISH DRIVE	19-31-328-042		

FORESTAR (USA) REAL ESTATE GROUP INC

			PERMITS 05/01/	25 - 05/31/25	PERMITS YEA	R TO DATE
PERMIT NUMBER	TYPE STATUS	EST COST ISSUED EXPIRES	EST VALUE	FEES	EST VALUE	FEES
в20224782	NEWRESBLDG ISSUED	172,136 05/27/25 05/27/26	172,136	9,987.00	172,136	9,987.00
WM20224783	WTR METER ISSUED	172,136 05/27/25 05/27/26	0	584.00	0	584.00
DESC OF WORK:						

HORTON GRAND RESERVE: NEW 1863 SQ FT NEW HOME

PLAN: F402 LOT #19 / WATER METER 1"

PARTIES INVOLVED:

ARCHITECT PREMIER ARCHITECTURE ELECTRCIAN FORCE ELEC-TECH LLC

GEN CONTRA D R HORTON INC

GEN CONTRA ADVANTAGE CONTRACTOR SOLUTINS

GEN CONTRA UPLAND CONCRETE
GEN CONTRA CCA MIDWEST INC
OTHER CUSTOM LAND SERICES

OTHER VERUNA LLC
OTHER TEMKO SIDING

PROPOWNER FORESTAR (USA) REAL ESTATE GROUP INC

PLUMBING ACTION PLUMBING CO INC

ROOFING LAZZARELLI INC

APPLICATION TOTALS 10,571.00 10,571.00

66415 182,075 1269 GLENMONT STREET 03-05-300-010FK
LENNAR

						PERMITS 05/01/2	25 - 05/31/25	PERMITS YEA	R TO DATE
PERMIT NUMBER	TYPE	STATUS	EST COST	ISSUED	EXPIRES	EST VALUE	FEES	EST VALUE	FEES
в20224665	NEWRESBLDG	ISSUED	182,075	05/14/25	05/14/26	182,075	25,524.63	182,075	25,524.63
WM20224666	WTR METER	ISSUED	182,075	05/14/25	05/14/26	0	634.00	0	634.00
DESC OF WORK:									
LENNAR ALGONQUIN	MEADOS								
LOT: 110-1 PLA	N: MARIANNE	2E - WATE	R METER 1	INCH					
PARTIES INVOLVED:									

DEVELOPER LENNAR
ELECTRCIAN SUPERIOR ELECTRICAL TECHNOLOGIES

FIRE PROTE NOVA FIRE PROTECTION INC

GEN CONTRA LENNAR

GEN CONTRA DELTA CARPENTRY CONTRACTORS

GEN CONTRA TEMPCO HEATING & AIR CONDITIONING CO

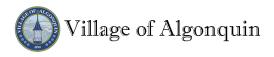
PROPOWNER LENNAR

PLUMBING ACTION PLUMBING CO INC

ROOFING TIM COTE INC

APPLICATION TOTALS 26,158.63 26,158.63

Report generated: 06/04/2025 11:50 User: hlee Program ID: pipiarpt



#### PERMITS ISSUED ANALYSIS

66416 174,662 1267 GLENMONT STREET

LENNAR

PERMITS 05/01/25 - 05/31/25 PERMITS YEAR TO DATE
PERMIT NUMBER TYPE STATUS EST COST ISSUED EXPIRES EST VALUE FEES
MAY 2025

03-05-300-010FJ

DEPARTMENT: COMMUNITY DEVELOPMEN

PROJECT : NEW RESIDENTIAL BUILDING DETAIL

APPLICATION REF EST COST LOCATION PARCEL CODE OWNER B20224663 25,585.35 25,585.35 NEWRESBLDG ISSUED 174,662 05/14/25 05/14/26 174,662 174,662 WM20224664 WTR METER ISSUED 174,662 05/14/25 05/14/26 634.00 634.00 DESC OF WORK: LENNAR ALGONQUIN MEADOS LOT: 110- 2 PLAN: CHARLOTTEE1 - MODEL HOME WATER METER 1 IN PARTIES INVOLVED: DEVELOPER LENNAR

ELECTRCIAN SUPERIOR ELECTRICAL TECHNOLOGIES

FIRE PROTE NOVA FIRE PROTECTION INC

GEN CONTRA DELTA CARPENTRY CONTRACTORS

GEN CONTRA TEMPCO HEATING & AIR CONDITIONING CO

PROPOWNER LENNAR

PLUMBING ACTION PLUMBING CO INC

ROOFING TIM COTE INC

APPLICATION TOTALS 26.219.35 26.219.35

66417 178,573 1265 GLENMONT STREET 03-05-300-010FI

PERMITS 05/01/25 - 05/31/25 PERMITS YEAR TO DATE EST COST ISSUED EXPIRES PERMIT NUMBER STATUS **FST VALUE FEES** FST VALUE **FEES** 178,573 05/14/25 05/14/26 B20224661 NEWRESBLDG ISSUED 178,573 25,605.35 178,573 25,605.35 WM20224662 WTR METER ISSUED 178,573 05/14/25 05/14/26 0 634.00 634.00 DESC OF WORK:

LENNAR ALGONQUIN MEADOS

LOT: 110-3 PLAN: CHARLOTTE 3E - WATER METER 1 INCH

PARTIES INVOLVED:

DEVELOPER LENNAR

ELECTRCIAN SUPERIOR ELECTRICAL TECHNOLOGIES

FIRE PROTE NOVA FIRE PROTECTION INC

GEN CONTRA LENNAR

GEN CONTRA DELTA CARPENTRY CONTRACTORS

GEN CONTRA TEMPCO HEATING & AIR CONDITIONING CO

PROPOWNER LENNAR

PLUMBING ACTION PLUMBING CO INC

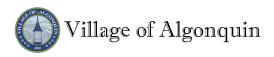
ROOFING TIM COTE INC

APPLICATION TOTALS 26,239.35 26,239.35

66418 172,849 1263 GLENMONT STREET 03-05-300-010FH

LENNAR

PERMITS 05/01/25 - 05/31/25 PERMITS YEAR TO DATE
PERMIT NUMBER TYPE STATUS EST COST ISSUED EXPIRES EST VALUE FEES EST VALUE FEES



PERMITS ISSUED ANALYSIS

B20224659 NEWRESBLDG ISSUED 172,849 05/14/25 05/14/26 172,849 25,544.63 172,849 25,544.63

MAY 2025

DEPARTMENT: COMMUNITY DEVELOPMEN

PROJECT : NEW RESIDENTIAL BUILDING DETAIL

APPLICATION REF EST COST LOCATION PARCEL CODE

OWNER

WM20224660 WTR METER ISSUED 172,849 05/14/25 05/14/26 0 634.00 0 634.00

DESC OF WORK:

LENNAR ALGONQUIN MEADOS

LOT: 110-4 PLAN: MARIANNE 1E - WATER METER 1IN

PARTIES INVOLVED:

DEVELOPER LENNAR

ELECTRCIAN SUPERIOR ELECTRICAL TECHNOLOGIES

FIRE PROTE NOVA FIRE PROTECTION INC

GEN CONTRA LENNAR

GEN CONTRA DELTA CARPENTRY CONTRACTORS

GEN CONTRA TEMPCO HEATING & AIR CONDITIONING CO

PROPOWNER LENNAR

PLUMBING ACTION PLUMBING CO INC

ROOFING TIM COTE INC

APPLICATION TOTALS 26,178.63 26,178.63

66437 186,760 1261 GLENMONT STREET 03-05-300-010CQ

PERMITS 05/01/25 - 05/31/25 PERMITS YEAR TO DATE PERMIT NUMBER STATUS EST COST ISSUED EXPIRES EST VALUE FEES EST VALUE **FEES** 25,605.35 B20224657 NEWRESBLDG ISSUED 186,760 05/14/25 05/14/26 186,760 186,760 25,605.35 WM20224658 WTR METER ISSUED 186.760 05/14/25 05/14/26 0 634.00 634.00

DESC OF WORK:

LENNAR ALGONQUIN MEADOS

LOT: 110-5 PLAN: CHARLOTTE 2E - WATER METER 1INCH

LENNAR

LENNAR

PARTIES INVOLVED:

DEVELOPER LENNAR

ELECTRCIAN SUPERIOR ELECTRICAL TECHNOLOGIES

FIRE PROTE NOVA FIRE PROTECTION INC

GEN CONTRA LENNAR

GEN CONTRA DELTA CARPENTRY CONTRACTORS

GEN CONTRA TEMPCO HEATING & AIR CONDITIONING CO

PROPOWNER LENNAR

PLUMBING ACTION PLUMBING CO INC

ROOFING TIM COTE INC

APPLICATION TOTALS 26,239.35 26,239.35

66438 209,572 2262 STONEGATE ROAD 03-05-377-01001

PERMITS 05/01/25 - 05/31/25 PERMITS YEAR TO DATE PERMIT NUMBER EST COST ISSUED EXPIRES EST VALUE FEES EST VALUE **TYPE** STATUS **FEES** в20224524 209,572 05/07/25 05/07/26 NEWRESBLDG ISSUED 209,572 28,795.72 209,572 28,795.72 WM20224525 WTR METER ISSUED 209,572 05/07/25 05/07/26 0 634.00 634.00

DESC OF WORK:

LENNAR ALGONQUIN MEADOWS

LOT: 133- 1 PLAN: CHELSEA 7F - WATER METER 1INCH

PARTIES INVOLVED:

# Village of Algonquin

#### PERMITS ISSUED ANALYSIS

**DEVELOPER LENNAR** 

MAY 2025

DEPARTMENT: COMMUNITY DEVELOPMEN

PROJECT : NEW RESIDENTIAL BUILDING DETAIL

APPLICATION REF EST COST LOCATION PARCEL CODE

OWNER

ELECTRCIAN SUPERIOR ELECTRICAL TECHNOLOGIES

FIRE PROTE NOVA FIRE PROTECTION INC

GEN CONTRA LENNAR

GEN CONTRA DELTA CARPENTRY CONTRACTORS

GEN CONTRA TEMPCO HEATING & AIR CONDITIONING CO

PROPOWNER LENNAR

PLUMBING ACTION PLUMBING CO INC

ROOFING TIM COTE INC

APPLICATION TOTALS 29,429.72 29,429.72

66439 177,308 2260 STONEGATE ROAD 03-05-377-01002

LENNAR

PERMITS 05/01/25 - 05/31/25 PERMITS YEAR TO DATE PERMIT NUMBER **TYPE STATUS** EST COST ISSUED EXPIRES EST VALUE **FEES** EST VALUE **FEES** 177,308 05/07/25 05/07/26 177,308 177,308 B20224522 NEWRESBLDG ISSUED 28,438.78 28,438.78 WM20224523 177,308 05/07/25 05/07/26 WTR METER ISSUED 0 634.00 0 634.00

DESC OF WORK:

LENNAR ALGONQUIN MEADOWS

LOT: 133-2 PLAN: AMHERST 1F - WATER METER 1INCH

PARTIES INVOLVED:

DEVELOPER LENNAR

ELECTRCIAN SUPERIOR ELECTRICAL TECHNOLOGIES

FIRE PROTE NOVA FIRE PROTECTION INC

GEN CONTRA LENNAR

GEN CONTRA DELTA CARPENTRY CONTRACTORS

GEN CONTRA TEMPCO HEATING & AIR CONDITIONING CO

PROPOWNER LENNAR

PLUMBING ACTION PLUMBING CO INC

ROOFING TIM COTE INC

APPLICATION TOTALS 29,072.78 29,072.78

66441 177,308 2258 STONEGATE ROAD 03-05-300-010HL

LENNAR

PERMITS 05/01/25 - 05/31/25 PERMITS YEAR TO DATE PERMIT NUMBER STATUS EST COST ISSUED EXPIRES EST VALUE **FEES** EST VALUE **FEES** NEWRESBLDG ISSUED 177,308 05/07/25 05/07/26 28,438.78 28,438.78 B20224520 177,308 177,308 WM20224521 WTR METER ISSUED 177,308 05/07/25 05/07/26 0 634.00 0 634.00

DESC OF WORK: LENNAR ALGONQUIN MEADOWS

LOT: 133-3 PLAN: AMHERST 1F - WATER METER 1 INCH

PARTIES INVOLVED:

DEVELOPER LENNAR

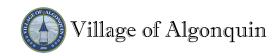
ELECTRCIAN SUPERIOR ELECTRICAL TECHNOLOGIES

FIRE PROTE NOVA FIRE PROTECTION INC

GEN CONTRA LENNAR

GEN CONTRA DELTA CARPENTRY CONTRACTORS

GEN CONTRA TEMPCO HEATING & AIR CONDITIONING CO



#### PERMITS ISSUED ANALYSIS

PROPOWNER LENNAR

MAY 2025

DEPARTMENT: COMMUNITY DEVELOPMEN

PROJECT : NEW RESIDENTIAL BUILDING **DETAIL** 

APPLICATION REF EST COST LOCATION PARCEL CODE

**OWNER** 

ACTION PLUMBING CO INC PLUMBING ROOFING TIM COTE INC

APPLICATION TOTALS 29.072.78 29.072.78

66442 209,572 2256 STONEGATE ROAD 03-05-300-010GN

LENNAR

PERMITS 05/01/25 - 05/31/25 PERMITS YEAR TO DATE PERMIT NUMBER TYPE **STATUS** EST COST ISSUED EXPIRES EST VALUE FEES EST VALUE **FEES** 209,572 05/07/25 05/07/26 NEWRESBLDG ISSUED 209,572 B20224518 28,795.72 209,572 28,795.72 WM20224519 WTR METER ISSUED 209,572 05/07/25 05/07/26 0 634.00 0 634.00

DESC OF WORK:

LENNAR ALGONQUIN MEADOWS

LOT: 133- 4 PLAN: CHELSEA 7F - WATER METER 1INCH

PARTIES INVOLVED:

DEVELOPER LENNAR

ELECTRCIAN SUPERIOR ELECTRICAL TECHNOLOGIES

FIRE PROTE NOVA FIRE PROTECTION INC

GEN CONTRA LENNAR

GEN CONTRA DELTA CARPENTRY CONTRACTORS

GEN CONTRA TEMPCO HEATING & AIR CONDITIONING CO

PROPOWNER LENNAR

PLUMBING ACTION PLUMBING CO INC

ROOFING TIM COTE INC

APPLICATION TOTALS 29,429,72 29.429.72

66443 228.215 1071 WATERFORD STREET 03-05-381-011 LENNAR

PERMITS 05/01/25 - 05/31/25 PERMITS YEAR TO DATE PERMIT NUMBER EST COST ISSUED EXPIRES EST VALUE FEES EST VALUE STATUS **FEES** 228,215 05/07/25 05/07/26 28,896.80 B20224512 NEWRESBLDG ISSUED 228,215 228,215 28,896.80 WM20224513 WTR METER ISSUED 228,215 05/07/25 05/07/26 0 634.00 634.00

DESC OF WORK:

TEMPLATE - LENNAR ALGONQUIN MEADOWS

LOT: 8 - PLAN: ADAMS W/FULL BASEMENT

PARTIES INVOLVED:

DEVELOPER LENNAR

ELECTRCIAN AEROTEC ELECTRIC

GEN CONTRA LENNAR

GEN CONTRA DELTA CARPENTRY CONTRACTORS

GEN CONTRA TEMPCO HEATING & AIR CONDITIONING CO

PROPOWNER LENNAR

PLUMBING S3 PLUMBING AND MECHANICAL

ROOFING TTM COTE TNC

APPLICATION TOTALS 29,530.80 29,530.80

66501 245,829 1120 WATERFORD STREET 03-05-379-014

Report generated: 06/04/2025 11:50 hlee Program ID: pipiarpt

# Village of Algonquin

## **PERMITS ISSUED ANALYSIS**

LENNAR

PERMIT NUMBER	TYPE	STATUS	EST COST	ISSUED EXPIRE MAY 2025	S	PERMITS 05/01/ EST VALUE	25 - 05/31/25 FEES	PERMITS YEA EST VALUE	AR TO DATE FEES
DEPARTMENT: COMMUNIT PROJECT : NEW RESI				MAT 2023	,				DETAIL
APPLICATION REF	EST COST	LOCATION OWNER				PARCEL CODE			
B20224516 WM20224517 DESC OF WORK: TEMPLATE - LENNA LOT: 42 - PLA		G ISSUED ISSUED MEADOWS	245,829	05/07/25 05/07/ 05/07/25 05/07/	726 726	245,829 0	31,743.73 634.00	245,829 0	31,743.73 634.00
PARTIES INVOLVED: DEVELOPER LENNA ELECTRCIAN AEROT GEN CONTRA LENNA GEN CONTRA DELTA	EC ELECTRIC R		5						
GEN CONTRA TEMPO PROPOWNER LENNA PLUMBING S3 PL	O HEATING &	AIR CONDI							
APPLICATION TOTALS							32,377.73		32,377.73
66519	226,006	393 WEST	POINT CIRCL	.E		18-36-380-0	22		
		LLINIAR HO	·ILJ		_	NEDWITE OF (01 /	25 05 /21 /25	DEDMITE VE	* D TO DATE
PERMIT NUMBER	TYPE	STATUS	EST COST		S	EST VALUE	25 - 05/31/25 FEES	PERMITS YEA EST VALUE	FEES
B20224506 WM20224507	NEWRESBLD WTR METER			05/07/25 05/07/ 05/07/25 05/07/		226,006 0	34,284.64 584.00	226,006 0	34,284.64 584.00
DESC OF WORK: LENNAR WESTVIEW LOT: 59 - PLAN				6 SQ FT HOME					
PARTIES INVOLVED:	,	AILK MLILK	_						
DEVELOPER LENNA ELECTRCIAN INDEP	ENDENT ELEC								
GEN CONTRA DELTA GEN CONTRA ADVAN									
GEN CONTRA OBSID	IAN ASPLHAT								
	UMBING AND	MECHANICAL							
APPLICATION TOTALS							34,868.64		34,868.64
66526	198,545	1041 WATE	RFORD STREE	T		03-05-381-0	08		
						FEMILE OF /01 /	25 - 05/31/25	PERMITS YEA	AR TO DATE
PERMIT NUMBER	TYPE	STATUS	EST_COST		S	EST VALUE	FEES	EST VALUE	FEES
B20224508 WM20224509	NEWRESBLD WTR METER			05/07/25 05/07/ 05/07/25 05/07/		198,545 0	31,317.03 634.00	198,545 0	31,317.03 634.00
DESC OF WORK: LENNAR ALGONQUIN	MEADOS								
LOT: 5 - PLAN		W/FULL BAS	EMENT - MOD	EL HOME					

# Village of Algonquin

#### PERMITS ISSUED ANALYSIS

PARTIES INVOLVED:

MAY 2025

DEPARTMENT: COMMUNITY DEVELOPMEN
PROJECT : NEW RESTDENTIAL BUILDING

PROJECT : NEW RESIDENTIAL BUILDING DETAIL

APPLICATION REF EST COST LOCATION PARCEL CODE

OWNER

DEVELOPER LENNAR

ELECTRCIAN AEROTEC ELECTRIC

GEN CONTRA LENNAR

GEN CONTRA DELTA CARPENTRY CONTRACTORS

GEN CONTRA TEMPCO HEATING & AIR CONDITIONING CO

PROPOWNER LENNAR

PLUMBING S3 PLUMBING AND MECHANICAL

ROOFING TIM COTE INC

APPLICATION TOTALS 31,951.03 31,951.03

66528 252,600 1100 WATERFORD STREET 03-05-379-007

LENNAR

PERMITS 05/01/25 - 05/31/25 PERMITS YEAR TO DATE PERMIT NUMBER **TYPE STATUS** EST COST ISSUED EXPIRES EST VALUE **FEES EST VALUE FEES** 252,600 05/07/25 05/07/26 32,266.17 32,266.17 B20224514 NEWRESBLDG ISSUED 252,600 252,600 252,600 05/07/25 05/07/26 WM20224515 WTR METER ISSUED 0 634.00 0 634.00

DESC OF WORK:

TEMPLATE - LENNAR ALGONQUIN MEADOWS

LOT: 40 - PLAN: SEQUOIA W/FULL BASEMENT

PARTIES INVOLVED:

DEVELOPER LENNAR

ELECTRCIAN AEROTEC ELECTRIC

GEN CONTRA LENNAR

GEN CONTRA DELTA CARPENTRY CONTRACTORS

GEN CONTRA TEMPCO HEATING & AIR CONDITIONING CO

PROPOWNER LENNAR

PLUMBING S3 PLUMBING AND MECHANICAL

ROOFING TIM COTE INC

APPLICATION TOTALS 32,900.17 32,900.17

66532 255,434 1051 WATERFORD STREET 03-05-381-009
LENNAR

PERMITS 05/01/25 - 05/31/25 PERMITS YEAR TO DATE PERMIT NUMBER STATUS EST COST ISSUED EXPIRES EST VALUE **FEES** EST VALUE **FEES** B20224510 NEWRESBLDG ISSUED 255,434 05/07/25 05/07/26 255,434 32.266.17 255,434 32.266.17 WM20224511 255,434 05/07/25 05/07/26 0 634.00 0 WTR METER ISSUED 634.00

DESC OF WORK:

TEMPLATE - LENNAR ALGONQUIN MEADOWS

LOT: 6 - PLAN: SEQUOIA W/FULL BASEMENT

PARTIES INVOLVED:

DEVELOPER LENNAR

ELECTRCIAN AEROTEC ELECTRIC

GEN CONTRA LENNAR

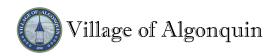
GEN CONTRA DELTA CARPENTRY CONTRACTORS

GEN CONTRA TEMPCO HEATING & AIR CONDITIONING CO

PROPOWNER LENNAR

PLUMBING S3 PLUMBING AND MECHANICAL

Report generated: 06/04/2025 11:50 User: hlee Program ID: pipiarpt



#### **PERMITS ISSUED ANALYSIS**

ROOFING TIM COTE INC

MAY 2025

DEPARTMENT: COMMUNITY DEVELOPMEN PROJECT : NEW RESIDENTIAL BUILDING

DETAIL

PROJECT : NEW RES	SIDENTIAL BUILDING					DETAIL
APPLICATION REF	EST COST LOCATION OWNER		PARCEL CODE			
APPLICATION TOTALS				32,900.17		32,900.17
66536	202,401 1061 WATE LENNAR	RFORD STREET	03-05-381-0	,		
			PERMITS 05/01/			EAR TO DATE
LOT: 7 - PL/ PARTIES INVOLVED DEVELOPER LENI ELECTRCIAN AER GEN CONTRA LENI GEN CONTRA DEL' GEN CONTRA TEMI PROPOWNER LENI PLUMBING S3	NAR OTEC ELECTRIC NAR TA CARPENTRY CONTRACTOR PCO HEATING & AIR CONDI	RS ETIONING CO	EST VALUE 202,401 0	FEES 32,764.11 634.00	EST VALUE 202,401 0	FEES 32,764.11 634.00
APPLICATION TOTALS				33,398.11		33,398.11
66605		ERGREEN TERRACE	18-36-251-0	)19		
	TERRACE L	ARES LLC				
PERMIT NUMBER B20224650 DESC OF WORK: NEW SINGLE FAM:	TYPE STATUS NEWRESBLDG ISSUED  ILY RANCH RESIDENCE	EST COST ISSUED EXPIRES 425,000 05/14/25 05/14/26	PERMITS 05/01/ EST VALUE 425,000	/25 - 05/31/25 FEES 20,536.00	PERMITS YE EST VALUE 425,000	EAR TO DATE FEES 20,536.00
GEN CONTRA H R OTHER MH ( OTHER WES' PROPOWNER TERI PLUMBING GAR'	TY ELECTRIC INC BRALEY CARPENTRY INC T SUBURBAN CONCRETE					
APPLICATION TOTALS				20,536.00		20,536.00
66609	172,136 2631 HARN FORESTAR	IISH DRIVE (USA) REAL ESTATE GROUP INC	19-31-328-0	)40		
			PERMITS 05/01/	<sup>7</sup> 25 - 05/31/25	PERMITS YE	EAR TO DATE
PERMIT NUMBER B20224784	TYPE STATUS NEWRESBLDG ISSUED	EST COST ISSUED EXPIRES 172,136 05/27/25 05/27/26	EST VALUE 172,136	FEES 9,987.00	EST VALUE 172,136	FEES 9,987.00

Report generated: 06/04/2025 11:50 hlee Program ID: pipiarpt

Page



PERMITS ISSUED ANALYSIS

WM20224785 WTR METER ISSUED 172.136 05/27/25 05/27/26 0 584.00 584.00

MAY 2025

DEPARTMENT: COMMUNITY DEVELOPMEN PROJECT : NEW RESIDENTIAL BUILDING **DETAIL** 

APPLICATION REF EST COST LOCATION PARCEL CODE OWNER

DESC OF WORK:

HORTON GRAND RESERVE: NEW 1863 SQ FT NEW HOME

PLAN: F402 LOT #17 / WATER METER 1'

PARTIES INVOLVED:

ARCHITECT PREMIER ARCHITECTURE ELECTRCIAN FORCE ELEC-TECH LLC

GEN CONTRA D R HORTON INC

GEN CONTRA ADVANTAGE CONTRACTOR SOLUTINS

GEN CONTRA UPLAND CONCRETE GEN CONTRA CCA MIDWEST INC CUSTOM LAND SERICES OTHER

OTHER VERUNA LLC OTHER TEMKO SIDING

PROPOWNER FORESTAR (USA) REAL ESTATE GROUP INC

ACTION PLUMBING CO INC PLUMBING

ROOFING LAZZARELLI INC

10,571.00 10,571.00 APPLICATION TOTALS

66614 202,401 406 WEST POINT CIRCLE 18-36-377-040

LENNAR HOMES

PERMITS 05/01/25 - 05/31/25 PERMITS YEAR TO DATE PERMIT NUMBER EST VALUE STATUS EST COST ISSUED EXPIRES **FEES** EST VALUE **FEES** B20224649 NEWRESBLDG ISSUED 202.401 05/14/25 05/14/26 202,401 36.366.22 202,401 36.366.22

DESC OF WORK:

LENNAR WESTVIEW CROSSING: NEW HOME ELEV- G -4135 SO FT HOME

LOT: 1 - PLAN: BRYCE / WATER METER 1"

PARTIES INVOLVED: DEVELOPER LENNAR

ELECTRCIAN INDEPENDENT ELECTRIC CONTRACTORS

GEN CONTRA DELTA CARPENTRY CONTRACTORS

GEN CONTRA ADVANTAGE CONTRACTOR SOLUTINS

GEN CONTRA OBSIDIAN ASPLHAT PROPOWNER LENNAR HOMES

PLUMBING S3 PLUMBING AND MECHANICAL

APPLICATION TOTALS 36,366.22 36,366.22

66636 258,566 1111 WATERFORD STREET 03-05-300-010ІВ

LENNAR

PERMITS 05/01/25 - 05/31/25 PERMITS YEAR TO DATE PERMIT NUMBER EST COST ISSUED EXPIRES FEES FEES TYPE STATUS EST VALUE EST VALUE B20224653 NEWRESBLDG ISSUED 258,566 05/14/25 05/14/26 258,566 28,896.80 258,566 28,896.80 WM20224654 258,566 05/14/25 05/14/26 WTR METER ISSUED 0 634.00 0 634.00 DESC OF WORK:

LENNAR ALGONQUIN MEADOWS

LOT: 11 - PLAN: ADAMS W/FULL BASEMENT

PARTIES INVOLVED: DEVELOPER LENNAR

hlee

Report generated: 06/04/2025 11:50 23 Page Program ID: pipiarpt

# Village of Algonquin

#### PERMITS ISSUED ANALYSIS

**ELECTRCIAN AEROTEC ELECTRIC** 

MAY 2025

DEPARTMENT: COMMUNITY DEVELOPMEN

PROJECT : NEW RESIDENTIAL BUILDING DETAIL

APPLICATION REF EST COST LOCATION PARCEL CODE

OWNER

GEN CONTRA LENNAR

GEN CONTRA DELTA CARPENTRY CONTRACTORS

GEN CONTRA TEMPCO HEATING & AIR CONDITIONING CO

PROPOWNER LENNAR

PLUMBING S3 PLUMBING AND MECHANICAL

ROOFING TIM COTE INC

APPLICATION TOTALS 29,530.80 29,530.80

66639 233,318 395 WEST POINT CIRCLE 18-36-380-023

LENNAR HOMES

PERMITS 05/01/25 - 05/31/25 PERMITS YEAR TO DATE PERMIT NUMBER TYPE STATUS EST COST ISSUED EXPIRES EST VALUE **FEES EST VALUE FEES** 233,318 05/14/25 05/14/26 NEWRESBLDG ISSUED 233,318 34,524.32 233,318 34,524.32 B20224644 WM20224645 WTR METER ISSUED 233.318 05/14/25 05/14/26 0 584.00 0 584.00

DESC OF WORK:

LENNAR WESTVIEW CROSSING: NEW HOME ELEV F- 3396 SQ FT HOME

LOT: 60 - PLAN:SANTA ROSA / WATER METER 1"

PARTIES INVOLVED:

DEVELOPER LENNAR

ELECTRCIAN INDEPENDENT ELECTRIC CONTRACTORS

GEN CONTRA DELTA CARPENTRY CONTRACTORS
GEN CONTRA ADVANTAGE CONTRACTOR SOLUTINS

GEN CONTRA OBSIDIAN ASPLHAT

PROPOWNER LENNAR HOMES

PLUMBING S3 PLUMBING AND MECHANICAL

ROOFING TIM COTE INC

APPLICATION TOTALS 35.108.32 35.108.32

66640 235,561 404 WEST POINT CIRCLE 18-36-377-041 LENNAR HOMES

PERMITS 05/01/25 - 05/31/25 PERMITS YEAR TO DATE PERMIT NUMBER STATUS EST COST ISSUED EXPIRES **FST VALUE FEES** FST VALUE **FEES** 235.561 05/14/25 05/14/26 B20224646 NEWRESBLDG ISSUED 235,561 34.524.32 235,561 34,524.32 WM20224647 235,561 05/14/25 05/14/26 584.00 584.00 WTR METER ISSUED n

LENNAR WESTVIEW CROSSING: NEW HOME ELEV F- 3396 SQ FT HOME

LOT: 2 - PLAN:SANTA ROSA / WATER METER 1"

PARTIES INVOLVED:

DESC OF WORK:

DEVELOPER LENNAR

ELECTRCIAN INDEPENDENT ELECTRIC CONTRACTORS

GEN CONTRA DELTA CARPENTRY CONTRACTORS

GEN CONTRA ADVANTAGE CONTRACTOR SOLUTINS

GEN CONTRA OBSIDIAN ASPLHAT

PROPOWNER LENNAR HOMES

PLUMBING S3 PLUMBING AND MECHANICAL

ROOFING TIM COTE INC



#### PERMITS ISSUED ANALYSIS

**APPLICATION TOTALS** 35.108.32 35.108.32 MAY 2025

DEPARTMENT: COMMUNITY DEVELOPMEN

PROJECT : NEW RESIDENTIAL BUILDING **DETAIL** 

APPLICATION REF	EST COST	LOCATION OWNER	PARCEL CODE
66647	283,731	110 NEWBURGH LANE	03-05-379-013
		LENNAR	

PERMITS 05/01/25 - 05/31/25 PERMITS YEAR TO DATE PERMIT NUMBER EST COST ISSUED EXPIRES **FEES TYPE STATUS** EST VALUE FEES **EST VALUE** B20224726 283,731 05/21/25 05/21/26 283,731 32,291.17 283,731 32,291.17 NEWRESBLDG ISSUED WTR METER ISSUED 283,731 05/21/25 05/21/26 WM20224727 0 634.00 0 634.00

LENNAR ALGONQUIN MEADOWS

LOT: 43 - PLAN: SEQUOIA W/FULL BASEMENT

PARTIES INVOLVED: DEVELOPER LENNAR

DESC OF WORK:

ELECTRCIAN AEROTEC ELECTRIC

GEN CONTRA LENNAR

GEN CONTRA DELTA CARPENTRY CONTRACTORS

GEN CONTRA TEMPCO HEATING & AIR CONDITIONING CO

PROPOWNER LENNAR

PLUMBING S3 PLUMBING AND MECHANICAL

ROOFING TIM COTE INC

32.925.17 32.925.17 APPLICATION TOTALS

66648 258,566 1131 WATERFORD STREET 03-05-300-010ID LENNAR

PERMITS 05/01/25 - 05/31/25 PERMITS YEAR TO DATE PERMIT NUMBER **EST VALUE** TYPE **STATUS** EST COST ISSUED EXPIRES **EST VALUE FEES FEES** 258,566 05/14/25 05/14/26 NEWRESBLDG ISSUED 258,566 28.896.80 258,566 28,896.80 B20224655 WM20224656 WTR METER ISSUED 258,566 05/14/25 05/14/26 0 634.00 0 634.00 DESC OF WORK:

TEMPLATE - LENNAR ALGONQUIN MEADOWS

LOT: 13 - PLAN: ADAMS W/FULL BASEMENT WATER METER 1INCH

PARTIES INVOLVED: DEVELOPER LENNAR

ELECTRCIAN AEROTEC ELECTRIC

GEN CONTRA LENNAR GEN CONTRA DELTA CARPENTRY CONTRACTORS

GEN CONTRA TEMPCO HEATING & AIR CONDITIONING CO

PROPOWNER LENNAR

PLUMBING S3 PLUMBING AND MECHANICAL

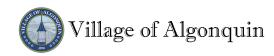
ROOFING TIM COTE INC

APPLICATION TOTALS 29.530.80 29.530.80

66657 182,075 1259 GLENMONT STREET 03-05-300-010FG

LENNAR

					PERMITS 05/01/	25 - 05/31/25	PERMITS YEA	AR TO DATE
PERMIT NUMBER	TYPE	STATUS	EST COST ISSUED		EST VALUE	FEES	EST VALUE	FEES
B20224736	NEWRESBI	DG_TSSUED	182.075 05/21/2	5 05/21/26	182.075	25.544.63	182.075	25.544.63



PERMITS ISSUED ANALYSIS

WM20224737 WTR METER ISSUED 182,075 05/21/25 05/21/26 0 634.00 0 634.00

MAY 2025

DEPARTMENT: COMMUNITY DEVELOPMEN
PROJECT : NEW RESIDENTIAL BUILDING
DETAIL

APPLICATION REF EST COST LOCATION PARCEL CODE
OWNER

DESC OF WORK:

LENNAR ALGONQUIN MEADOWS

LOT: 109 - 1 PLAN: MARIANNE 2E - WATER METER 1INCH

PARTIES INVOLVED: DEVELOPER LENNAR

ELECTRCIAN SUPERIOR ELECTRICAL TECHNOLOGIES

FIRE PROTE NOVA FIRE PROTECTION INC

GEN CONTRA LENNAR

GEN CONTRA DELTA CARPENTRY CONTRACTORS

GEN CONTRA TEMPCO HEATING & AIR CONDITIONING CO

PROPOWNER LENNAR

PLUMBING ACTION PLUMBING CO INC

ROOFING TIM COTE INC

APPLICATION TOTALS 26,178.63 26,178.63

66659 174,662 1257 GLENMONT STREET 03-05-376-003-02

LENNAR

PERMITS 05/01/25 - 05/31/25 PERMITS YEAR TO DATE PERMIT NUMBER TYPE STATUS EST COST ISSUED EXPIRES FST VALUE FEES EST VALUE **FEES** B20224734 NEWRESBLDG ISSUED 174,662 05/21/25 05/21/26 25,605,35 174,662 25,605.35 174,662 WM20224735 WTR METER ISSUED 174,662 05/21/25 05/21/26 634.00 634.00

DESC OF WORK:

LENNAR ALGONQUIN MEADOS

LOT: 109- 2 PLAN: MARIANNE 2E - WATER METER 1 INCH

PARTIES INVOLVED:

DEVELOPER LENNAR

ELECTRCIAN SUPERIOR ELECTRICAL TECHNOLOGIES

FIRE PROTE NOVA FIRE PROTECTION INC

GEN CONTRA LENNAR

GEN CONTRA DELTA CARPENTRY CONTRACTORS

GEN CONTRA TEMPCO HEATING & AIR CONDITIONING CO

PROPOWNER LENNAR

PLUMBING ACTION PLUMBING CO INC

ROOFING TIM COTE INC

APPLICATION TOTALS 26,239.35 26,239.35

66660 178,573 1255 GLENMONT STREET 03-05-376-003-03

LENNAR

PERMITS 05/01/25 - 05/31/25 PERMITS YEAR TO DATE PERMIT NUMBER EST COST ISSUED EXPIRES FEES FEES TYPE STATUS EST VALUE EST VALUE 178,573 05/21/25 05/21/26 B20224732 NEWRESBLDG ISSUED 178,573 25,605.35 178,573 25,605.35 WM20224733 178,573 05/21/25 05/21/26 WTR METER ISSUED 0 634.00 0 634.00 DESC OF WORK:


LENNAR ALGONQUIN MEADOWS

LOT: 109- 3 PLAN: CHARLOTTE 3E

PARTIES INVOLVED:

DEVELOPER LENNAR

Report generated: 06/04/2025 11:50 User: hlee Program ID: pipiarpt



#### PERMITS ISSUED ANALYSIS

**ELECTRCIAN SUPERIOR ELECTRICAL TECHNOLOGIES** 

MAY 2025

DEPARTMENT: COMMUNITY DEVELOPMEN

PROJECT : NEW RESIDENTIAL BUILDING DETAIL

APPLICATION REF EST COST LOCATION PARCEL CODE

OWNER

FIRE PROTE NOVA FIRE PROTECTION INC

GEN CONTRA LENNAR

GEN CONTRA DELTA CARPENTRY CONTRACTORS

GEN CONTRA TEMPCO HEATING & AIR CONDITIONING CO

PROPOWNER LENNAR

PLUMBING ACTION PLUMBING CO INC

ROOFING TIM COTE INC

APPLICATION TOTALS 26,239.35 26,239.35

66661 173,849 1253 GLENMONT STREET 03-05-376-003-04

LENNAR

PERMITS 05/01/25 - 05/31/25 PERMITS YEAR TO DATE EST VALUE EST VALUE PERMIT NUMBER TYPE **STATUS** EST COST ISSUED EXPIRES **FEES FEES** 173.849 05/21/25 05/21/26 25.544.63 25.544.63 NEWRESBLDG ISSUED 173,849 173,849 B20224730 WM20224731 173,849 05/21/25 05/21/26 WTR METER ISSUED 0 634.00 0 634.00

DESC OF WORK:

LENNAR ALGONQUIN MEADOWS

LOT: 109- 1 PLAN: MARIANNE 1E

PARTIES INVOLVED:

DEVELOPER LENNAR

ELECTRCIAN SUPERIOR ELECTRICAL TECHNOLOGIES

FIRE PROTE NOVA FIRE PROTECTION INC

GEN CONTRA LENNAR

GEN CONTRA DELTA CARPENTRY CONTRACTORS

GEN CONTRA TEMPCO HEATING & AIR CONDITIONING CO

PROPOWNER LENNAR

PLUMBING ACTION PLUMBING CO INC

ROOFING TIM COTE INC

APPLICATION TOTALS 26,178.63 26,178.63

66662 186,760 1251 GLENMONT STREET 03-05-376-003-05 LENNAR

PERMITS 05/01/25 - 05/31/25 PERMITS YEAR TO DATE PERMIT NUMBER STATUS EST COST ISSUED EXPIRES EST VALUE **FEES** EST VALUE **FEES** B20224728 NEWRESBLDG ISSUED 186.760 05/21/25 05/21/26 186,760 25,605,35 186,760 25.605.35 WM20224729 186,760 05/21/25 05/21/26 0 634.00 0 WTR METER ISSUED 634.00

DESC OF WORK:

LENNAR ALGONQUIN MEADOWS

LOT: 109- 2 PLAN: CHARLOTTE 2E

PARTIES INVOLVED:

DEVELOPER LENNAR

ELECTRCIAN SUPERIOR ELECTRICAL TECHNOLOGIES

FIRE PROTE NOVA FIRE PROTECTION INC

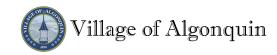
GEN CONTRA LENNAR

GEN CONTRA DELTA CARPENTRY CONTRACTORS

GEN CONTRA TEMPCO HEATING & AIR CONDITIONING CO

PROPOWNER LENNAR

Report generated: 06/04/2025 11:50 User: hlee Program ID: pipiarpt



#### PERMITS ISSUED ANALYSIS

PLUMBING ACTION PLUMBING CO INC

MAY 2025

DEPARTMENT: COMMUNITY DEVELOPMEN

PROJECT : NEW RESIDENTIAL BUILDING DETAIL

APPLICATION REF	EST COST	LOCATION OWNER	PARCEL CODE	
ROOFING TIM	COTE INC			
APPLICATION TOTALS			,	6,239.35
66665	205,436	1260 GLENMONT STREET	03-05-377-007-01	

PERMITS 05/01/25 - 05/31/25 PERMITS YEAR TO DATE PERMIT NUMBER EST COST ISSUED EXPIRES EST VALUE TYPE STATUS FEES **EST VALUE FEES** 205,436 05/21/25 05/21/26 28,669.78 B20224738 NEWRESBLDG ISSUED 205,436 205,436 28,669.78 205,436 05/21/25 05/21/26 WM20224739 WTR METER ISSUED 0 634.00 634.00 DESC OF WORK: LENNAR ALGONQUIN MEADOWS LOT: 132- 1 PLAN: CHATHAM 2F PARTIES INVOLVED: DEVELOPER LENNAR

FIRE PROTE NOVA FIRE PROTECTION INC
GEN CONTRA LENNAR

ELECTRCIAN SUPERIOR ELECTRICAL TECHNOLOGIES

GEN CONTRA DELTA CARPENTRY CONTRACTORS

GEN CONTRA TEMPCO HEATING & AIR CONDITIONING CO

LENNAR

PROPOWNER LENNAR

PLUMBING ACTION PLUMBING CO INC

ROOFING TIM COTE INC

APPLICATION TOTALS 29,303.78 29,303.78

66666 177,308 1262 GLENMONT STREET 03-05-377-007-02

LENNAR

						PERMITS 05/01/	25 - 05/31/25	PERMITS YEA	R TO DATE
PERMIT NUMBER	TYPE	STATUS	EST COST	ISSUED	EXPIRES	EST VALUE	FEES	EST VALUE	FEES
B20224740	NEWRESBLD	G ISSUED			05/21/26	177,308	28,438.78	177,308	28,438.78
WM20224741	WTR METER	ISSUED	177,308	05/21/25	05/21/26	0	634.00	0	634.00
DESC OF WORK:									
LENNAR ALGONQUI									
LOT: 132-2 PLAI	N: AMHERST 1	F							
PARTIES INVOLVED:									
DEVELOPER LENNA									
ELECTRCIAN SUPE			DLOGIES						
FIRE PROTE NOVA		TION INC							
GEN CONTRA LENNA									
GEN CONTRA DELTA									
GEN CONTRA TEMPO		AIR COND	ITIONING CO						
PROPOWNER LENN									
	ON PLUMBING	CO INC							
ROOFING TIM (	COTE INC								
APPLICATION TOTALS							29,072.78		29,072.78
66667	177,308	1264 GLE	NMONT STREE	Т		03-05-377-0	07-03		

# Village of Algonquin

## **PERMITS ISSUED ANALYSIS**

LENNAR

PERMIT NUMBER	TYPE	STATUS	EST COST :			PERMITS 05/01/2 EST VALUE	5 - 05/31/25 FEES	PERMITS YEA EST VALUE	AR TO DATE FEES
DEPARTMENT: COMMUNIT PROJECT : NEW RESI				M	AY 2025				DETAIL
APPLICATION REF	EST COST					PARCEL CODE			
	: AMHERST 1 R IOR ELECTRIO FIRE PROTECT R CARPENTRY O O HEATING &	ISSUED  CAL TECHNOL  TION INC  CONTRACTORS  AIR CONDIT	177,308 (		05/21/26 05/21/26	177,308 0	28,438.78 634.00	177,308 0	28,438.78 634.00
APPLICATION TOTALS							29,072.78		29,072.78
66668	205,436	1266 GLENN LENNAR	MONT STREET			03-05-377-00	· · · · · · · · · · · · · · · · · · ·		23,072170
PERMIT NUMBER	TYPE	STATUS	EST COST :	TSSHED	EXPIRES	PERMITS 05/01/2 EST VALUE	5 - 05/31/25 FEES	PERMITS YEA	AR TO DATE FEES
B20224744 WM20224745 DESC OF WORK: LENNAR ALGONQUIN LOT: 132- 4 PLA PARTIES INVOLVED: DEVELOPER LENNA ELECTRCIAN SUPER FIRE PROTE NOVA GEN CONTRA LENNA GEN CONTRA DELTA GEN CONTRA TEMPC PROPOWNER LENNA PLUMBING ACTIO	NEWRESBLDG WTR METER  MEADOWS N: CHATHAM ;  R IOR ELECTRI FIRE PROTEC' R CARPENTRY 6 O HEATING &	G ISSUED ISSUED  2F -  CAL TECHNOL FION INC  CONTRACTORS AIR CONDIT	205,436 ( 205,436 (	05/21/25	05/21/26 05/21/26	205,436	28,669.78 634.00	205,436	28,669.78 634.00
APPLICATION TOTALS							29,303.78		29,303.78
66721	228,297	1101 WATER LENNAR	RFORD STREE	Γ		03-05-300-01	.OJB		
PERMIT NUMBER B20224750 wm20224751	TYPE NEWRESBLDO WTR METER			05/21/25	EXPIRES 05/21/26 05/21/26	PERMITS 05/01/2 EST VALUE 228,297 0	5 - 05/31/25 FEES 31,317.03 634.00	PERMITS YEA EST VALUE 228,297 0	AR TO DATE FEES 31,317.03 634.00
WIMCOSCAL 2T	WIK METEK	1220FD	220,297 (	J3/ Z1/ Z3	03/21/20	U	034.00	U	034.00

Report generated: 06/04/2025 11:50 User: hlee Program ID: pipiarpt



DETAIL

#### PERMITS ISSUED ANALYSIS

DESC OF WORK:

LENNAR ALGONQUIN MEADOS

LOT: 10 - PLAN: BISCAYNE W/FULL BASEMENT - WATER METER 1"

MAY 2025

DEPARTMENT: COMMUNITY DEVELOPMEN PROJECT : NEW RESIDENTIAL BUILDING

APPLICATION REF EST COST LOCATION PARCEL CODE **OWNER** 

PARTIES INVOLVED:

DEVELOPER LENNAR

ELECTRCIAN AEROTEC ELECTRIC

GEN CONTRA LENNAR

GEN CONTRA DELTA CARPENTRY CONTRACTORS

GEN CONTRA TEMPCO HEATING & AIR CONDITIONING CO

PROPOWNER LENNAR

S3 PLUMBING AND MECHANICAL PLUMBING

ROOFING TIM COTE INC

31.951.03 31.951.03 APPLICATION TOTALS

03-05-300-010IC 66722 232,286 1121 WATERFORD STREET

LENNAR

PERMITS 05/01/25 - 05/31/25 PERMITS YEAR TO DATE PERMIT NUMBER TYPE STATUS EST COST ISSUED EXPIRES EST VALUE **FEES** EST VALUE **FEES** B20224748 NEWRESBLDG ISSUED 232,286 05/21/25 05/21/26 232,286 32,764.11 232,286 32,764.11 WM20224749 232,286 05/21/25 05/21/26 634.00 WTR METER ISSUED 634.00

DESC OF WORK:

TEMPLATE - LENNAR ALGONQUIN MEADOWS

LOT: 12 - PLAN: BRYCE W/FULL LOOKOUT BASEMENT WATER METER 1"

PARTIES INVOLVED: DEVELOPER LENNAR

ELECTRCIAN AEROTEC ELECTRIC

GEN CONTRA LENNAR

GEN CONTRA DELTA CARPENTRY CONTRACTORS

GEN CONTRA TEMPCO HEATING & AIR CONDITIONING CO

PROPOWNER LENNAR

PLUMBING S3 PLUMBING AND MECHANICAL

ROOFING TIM COTE INC

APPLICATION TOTALS 33.398.11 33,398.11

120 NEWBURGH LANE 03-05-300-010GB 66723 225,152 LENNAR

PERMITS 05/01/25 - 05/31/25 PERMITS YEAR TO DATE PERMIT NUMBER EST COST ISSUED EXPIRES EST VALUE **EST VALUE** TYPE STATUS FEES FEES B20224746 225,152 05/21/25 05/21/26 31,317.03 225,152 NEWRESBLDG ISSUED 225,152 31,317.03 WM20224747 225,152 05/21/25 05/21/26 0 0 634.00 634.00 WTR METER ISSUED DESC OF WORK:

LENNAR ALGONQUIN MEADOS

LOT: 44 - PLAN: BISCAYNE W/FULL BASEMENT - WATER METER 1''

PARTIES INVOLVED:


DEVELOPER LENNAR

ELECTRCIAN AEROTEC ELECTRIC

GEN CONTRA LENNAR

GEN CONTRA DELTA CARPENTRY CONTRACTORS

Report generated: 06/04/2025 11:50 hlee Program ID: pipiarpt



#### **PERMITS ISSUED ANALYSIS**

GEN CONTRA TEMPCO HEATING & AIR CONDITIONING CO

MAY 2025

DEPARTMENT: COMMUNITY DEVELOPMEN

PROJECT : NEW RESIDENTIAL BUILDING DETAIL

APPLICATION REF EST COS	T LOCATION OWNER	PARCEL CO	DDE		
PROPOWNER LENNAR PLUMBING S3 PLUMBING AN ROOFING TIM COTE INC	D MECHANICAL				
APPLICATION TOTALS PROJECT TOTALS		7,866,266	31,951.03 1,065,054.19	7,866,266	31,951.03 1,065,054.19



## **PERMITS ISSUED ANALYSIS**

**MAY 2025** 

DEPARTMENT: COMMUNITY DEVELOPMEN

PROJECT : ADDITION/ BUILDOUT RESIDENTIAL DETAIL

APPLICATION REF	EST COST	LOCATION OWNER	PARCEL CODE
66585	47,750	1001 NORTH RIVER ROAD	19-27-476-010
		ROBERT BAKER	

						PERMITS 05/01/2	5 - 05/31/25	PERMITS YEAR	TO DATE
PERMIT NUMBER	TYPE	STATUS	EST COST	ISSUED	EXPIRES	EST VALUE	FEES	EST VALUE	FEES
в20224807	ADD BLDOUT	ISSUED	47,750	05/30/25	5 05/30/26	47,750	401.00	47,750	401.00
DESC OF WORK:									
REMOVE OLD 20X22	DETACHED GA	RAGE.REBL	IILD 22X27,	594 SQ F	-T				
DETACHED GARAGE.	16FT HIGH,	SAME LOCA	TION. ELEC.	.SERV-60/	AMP				
PARTIES INVOLVED:									
ELECTRCIAN METER	ELECTRIC IN	C							
GEN CONTRA RICKY	CONSTRUCTIO	N							
PROPOWNER ROBERT	BAKER								
APPLICATION TOTALS							401.00		401.00
PROJECT TOTALS						47,750	401.00	47,750	401.00

Report generated: 06/04/2025 11:50 User: hlee Program ID: pipiarpt

# Village of Algonquin

#### PERMITS ISSUED ANALYSIS

**MAY 2025** 

DEPARTMENT: COMMUNITY DEVELOPMEN

PROJECT : ADDITION/ BUILDOUT COMMERCIAL **DETAIL** 

APPLICATION REF EST COST LOCATION PARCEL CODE OWNER 65940 90,000 121 SOUTH RANDALL ROAD 19-29-301-019

MANAGEMENT MARKETING SERVICES

PERMITS 05/01/25 -05/31/25 PERMITS YEAR TO DATE FEES PERMIT NUMBER **TYPE STATUS** EST COST ISSUED EXPIRES EST VALUE **FEES EST VALUE** OR20224529 90,000 05/02/25 100.00 100.00 CO RES COMPLT

DESC OF WORK:

30' X 80' COMMERCIAL INTERIOR BUILDOUT-NO STRUCTURAL CHANGES

121-123 S RANDALL ROAD

PARTIES INVOLVED:

ELECTRCIAN RINATO BUILDERS INC

FIRE PROTE CENTURY AUTOMATIC SPRINKLER CO INC

GEN CONTRA PAP CONSTRUCTION CO.

OTHER AIRE SERVICES

PROPOWNER MANAGEMENT MARKETING SERVICES

PLUMBING MCELROY PLUMBING INC

100.00 100.00 APPLICATION TOTALS

150.000 1716 SOUTH RANDALL ROAD 03-06-226-005 66539

SHERRY DEVOGE

PERMITS 05/01/25 - 05/31/25 PERMITS YEAR TO DATE PERMIT NUMBER TYPE **STATUS** EST COST ISSUED EXPIRES EST VALUE **FEES** EST VALUE **FEES** B20224712 ADDBULD CO ISSUED 150,000 05/20/25 05/20/26 150,000 1.807.00 150,000 1,807.00

DESC OF WORK:

INTERIOR OFFICE BUILDOUT

V'S BARBER SHOP PARTIES INVOLVED:

ELECTRCIAN EDGE ELECTRICAL SYSTEMS LLC

FIRE PROTE USA FIRE PROTECTION

GEN CONTRA COLLIN CONSTRUCTION SERVICES

OTHER VP MECHANICAL INC PROPOWNER SHERRY DEVOGE PLUMBING HARTWIG MECHANICAL

APPLICATION TOTALS

1.807.00 1,807.00 66651 21,985 2286 COUNTY LINE ROAD 19-32-351-021

HARRIS TR SVGS BANK TR 11 5374

PERMITS 05/01/25 - 05/31/25 PERMITS YEAR TO DATE PERMIT NUMBER **STATUS** EST COST ISSUED EXPIRES EST VALUE **FEES EST VALUE FEES** 21,985 B20224710 ADDBULD CO ISSUED 21,985 05/20/25 05/20/26 21,985 7,253.00 7,253.00

DESC OF WORK:

INSTALL DEMISING WALL AAPROX. 60'X12', INSULATE MIN R-21 TO

DIVE UNITS, RELOC. LIGHTING, PATCH WALLS. SEE TEXT

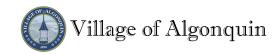
PARTIES INVOLVED:

ELECTRCIAN UP TO CODE ELECTRIC COMPANY

GEN CONTRA EXTREME REMODELING

PROPOWNER HARRIS TR SVGS BANK TR 11 5374

Report generated: 06/04/2025 11:50 h1ee Program ID: pipiarpt



#### **PERMITS ISSUED ANALYSIS**

PROPOWNER EXTREME REMODELING

MAY 2025

DEPARTMENT: COMMUNITY DEVELOPMEN

PROJECT : ADDITION/ BUILDOUT COMMERCIAL DETAIL

APPLICATION REF	EST COST	LOCATION OWNER	PARCEL CODE			
APPLICATION TOTALS PROJECT TOTALS			171,985	7,253.00 9,160.00	171,985	7,253.00 9,160.00

Report generated: 06/04/2025 11:50 hlee pipiarpt



#### PERMITS ISSUED ANALYSIS

**MAY 2025** 

DEPARTMENT: COMMUNITY DEVELOPMEN

PROJECT : PATIO DETAIL

APPLICATION REF EST COST LOCATION PARCEL CODE
OWNER
65344 5,885 1004 DR. JOHN BURKEY DRIVE 18-36-328-026

MELISSA OCONNOR

PERMITS 05/01/25 - 05/31/25 PERMITS YEAR TO DATE
PERMIT NUMBER TYPE STATUS EST COST ISSUED EXPIRES EST VALUE FEES

X EXTENSION1 FEE 5,885 0 .00 0 .00

DESC OF WORK:

PATIO 19X15, STAIRS 17X3 (BACK DOOR) 4000 FIBER MESH

PARTIES INVOLVED:

GEN CONTRA M1 CONCRETE PROPOWNER MELISSA OCONNOR

APPLICATION TOTALS .00 .00

66170 32,389 312 WEST POINT CIRCLE 18-36-326-019 LENNAR HOMES

PERMITS 05/01/25 - 05/31/25 PERMITS YEAR TO DATE PERMIT NUMBER TYPE STATUS EST COST ISSUED EXPIRES EST VALUE FEES **EST VALUE** FEES E20224714 ELEC BASIC ISSUED 32,389 05/15/25 11/11/25 45.00 45.00 G20224715 GAS **ISSUED** 32,389 05/15/25 11/11/25 0 45.00 0 45.00 DESC OF WORK:

PAVER PATIO 6'' STONE BASE 1" SAND LEVELING ADD 24" WALL AROUND PERIMETER AND GRILL ISLAND 36"X60" GAS LINE AND ELEC.

PARTIES INVOLVED:
ELECTRCIAN TRRS LLC
GEN CONTRA TRRS LLC
PROPOWNER LENNAR HOMES
PROPOWNER DONALD VOIGT

APPLICATION TOTALS 90.00 90.00

66436 13,000 1911 HIGHMEADOW LANE 03-08-203-001
SCOTT VAUGHN

PERMITS 05/01/25 - 05/31/25 PERMITS YEAR TO DATE PERMIT NUMBER **TYPE** STATUS EST COST ISSUED EXPIRES EST VALUE FEES **EST VALUE FEES** A20224536 45.00 13,000 05/08/25 11/04/25 45.00 PATIO **ISSUED** DESC OF WORK:

REM. PAVER PATIO, REPLC W/CONCRETE 17X27, REM & REPLC WALL

REMOVE PAVER SIDEWALK AND REPLACE WITH CONCRETE PARTIES INVOLVED:

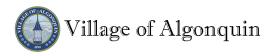
GEN CONTRA SOTO CONCRETE INC PROPOWNER SCOTT VAUGHN

APPLICATION TOTALS 45.00 45.00

66458 5,000 1480 POWDER HORN DRIVE 19-35-102-009

ENRIQUEZ/SALGADO

Report generated: 06/04/2025 11:50 User: hlee Program ID: pipiarpt



#### PERMITS ISSUED ANALYSIS

|--|

PERMIT NUMBER TYPE STATUS EST COST ISSUED EXPIRES EST VALUE FEES EST VALUE FEES MAY 2025

DEPARTMENT: COMMUNITY DEVELOPMEN

PROJECT : PATIO DETAIL

APPLICATION REF EST COST LOCATION PARCEL CODE **OWNER** A20224467 45.00 PATIO 5,000 05/05/25 11/01/25 0 45.00 **ISSUED** 

DESC OF WORK:

16'x35' BRICK PAVER PATIO 6" STONE BASE WITH SAND

FOR LEVELING PARTIES INVOLVED:

GEN CONTRA ENRIQUEZ/SALGADO PROPOWNER ENRIQUEZ/SALGADO

APPLICATION TOTALS 45.00 45.00

66471 12,000 1690 CREEKS CROSSING DRIVE 03-05-476-012

CYNTHIA GLASER

PERMITS 05/01/25 - 05/31/25 PERMITS YEAR TO DATE PERMIT NUMBER **TYPE STATUS** EST COST ISSUED EXPIRES EST VALUE **FEES EST VALUE FEES** 12,000 05/01/25 10/28/25 45.00 A20224528 WALKWAY ISSUED 45.00 DESC OF WORK: INSTALLATION OF 15X32 PAVER PATIO, PAVER WALKWAY FROM

DRIVEWAY TO FRONT STOOP

PARTIES INVOLVED:

GEN CONTRA TIM BORTH DESIGNS PROPOWNER CYNTHIA GLASER

APPLICATION TOTALS 45.00 45.00

66512 8.038 342 WEST POINT CIRCLE 18-36-377-072 GRZEGORZ MOSIO

PERMITS 05/01/25 - 05/31/25 PERMITS YEAR TO DATE PERMIT NUMBER **TYPE STATUS** EST COST ISSUED EXPIRES EST VALUE FEES **EST VALUE FEES** 45.00 A20224433 PATIO ISSUED 8.038 05/01/25 10/28/25 45.00

DESC OF WORK:

BUILD NEW CONCRETE PATIO IN BACKYARD AND SERVICE WALK

PARTTES INVOLVED:

GEN CONTRA M1 CONCRETE PROPOWNER GRZEGORZ MOSIO

45.00 45.00 APPLICATION TOTALS

66569 10,800 326 WEST POINT CIRCLE 18-36-326-026

JOHN SEO

PERMITS 05/01/25 - 05/31/25 PERMITS YEAR TO DATE FEES PERMIT NUMBER EST COST ISSUED EXPIRES EST VALUE **FEES EST VALUE TYPE** STATUS 10.800 05/05/25 11/01/25 A20224461 ISSUED 45.00 45.00 PATIO

DESC OF WORK:

CONCRETE PATIO, REMOVE EXISTING STOOP AND REPLACE. STOOP-17.6'X16' PLUS 20'X16.6'

PARTIES INVOLVED:

Report generated: 06/04/2025 11:50 h1ee Program ID: pipiarpt



## **PERMITS ISSUED ANALYSIS**

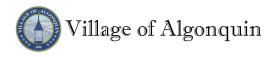
GEN CONTRA PRAIRIE CONCRETE AND EXCAVATING INC

MAY 2025

DELAKTMENT. COMMONITT DEVELOTMEN	DEPARTMENT:	COMMUNITY	DEVELOPMEN	
----------------------------------	-------------	-----------	------------	--

PROJECT : PATIO	DETAIL
-----------------	--------

PROJECT : PATIO								DETAIL
APPLICATION REF	EST COST	LOCATION OWNER			PARCEL CODE			
PROPOWNER JOHN	SE0	OWNER						
APPLICATION TOTALS						45.00		45.00
66577	63,000	318 WEST CHRIS KAR	POINT CIRCLE OUNTZAOS		18-36-326-022			
PERMIT NUMBER	TYPE	STATUS	EST COST ISSUED EXPI	TDEC	PERMITS 05/01/25 - EST VALUE	- 05/31/25 FEES	PERMITS YEA EST VALUE	AR TO DATE FEES
A20224470	PATIO	ISSUED	63,000 05/06/25 11/0		0	45.00	0	45.00
DESC OF WORK: 995 STAMPED CONC & LEDGESTONE STE PARTIES INVOLVED: GEN CONTRA SEASO	P. GRILL PF	REP COUNTER						
PROPOWNER CHRIS			NS					
APPLICATION TOTALS						45.00		45.00
66579	7,400		RFORD DRIVE ZSIMMONS WILKENS		03-05-177-022			
DEDMIT NUMBER	TVDE	CTATUC	FCT COST TSSUED EVE	TDEC	PERMITS 05/01/25 ·		PERMITS YEA	
PERMIT NUMBER A20224454 DESC OF WORK: REMOVE OLD CONCR 27X24 FEET, REPA PARTIES INVOLVED: GEN CONTRA EIZA' PROPOWNER LAURA	IR 2X4 STÉ S CORPORATI	ION	FST COST ISSUED EXPI 7,400 05/02/25 10/2 W CONCRETE PATIO		EST VALUE 0	FEES 45.00	EST VALUE 0	FEES 45.00
APPLICATION TOTALS						45.00		45.00
66587	19,179	370 MAHOG PETER WIC			03-02-201-036			
					PERMITS 05/01/25 ·		PERMITS YEA	
PERMIT NUMBER A20224465	TYPE PATIO	STATUS ISSUED	EST COST ISSUED EXPI 19,179 05/05/25 11/0		EST VALUE 0	FEES 90.00	EST VALUE 0	FEES 90.00
DESC OF WORK:	PATIO AND E A-SEE TEXT	ENTRY AREA.	INSTALL 140 SF PAVERS	-, - 5	·		·	30.00
APPLICATION TOTALS						90.00		90.00
66595	26,500	332 WEST DEBORAH H	POINT CIRCLE O		18-36-326-029			



## **PERMITS ISSUED ANALYSIS**

PERMIT NUMBER	TYPE	STATUS	EST COST		EXPIRES	PERMITS 05/01/2 EST VALUE	25 - 05/31/25 FEES	PERMITS YEA EST VALUE	R TO DATE FEES
DEPARTMENT: COMMUNIT PROJECT : PATIO	Y DEVELOPME	N		M	AY 2025				DETAIL
APPLICATION REF	EST COST	LOCATION				PARCEL CODE			
A20224453	PATIO	OWNER ISSUED	26,500	05/02/25	10/29/25	0	45.00	0	45.00
DESC OF WORK: INSTALLATION OF YARD STEPS AND P PARTIES INVOLVED: GEN CONTRA ROCK PROPOWNER DEBOR	ATIO. INSTA SPRING LAND	LL SEATING		AND FRONT					
APPLICATION TOTALS							45.00		45.00
66598	4,000	1455 CHAR ANTHONY J				03-03-232-0	09		
DEDMIT NUMBER	TVDE	CTATUC	ECT COCT	TCCUED	EVETEC	PERMITS 05/01/		PERMITS YEA	
PERMIT NUMBER A20224455 DESC OF WORK:	TYPE PATIO	STATUS ISSUED	EST COST 4,000	05/02/25	EXPIRES 10/29/25	EST VALUE 0	FEES 45.00	EST VALUE 0	FEES 45.00
REMOVE EXISTING ADD 4" OF CONCRE PARTIES INVOLVED: GEN CONTRA CORRA PROPOWNER ANTHO	TE FOR 22X1 L CONSTRUCT	.4 PATIO		WIRE MES	Н				
APPLICATION TOTALS							45.00		45.00
66599	7,000	1710 FERN KRZYSZTOF	WOOD LANE KOWALCZYK			03-05-252-0	03		
						PERMITS 05/01/	25 - 05/31/25	PERMITS YEA	R TO DATE
PERMIT NUMBER A20224456	TYPE PATIO	STATUS ISSUED	EST COST	ISSUED 05/05/25	EXPIRES	EST VALUE 0	FEES 45.00	EST VALUE 0	FEES 45.00
DESC OF WORK: REPLACE WOODEN D			,	, ,	11/01/23	Ū	43.00	Ü	43.00
PARTIES INVOLVED: GEN CONTRA EUROQ PROPOWNER KRZYS									
APPLICATION TOTALS							45.00		45.00
66630	16,500	651 BROOK STEVENS,	SIDE AVENU MARK R GAI			19-31-102-0	29		
						PERMITS 05/01/		PERMITS YEA	
PERMIT NUMBER A20224571	TYPE PATIO	STATUS ISSUED	EST COST 16,500	ISSUED 05/12/25	EXPIRES 11/08/25	EST VALUE 0	FEES 45.00	EST VALUE 0	FEES 45.00
A20224572 DESC OF WORK:	WALKWAY	ISSUED		05/12/25		0	45.00	0	45.00
INSTALL NEW PATI	O UNDER DEC	к 52х16; 2	0x4 WALKWA	Y IN BACK					

Report generated: 06/04/2025 11:50 User: hlee Program ID: pipiarpt



## **PERMITS ISSUED ANALYSIS**

ADD STEP TO SOOP TOTAL 15FT 18" TREAD 7.5" HEIGHT

MAY 2025

DEPARTMENT: COMMUNITY DEVELOPMEN

PROJECT : PATIO DETAIL

APPLICATION REF	EST COST	LOCATION OWNER		PARCEL CODE			
PARTIES INVOLVED: GEN CONTRA M LOP PROPOWNER STEVE							
APPLICATION TOTALS					90.00		90.00
66645	7,000	22 TWICKE		18-25-351-072			
		JOHN P LAN	MAR				
DEDUTT	T) /DE	67.716	FOT COOK TOOLED EVELDES	PERMITS 05/01/25		PERMITS YEAR	
PERMIT NUMBER A20224546	TYPE PATIO	STATUS ISSUED	EST COST ISSUED EXPIRES 7,000 05/08/25 11/04/25	EST VALUE 0	FEES 45.00	EST VALUE 0	FEES 45.00
DESC OF WORK:	CONCRETE DA	TTO AND BEI	DIACE THE KIND WITH AN				
ADDITION 4'X6' B		ATTO AND REI	PLACE IN KIND WITH AN				
PARTIES INVOLVED: GEN CONTRA CARDE	NAS CONCRET						
PROPOWNER JOHN		_					
APPLICATION TOTALS					45.00		45.00
66664	5,000	102 ELLIS	ROAD	18-36-326-002	13100		13100
		JASON ESP	INOSA				
				PERMITS 05/01/25		PERMITS YEAR	TO DATE
PERMIT NUMBER	TYPE	STATUS	EST COST ISSUED EXPIRES 5 000 05/07/25 11/03/25	EST VALUE	FEES	EST VALUE	FEES
A20224505 DESC OF WORK:	PATIO	ISSUED	EST COST ISSUED EXPIRES 5,000 05/07/25 11/03/25				
A20224505	PATIO	ISSUED		EST VALUE	FEES	EST VALUE	FEES
A20224505 DESC OF WORK: CONCRETE PATIO I PARTIES INVOLVED:	PATIO NSTALL 400	ISSUED FT		EST VALUE	FEES	EST VALUE	FEES
A20224505 DESC OF WORK: CONCRETE PATIO I	PATIO NSTALL 400 LINE PAVIN	ISSUED FT		EST VALUE	FEES	EST VALUE	FEES
A20224505 DESC OF WORK: CONCRETE PATIO I PARTIES INVOLVED: GEN CONTRA WHITE PROPOWNER JASON	PATIO NSTALL 400 LINE PAVIN	ISSUED FT		EST VALUE	FEES 45.00	EST VALUE	FEES 45.00
A20224505 DESC OF WORK: CONCRETE PATIO I PARTIES INVOLVED: GEN CONTRA WHITE	PATIO NSTALL 400 LINE PAVIN	ISSUED FT IG		EST VALUE	FEES	EST VALUE	FEES
A20224505 DESC OF WORK: CONCRETE PATIO I  PARTIES INVOLVED: GEN CONTRA WHITE PROPOWNER JASON  APPLICATION TOTALS	PATIO NSTALL 400 LINE PAVIN ESPINOSA	ISSUED FT IG	5,000 05/07/25 11/03/25 SIDE AVENUE	EST VALUE 0	FEES 45.00	EST VALUE	FEES 45.00
A20224505 DESC OF WORK: CONCRETE PATIO I PARTIES INVOLVED: GEN CONTRA WHITE PROPOWNER JASON APPLICATION TOTALS 66710	PATIO NSTALL 400 LINE PAVIN ESPINOSA 9,398	ISSUED  FT  IG  671 BROOKS MARY SMITH	5,000 05/07/25 11/03/25  SIDE AVENUE	19-31-102-027 PERMITS 05/01/25	FEES 45.00 45.00	EST VALUE 0	FEES 45.00 45.00
A20224505 DESC OF WORK: CONCRETE PATIO I PARTIES INVOLVED: GEN CONTRA WHITE PROPOWNER JASON APPLICATION TOTALS 66710 PERMIT NUMBER	PATIO NSTALL 400 LINE PAVIN ESPINOSA 9,398 TYPE	ISSUED  FT  IG  671 BROOKS  MARY SMITH	5,000 05/07/25 11/03/25  SIDE AVENUE H  EST COST ISSUED EXPIRES	19-31-102-027  PERMITS 05/01/25 EST VALUE	FEES 45.00 45.00	EST VALUE 0  PERMITS YEAR EST VALUE	45.00  TO DATE FEES
A20224505 DESC OF WORK: CONCRETE PATIO I  PARTIES INVOLVED: GEN CONTRA WHITE PROPOWNER JASON  APPLICATION TOTALS 66710  PERMIT NUMBER A20224773 DESC OF WORK:	PATIO  NSTALL 400  LINE PAVIN ESPINOSA  9,398  TYPE PATIO	ISSUED  FT  IG  671 BROOKS  MARY SMITH  STATUS  ISSUED	5,000 05/07/25 11/03/25  SIDE AVENUE H  EST COST ISSUED EXPIRES 9,398 05/27/25 11/23/25	19-31-102-027 PERMITS 05/01/25	FEES 45.00 45.00	EST VALUE 0	FEES 45.00 45.00
A20224505 DESC OF WORK: CONCRETE PATIO I  PARTIES INVOLVED: GEN CONTRA WHITE PROPOWNER JASON  APPLICATION TOTALS 66710  PERMIT NUMBER A20224773 DESC OF WORK: POOL DECK EXTENS	PATIO  NSTALL 400  LINE PAVIN ESPINOSA  9,398  TYPE PATIO  ION-STAMPED	ISSUED  FT  AG  671 BROOKS MARY SMITH  STATUS ISSUED  CONCRETE-N	5,000 05/07/25 11/03/25  SIDE AVENUE H  EST COST ISSUED EXPIRES	19-31-102-027  PERMITS 05/01/25 EST VALUE	FEES 45.00 45.00	EST VALUE 0  PERMITS YEAR EST VALUE	45.00  TO DATE FEES
A20224505 DESC OF WORK: CONCRETE PATIO I  PARTIES INVOLVED: GEN CONTRA WHITE PROPOWNER JASON  APPLICATION TOTALS 66710  PERMIT NUMBER A20224773 DESC OF WORK: POOL DECK EXTENS 12'X6', 10'X34', PARTIES INVOLVED:	PATIO  NSTALL 400  LINE PAVIN ESPINOSA  9,398  TYPE PATIO  ION-STAMPED 2'X12'. 43	ISSUED  FT  GG  671 BROOKS MARY SMITH  STATUS ISSUED  CONCRETE-N  G6 SQ FT	5,000 05/07/25 11/03/25  SIDE AVENUE H  EST COST ISSUED EXPIRES 9,398 05/27/25 11/23/25	19-31-102-027  PERMITS 05/01/25 EST VALUE	FEES 45.00 45.00	EST VALUE 0  PERMITS YEAR EST VALUE	45.00  TO DATE FEES
A20224505 DESC OF WORK: CONCRETE PATIO I  PARTIES INVOLVED: GEN CONTRA WHITE PROPOWNER JASON  APPLICATION TOTALS 66710  PERMIT NUMBER A20224773 DESC OF WORK: POOL DECK EXTENS 12'X6', 10'X34',	PATIO  NSTALL 400  LINE PAVIN ESPINOSA  9,398  TYPE PATIO  ION-STAMPED 2'X12'. 43  S BRICKPAVE	ISSUED  FT  GG  671 BROOKS MARY SMITH  STATUS ISSUED  CONCRETE-N  G6 SQ FT	5,000 05/07/25 11/03/25  SIDE AVENUE H  EST COST ISSUED EXPIRES 9,398 05/27/25 11/23/25	19-31-102-027  PERMITS 05/01/25 EST VALUE	FEES 45.00 45.00	EST VALUE 0  PERMITS YEAR EST VALUE	45.00  TO DATE FEES
A20224505 DESC OF WORK: CONCRETE PATIO I  PARTIES INVOLVED: GEN CONTRA WHITE PROPOWNER JASON  APPLICATION TOTALS 66710  PERMIT NUMBER A20224773 DESC OF WORK: POOL DECK EXTENS 12'X6', 10'X34', PARTIES INVOLVED: GEN CONTRA A PLU	PATIO  NSTALL 400  LINE PAVIN ESPINOSA  9,398  TYPE PATIO  ION-STAMPED 2'X12'. 43  S BRICKPAVE	ISSUED  FT  GG  671 BROOKS MARY SMITH  STATUS ISSUED  CONCRETE-N  G6 SQ FT	5,000 05/07/25 11/03/25  SIDE AVENUE H  EST COST ISSUED EXPIRES 9,398 05/27/25 11/23/25	19-31-102-027  PERMITS 05/01/25 EST VALUE	FEES 45.00 45.00	EST VALUE 0  PERMITS YEAR EST VALUE	45.00  TO DATE FEES




## **PERMITS ISSUED ANALYSIS**

66713 7,000 1830 WAVERLY LANE 03-05-176-020 MEDINA, JAVIER & CARMEN

PERMIT NUMBER	ТҮРЕ	STATUS	EST COST ISSUED EXPI	RES	PERMITS 05/01/25 - EST VALUE	- 05/31/25 FEES	PERMITS YEAR EST VALUE	TO DATE FEES
DEPARTMENT: COMMUNITY PROJECT : PATIO	Y DEVELOPME	EN	MAY 202	25				DETAIL
APPLICATION REF	EST COST	LOCATION OWNER			PARCEL CODE			
A20224590 DESC OF WORK: TEAR OUT DECK REI 952SQ FT LANDING PARTIES INVOLVED: GEN CONTRA MEDINA PROPOWNER MEDINA	"STEP 20'4 A. JAVIER &	ISSUED CONCRETE P X4' CARMEN	7,000 05/14/25 11/10 ATIO	0/25	0	45.00	0	45.00
APPLICATION TOTALS	11 520	4150			10 25 451 022	45.00		45.00
66766	11,529		ERLUST DRIVE MORALES COTTO		18-25-451-032			
PERMIT NUMBER	TYPE	STATUS	EST COST ISSUED EXPIR		PERMITS 05/01/25 - EST VALUE	- 05/31/25 FEES	PERMITS YEAR EST VALUE	TO DATE FEES
A20224800 DESC OF WORK: BACKYARD PATIO 32	PATIO	ISSUED	11,529 05/29/25 11/25		0	45.00	0	45.00
PARTIES INVOLVED: GEN CONTRA GREEN PROPOWNER REINA								
APPLICATION TOTALS						45.00		45.00
66789	16,950	1015 DR. NIKHIL SH	JOHN BURKEY DRIVE AH		18-36-380-008			
PERMIT NUMBER	TYPE	STATUS	EST COST ISSUED EXPIR		PERMITS 05/01/25 - EST VALUE	- 05/31/25 FEES	PERMITS YEAR EST VALUE	TO DATE FEES
A20224771 DESC OF WORK:	PATIO	ISSUED	16,950 05/27/25 11/23		0	45.00	0	45.00
PAVER PATIO AND ( MATERIAL AS THE PARTIES INVOLVED: GEN CONTRA VIDAL PROPOWNER NIKHI	PATIO-L SHA SNOW SYSTE	APE SEATING						
APPLICATION TOTALS						45.00		45.00
66810	18,171		ISLE STREET V A/D V/PARZGNAT,A *		19-32-376-011			
PERMIT NUMBER A20224798 DESC OF WORK:	TYPE PATIO	STATUS ISSUED	EST COST ISSUED EXPIR 18,171 05/29/25 11/25	RES	PERMITS 05/01/25 - EST VALUE 0	- 05/31/25 FEES 45.00	PERMITS YEAR EST VALUE 0	TO DATE FEES 45.00

Report generated: 06/04/2025 11:50 User: hlee

Page



## **PERMITS ISSUED ANALYSIS**

REMOVE DECK REPLACE WITH CONCRETE PATIO

MAY 2025

DEPARTMENT: COMMUNITY DEVELOPMEN

PROJECT : PATIO DETAIL

PROJECT . PATTO							DETAIL
APPLICATION REF	EST COST	LOCATION OWNER		PARCEL CODE			
PARTIES INVOLVED GEN CONTRA MEGA PROPOWNER ELL	A PROS	V/PARZGNAT,A	\ *				
APPLICATION TOTALS					45.00		45.00
66813	6,500	350 WHITEH	IALL LANE	18-25-378-00	04		
		BRANDON PU	IMP				
				PERMITS 05/01/2		PERMITS YEA	R TO DATE
PERMIT NUMBER	TYPE	STATUS	EST COST ISSUED EXPIRES	EST VALUE	FEES	EST VALUE	FEES
A20224808 DESC OF WORK:	PATIO	ISSUED	6,500 05/30/25 11/26/25	0	45.00	0	45.00
	UC DATTO CTE	DC LEADING T	NTO RESIDENCE AND POUR				
NEW CONCRETE SI PARTIES INVOLVED		G CURRENT PA	1110				
GEN CONTRA BRAN							
PROPOWNER BRAN							
FROFOWNER BRAI	NDON FUME						
APPLICATION TOTALS					45.00		45.00
66820	10,000	514 SUMMIT	STREET	19-34-332-03	11		
		KARL ASEN					
				PERMITS 05/01/2		PERMITS YEA	
PERMIT NUMBER	TYPE	STATUS	EST COST ISSUED EXPIRES	EST VALUE	FEES	EST VALUE	FEES
A20224802	PATIO	ISSUED	10,000 05/29/25 11/25/25	0	45.00	0	45.00
DESC OF WORK:							
ADD PATIO IN BO	CKYARD OF HO	USE & ADD WA	LKWAY ON SIDE OF HOUSE				
PARTIES INVOLVED							
GEN CONTRA B KI		TE TNC					
PROPOWNER KARI		IL INC					
I KOI OWNER KARI	LAJLIN						
APPLICATION TOTALS					45.00		45.00
PROJECT TOTALS				0	1,125.00	0	1,125.00
					,	~	,

# Village of Algonquin

#### PERMITS ISSUED ANALYSIS

**MAY 2025** 

DEPARTMENT: COMMUNITY DEVELOPMEN
PROJECT : DRIVEWAY/ APPROACH DETAIL

APPLICATION REF FST\_COST LOCATION PARCEL CODE OWNER 3,975 11 SHADE TREE COURT 03-08-102-015 64723 QURESHI, NAEEM A & QUADRI, SAEED PERMITS 05/01/25 - 05/31/25 PERMITS YEAR TO DATE PERMIT NUMBER EST VALUE **TYPE STATUS** EST COST ISSUED EXPIRES **FEES EST VALUE FEES** DRIVE/ APP ISSUED 3,975 05/01/25 10/28/25 45.00 45.00 A20224487 DESC OF WORK: REMOVE & REPLACE DRIVEWAYS @ 3.5" DEPTH PER EXISTING LAYOUT INCLUDE COMMON AREA-NO CHANGE PARTIES INVOLVED: GEN CONTRA PENA GROUP INC PROPOWNER QURESHI, NAEEM A & QUADRI, SAEED 45.00 45.00 APPLICATION TOTALS 3,975 64724 13 SHADE TREE COURT 03-08-102-014 MANCINI. FRANK & MARILYNNE A PERMITS 05/01/25 -05/31/25 PERMITS YEAR TO DATE PERMIT NUMBER TYPE STATUS EST COST ISSUED EXPIRES EST VALUE **FEES EST VALUE** FEES A20224496 DRIVE/ APP ISSUED 3.975 05/01/25 10/28/25 45.00 45.00 DESC OF WORK: REMOVE & REPLACE DRIVEWAY @ 3.5" DEPTH PER EXISTING LAYOUT INCLUDE COMMON AREA. NO CHANGES PARTIES INVOLVED: GEN CONTRA PENA GROUP INC PROPOWNER MANCINI. FRANK & MARILYNNE A APPLICATION TOTALS 45.00 45.00 03-08-102-013 64725 3,975 15 SHADE TREE COURT TEADT, LINDA D PERMITS 05/01/25 - 05/31/25 PERMITS YEAR TO DATE EST COST ISSUED EXPIRES PERMIT NUMBER TYPF STATUS EST VALUE **FEES** EST VALUE FEES A20224497 DRIVE/ APP ISSUED 3,975 05/01/25 10/28/25 45.00 45.00 DESC OF WORK: REMOVE & REPLACE DRIVEWAY @ 3.5" DEPTH PER EXISTING LAYOUT NO CHANGES PARTIES INVOLVED: GEN CONTRA PENA GROUP INC PROPOWNER TEADT, LINDA D 45.00 APPLICATION TOTALS 45.00 17 SHADE TREE COURT 03-08-102-012 64726 3,975 SMIGLEE, MARY PERMITS 05/01/25 - 05/31/25 PERMITS YEAR TO DATE PERMIT NUMBER **STATUS** EST COST ISSUED EXPIRES **EST VALUE FEES EST VALUE** FEES A20224498 DRIVE/ APP ISSUED 3,975 05/01/25 10/28/25 0 45.00 0 45.00



## **PERMITS ISSUED ANALYSIS**

DESC OF WORK:

REMOVE AND REPLACE DRIVEWAYS @3.5" DEPTH PER EXISTING LAYOUT

INCLUDE COMMON AREA, NO CHANGES

DEPARTMENT: COMMUNITY DEVELOPMEN PROJECT : DRIVEWAY/ APPROACH

DETAIL

TROSECT : DRIVEWA	(I) AITROACH					DETAIL
APPLICATION REF	EST COST LOCATION OWNER		PARCEL CODE			
PARTIES INVOLVED: GEN CONTRA PENA PROPOWNER SMIC	A GROUP INC					
APPLICATION TOTALS				45.00		45.00
64728	3,975 19 SHADE	TREE COURT	03-08-102-011			
	BALE MICE	HAEL				
			PERMITS 05/01/25	- 05/31/25	PERMITS YEAR	TO DATE
PERMIT NUMBER	TYPE STATUS	EST COST ISSUED EXPIRES	EST VALUE	FEES	EST VALUE	FEES
A20224501 DESC OF WORK:	DRIVE/ APP ISSUED	3,975 05/01/25 10/28/25	0	45.00	0	45.00
REMOVE AND REPL		EPTH PER EXISTING LAYOUT				
INCLUDE COMMON PARTIES INVOLVED:	AREA, NO CHANGES					
GEN CONTRA PENA						
PROPOWNER BALE						
APPLICATION TOTALS				45.00		45.00
64777	2,000 2312 SANI	DY CREEK DRIVE	03-08-102-035	13.00		13.00
		DENIS W SHEILA J	05 00 101 055			
			PERMITS 05/01/25	- 05/31/25	PERMITS YEAR	TO DATE
PERMIT NUMBER	TYPE STATUS	EST COST ISSUED EXPIRES	EST VALUE	FEES	EST VALUE	FEES
A20224484	DRIVE/ APP ISSUED	2,000 05/07/25 11/03/25	0	45.00	0	45.00
DESC OF WORK:  REMOVE AND REPL	ACE DRIVEWAY @ 3 5" DI	EPTH PER EXISTING LAYOUT				
INCLUDE COMMON	AREA NO CHANGES	ETTITLE EXESTENCE EXTOST				
PARTIES INVOLVED: GEN CONTRA PENA						
	RBERG DENIS W SHEILA J					
				45.00		45.00
APPLICATION TOTALS 64778	1.890 2314 SANI	OV CREEK DRIVE	03-08-102-036	45.00		45.00
04778		HLEEN M DCLRN OF TRUST, TRU	03-08-102-036			
	,			05/24/25		
PERMIT NUMBER	TYPE STATUS	EST COST ISSUED EXPIRES	PERMITS 05/01/25 EST VALUE	- 05/31/25 FEES	PERMITS YEAR EST VALUE	TO DATE FEES
A20224486	DRIVE/ APP ISSUED	1,890 05/07/25 11/03/25	0	45.00	0	45.00
DESC OF WORK:	ACE DRIVENAY 6 2 EU S	EDTIL DED EXTERTING LAYOUT				
	ACE DRIVEWAY @ 3.5" DI AREA NO CHANGES	EPTH PER EXISTING LAYOUT				
PARTIES INVOLVED:						


MAY 2025

Report generated: 06/04/2025 11:50 User: hlee Program ID: pipiarpt

GEN CONTRA PENA GROUP INC

PROPOWNER NEE, KATHLEEN M DCLRN OF TRUST, TRU

Page




## **PERMITS ISSUED ANALYSIS**

**APPLICATION TOTALS** 45.00 45.00 MAY 2025

DEPARTMENT: COMMUNITY DEVELOPMEN

PROJECT : DRIVEWAY/ APPI	ROACH						DETAIL
APPLICATION REF EST	COST LOCATION OWNER			PARCEL CODE			
64779	3,685 2316 SANDY	CREEK DRIVE		03-08-102-037			
	BATES, JEF	FREY H & JULIE					
				PERMITS 05/01/25	- 05/31/25	PERMITS YE	AR TO DATE
PERMIT NUMBER TYPE		EST COST ISSUED	EXPIRES	EST VALUE	FEES	EST VALUE	FEES
A20224489 DRIN	VE/ APP ISSUED	3,685 05/07/2	5 11/03/25	0	45.00	0	45.00
REMOVE AND REPLACE DR: INCLUDE COMMON AREA NO PARTIES INVOLVED: GEN CONTRA PENA GROUP PROPOWNER BATES, JEF	O CHANGES INC	TH PER EXISTING L	AYOUT				
APPLICATION TOTALS					45.00		45.00
	4,150 2322 SANDY	CREEK DRIVE		03-08-102-048	43.00		43.00
		NNIS & PHYLLIS					
				PERMITS 05/01/25	- 05/31/25	PERMITS YE	AR TO DATE
PERMIT NUMBER TYP		EST COST ISSUED		EST VALUE	FEES	EST VALUE	FEES
A20224492 DRIV	VE/ APP ISSUED	4,150 05/07/2	5 11/03/25	0	45.00	0	45.00
REMOVE AND REPLACE DR. INCLUDE COMMON AREA NO PARTIES INVOLVED: GEN CONTRA PENA GROUP PROPOWNER BROWNE, DE	O CHANGES	TH PER EXISTING L	AYOUT				
APPLICATION TOTALS					45.00		45.00
64781		CREEK DRIVE RENE C & ABIGAIL		03-08-102-062			
	MARTINEZ,	KENE C & ABIGAIL					
PERMIT NUMBER TYP	CTATUS	EST COST TSSUED	EXPIRES	PERMITS 05/01/25		PERMITS YEA	
	STATUS VE/ APP ISSUED	4,915 05/07/2		EST VALUE 0	FEES 45.00	EST VALUE 0	FEES 45.00
DESC OF WORK:  REMOVE AND REPLACE DRI INCLUDE COMMON AREA NO PARTIES INVOLVED:  GEN CONTRA PENA GROUP PROPOWNER MARTINEZ, I	IVEWAY @ 3.5" DEF D CHANGES INC						
APPLICATION TOTALS					45.00		45.00
64782	1,815 2320 SANDY			03-08-102-047			
	GROSSO, GI	OVANNY & GLORIA I					
PERMIT NUMBER TYP	E STATUS	EST COST ISSUED	EXPIRES	PERMITS 05/01/25 EST VALUE	- 05/31/25 FEES	PERMITS YEA EST VALUE	AR TO DATE FEES

Report generated: 06/04/2025 11:50 User: hlee Program ID: pipiarpt



PERMITS ISSUED ANALYSIS

A20224491 DRIVE/ APP ISSUED 1,815 05/07/25 11/03/25 0 45.00 0 45.00

MAY 2025

DEPARTMENT: COMMUNITY DEVELOPMEN
PROJECT : DRIVEWAY/ APPROACH DETAIL

APPLICATION REF EST COST LOCATION PARCEL CODE

OWNER

DESC OF WORK:
REMOVE AND REPLACE DRIVEWAY @ 3.5" DEPTH PER EXISTING LAYOUT

INCLUDE COMMON AREA NO CHANGES

PARTIES INVOLVED:

GEN CONTRA PENA GROUP INC

PROPOWNER GROSSO, GIOVANNY & GLORIA I

APPLICATION TOTALS 45.00 45.00

64783 2,270 2315 SANDY CREEK DRIVE 03-08-102-064

WRIGHT JOANEE

PERMIT NUMBER TYPE STATUS EST COST ISSUED EXPIRES EST VALUE FEES EST VALUE FEES A20224488 DRIVE/ APP ISSUED 2,270 05/07/25 11/03/25 0 45.00 0 45.00

DESC OF WORK:

REMOVE AND REPLACE DRIVEWAY @ 3.5" DEPTH PER EXISTING LAYOUT

INCLUDE COMMON AREA NO CHANGES

PARTIES INVOLVED:

GEN CONTRA PENA GROUP INC PROPOWNER WRIGHT JOANEE

APPLICATION TOTALS 45.00 45.00

66434 6,300 2010 CLEMATIS DRIVE 19-35-205-024

ANGELA ROBINSON

PERMIT NUMBER TYPE STATUS EST COST ISSUED EXPIRES EST VALUE FEES EST VALUE FEES A20224772 DRIVE/ APP ISSUED 6.300 05/27/25 11/23/25 0 45.00 0 45.00

DESC OF WORK:

REPLACE DRIVEWAY AND WRAP AROUND GARAGE. UNDERGROUND

GUTTER RUNNING UNDER PART OF DRIVEWAY

PARTIES INVOLVED:

GEN CONTRA DE LA ROSA PAVING & SEALCOATING

PROPOWNER ANGELA ROBINSON

APPLICATION TOTALS 45.00 45.00

66522 3,288 4651 WHITEHALL COURT 18-26-426-024

JASON ROJEK

PERMITS 05/01/25 - 05/31/25 PERMITS YEAR TO DATE
PERMIT NUMBER TYPE STATUS EST COST ISSUED EXPIRES EST VALUE FEES EST VALUE FEES
A20224428 DRIVE/ APP ISSUED 3,288 05/01/25 10/28/25 0 45.00 0 45.00

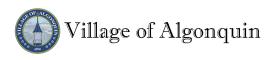
DESC OF WORK:

REPLACE ASPHALT DRIVEWAY BASE 6"-8" PER CODE

PARTIES INVOLVED:

GEN CONTRA PARISI PAVING & SEALING

PROPOWNER JASON ROJEK



#### PERMITS ISSUED ANALYSIS

APPLICATION TOTALS 45.00 45.00 MAY 2025

DEPARTMENT: COMMUNITY DEVELOPMEN PROJECT : DRIVEWAY/ APPROACH

DETAIL

APPLICATION REF	EST COST	LOCATION OWNER	PARCEL CODE
66572	3,400	471 DIAMONDBACK WAY	03-02-104-035
		JAMES B RADER	

PERMITS 05/01/25 - 05/31/25 PERMITS YEAR TO DATE PERMIT NUMBER TYPE **STATUS** EST COST ISSUED EXPIRES EST VALUE **FEES EST VALUE FEES** 45.00 A20224438 3.400 05/02/25 10/29/25 DRIVE/ APP ISSUED 45.00 DESC OF WORK:

ASPHALT DRIVEWAY REPLACEMENT-576 SO FT. NO CHANGES

PARTIES INVOLVED:

GEN CONTRA KAPLAN PAVING. LLC PROPOWNER JAMES B RADER

45.00 APPLICATION TOTALS 45.00

66582 1326 NORTH HARRISON STREET 3,630 19-26-301-002 MARK JULIANO

PERMITS 05/01/25 - 05/31/25 PERMITS YEAR TO DATE EST COST ISSUED EXPIRES PERMIT NUMBER TYPE **STATUS EST VALUE EST VALUE FEES** FEES 90.00 DRIVE/ APP ISSUED A20224674 3,630 05/15/25 11/11/25 90.00 DESC OF WORK: REMOVE AND REPLACE EXISTING ASPHALT DRIVEWAY

INSTALL CONCRETE TO GARAGE FLOOR PARTIES INVOLVED: GEN CONTRA SANDMANS PAVING AND SEALCOATING PROPOWNER MARK JULIANO

90.00 90.00 APPLICATION TOTALS

66583 6.500 1265 OLD MILL LANE 19-35-152-007 ZORNOW SCOTT L


PERMITS 05/01/25 - 05/31/25 PERMITS YEAR TO DATE PERMIT NUMBER **TYPE** EST COST ISSUED EXPIRES EST VALUE **EST VALUE FEES** STATUS FEES 6,500 05/01/25 10/28/25 A20224432 WALKWAY ISSUED 45.00 0 45.00 DESC OF WORK:

REPLACE ASPHALT DRIVEWAY & FRONT STOOP WALKWAY

PARTIES INVOLVED:

GEN CONTRA RICHARD WEST RIVER CONCRETE GEN CONTRA PARISI PAVING & SEALING PROPOWNER ZORNOW SCOTT L

APPLICATION TOTALS 45.00 45.00 66584 1251 YOSEMITE PARKWAY 19-35-429-010 CINDY REBOLETTI



#### PERMITS ISSUED ANALYSIS

PERMITS 05/01/25 - 05/31/25	PERMITS YEAR TO DATE	
PERIVITIO 00/01/20 - 00/01/20	PERIVITO TEAR TO DAT	

PERMIT NUMBER TYPE STATUS EST COST ISSUED EXPIRES EST VALUE FEES EST VALUE FEES MAY 2025

DEPARTMENT: COMMUNITY DEVELOPMEN

PROJECT : DRIVEWAY/ APPROACH DETATI

APPLICATION REF EST COST LOCATION PARCEL CODE OWNER A20224464 45.00 DRIVE/ APP ISSUED 3,000 05/05/25 11/01/25 0 45.00

DESC OF WORK:

DRIVEWAY EXTENSION ALONG GARAGE TO GATED FENCE LINE APRX. 52' LONG X 7' WIDE

PARTIES INVOLVED:

GEN CONTRA SANDMANS PAVING AND SEALCOATING

PROPOWNER CINDY REBOLETTI

APPLICATION TOTALS 45.00 45.00

66608 4.800 1500 SEMINOLE ROAD 19-26-156-014

JAMES KOSEK

PERMITS 05/01/25 - 05/31/25 PERMITS YEAR TO DATE PERMIT NUMBER STATUS EST COST ISSUED EXPIRES EST VALUE **FEES EST VALUE FEES** 45.00 A20224463 DRIVE/ APP ISSUED 4,800 05/05/25 11/01/25 45.00

DESC OF WORK:

REPLACE ASPHALT DRIVEWAY; SAME FOR SAME NO CHANGE IN SIZE

PARTIES INVOLVED:

GEN CONTRA PARISI PAVING & SEALING

PROPOWNER JAMES KOSEK

APPLICATION TOTALS 45.00 45.00

66624 4.200 2324 SANDY CREEK DRIVE 03-08-102-049

RIM, DAVID & MARIA K

PERMITS 05/01/25 - 05/31/25 PERMITS YEAR TO DATE PERMIT NUMBER **STATUS** EST COST ISSUED EXPIRES EST VALUE FEES **EST VALUE FEES** A20224493 DRIVE/ APP ISSUED 4,200 05/07/25 11/03/25 45.00 45.00

DESC OF WORK:

REMOVE AND REPLACE DRIVEWAYS

PARTTES INVOLVED:

GEN CONTRA PENA GROUP INC

PROPOWNER RIM. DAVID & MARIA K

45.00 45.00 APPLICATION TOTALS

66625 2328 SANDY CREEK DRIVE 03-08-102-025

GARCIA, STEIN & APRIL

PERMITS 05/01/25 - 05/31/25 PERMITS YEAR TO DATE FEES PERMIT NUMBER EST COST ISSUED EXPIRES EST VALUE **FEES EST VALUE** STATUS 3,775 05/07/25 11/03/25 A20224494 45.00 45.00 DRIVE/ APP ISSUED

DESC OF WORK:

REMOVE AND REPLACE DRIVEWAYS

PARTIES INVOLVED:

Report generated: 06/04/2025 11:50 h1ee Program ID: pipiarpt



## **PERMITS ISSUED ANALYSIS**

**GEN CONTRA PENA GROUP INC** 

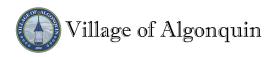
MAY 2025

DEPARTMENT: COMMUNITY DEVELOPMEN	
PROJECT : DRIVEWAY/ APPROACH	DETAIL

	,							<del>-</del>
APPLICATION REF		WNER			PARCEL CODE			
PROPOWNER GARCI	A, STEIN & AP	RIL						
APPLICATION TOTALS	2 775 2	220 CANDY	CDEEK DDIVE		02 08 102 026	45.00		45.00
66626		NEIP, KAR	CREEK DRIVE EN D		03-08-102-026			
					PERMITS 05/01/25		PERMITS YEAR	
PERMIT NUMBER A20224495 DESC OF WORK: REMOVE AND REPLA	DRIVE/ APP	STATUS ISSUED	3,775 05/07/25	EXPIRES 11/03/25	EST VALUE 0	FEES 45.00	EST VALUE 0	FEES 45.00
PARTIES INVOLVED: GEN CONTRA PENA PROPOWNER KNEIP								
APPLICATION TOTALS						45.00		45.00
66627			CREEK DRIVE		03-08-102-027			
	S	LONCEN, J	ULIE K					
DEDMIT NUMBER	T/05	CTATUS	EST COST TSSUED	EVELEC	PERMITS 05/01/25		PERMITS YEAR	
PERMIT NUMBER A20224499 DESC OF WORK: REMOVE AND REPLA	DRIVE/ APP	STATUS ISSUED	4,100 05/07/25		EST VALUE 0	FEES 45.00	EST VALUE 0	FEES 45.00
PARTIES INVOLVED: GEN CONTRA PENA PROPOWNER SLONC								
APPLICATION TOTALS						45.00		45.00
66628		334 SANDY UN HANLOO	CREEK DRIVE		03-08-102-028			
						05 /21 /25		
PERMIT NUMBER	TYPE	STATUS	EST COST ISSUED	EXPIRES	PERMITS 05/01/25 EST VALUE	- 05/31/25 FEES	PERMITS YEAR EST VALUE	R TO DATE FEES
A20224500 DESC OF WORK:	DRIVE/ APP	ISSUED	4,100 05/07/25	11/03/25	0	45.00	0	45.00
REMOVE AND REPLA	CE DRIVEWAY	(INCLUDES	COMMON AREA)					
PARTIES INVOLVED: GEN CONTRA PENA PROPOWNER YUN H								
APPLICATION TOTALS						45.00		45.00
66631		333 SANDY IRAGUSA,	CREEK DRIVE		03-08-102-066			
		•						


Report generated: 06/04/2025 11:50 User: hlee

Page



## **PERMITS ISSUED ANALYSIS**

PERMIT NUMBER	TYPE	STATUS	EST COST ISSUED	EXPIRES	PERMITS 05/01/25 · EST VALUE	- 05/31/25 FEES	PERMITS YEAR EST VALUE	TO DATE FEES
DEPARTMENT: COMMUNIT PROJECT : DRIVEWAY		N		MAY 2025				DETAIL
APPLICATION REF	EST COST				PARCEL CODE			
A20224502 DESC OF WORK: REMOVE AND REPLA	DRIVE/ AP CE DRIVEWAY		2,930 05/07/2	25 11/03/25	0	45.00	0	45.00
PARTIES INVOLVED: GEN CONTRA PENA PROPOWNER SIRAG								
APPLICATION TOTALS						45.00		45.00
66632	1,700		Y CREEK DRIVE OEL C & NANCY J		03-08-102-052			
PERMIT NUMBER	TYPE	STATUS	EST COST ISSUED	EXPIRES	PERMITS 05/01/25 - EST VALUE	- 05/31/25 FEES	PERMITS YEAR EST VALUE	TO DATE FEES
A20224503 DESC OF WORK: REMOVE AND REPLA	DRIVE/ AP		1,700 05/07/2	25 11/03/25	0	45.00	0	45.00
PARTIES INVOLVED: GEN CONTRA PENA PROPOWNER ARNIE		NANCY J						
APPLICATION TOTALS						45.00		45.00
66633	1,600	OESTREICH	Y CREEK DRIVE , KARL		03-08-102-051			
PERMIT NUMBER	TYPE	STATUS	EST COST ISSUED	EXPIRES	PERMITS 05/01/25 - EST VALUE	- 05/31/25 FEES	PERMITS YEAR EST VALUE	TO DATE FEES
A20224504 DESC OF WORK: REMOVE AND REPLA	DRIVE/ AP CE DRIVEWAY		1,600 05/07/2		0	45.00	0	45.00
PARTIES INVOLVED: GEN CONTRA PENA PROPOWNER OESTR								
APPLICATION TOTALS						45.00		45.00
66643	13,615	9 SHADE T GRIFFEY,			03-08-102-016			
DEDMIT NUMBER	TVDE	STATUS	EST COST ISSUED	EVDIBEC	PERMITS 05/01/25		PERMITS YEAR	
PERMIT NUMBER A20224483 DESC OF WORK: REMOVE AND REPLA	TYPE DRIVE/ AP CE DRIVEWAY		EST COST ISSUED 13,615 05/01/2	EXPIRES 25 10/28/25	EST VALUE 0	FEES 45.00	EST VALUE 0	FEES 45.00



## **PERMITS ISSUED ANALYSIS**

PARTIES INVOLVED:

MAY 2025

DEPARTMENT: COMMUNITY DEVELOPMEN
PROJECT : DRIVEWAY/ APPROACH DETAIL

PROJECT : DRIVEWAY/ APPROACH				DETAIL
APPLICATION REF EST COST LOCATION OWNER	PARCEL CODE			
GEN CONTRA PENA GROUP INC PROPOWNER GRIFFEY, PAMELA J				
APPLICATION TOTALS		45.00		45.00
66650 13,615 10 SHADE TREE COURT TSAY MARYAM	03-08-102-019			
PERMIT NUMBER TYPE STATUS EST COST ISSUED EXPIRES	PERMITS 05/01/25 - EST VALUE	05/31/25 FEES	PERMITS YEA	
PERMIT NUMBER TYPE STATUS EST COST ISSUED EXPIRES A20224485 DRIVE/ APP ISSUED 13,615 05/01/25 10/28/25 DESC OF WORK: DRIVEWAY REPLACEMENT	EST VALUE 0	45.00	EST VALUE 0	FEES 45.00
PARTIES INVOLVED: GEN CONTRA PENA GROUP INC PROPOWNER TSAY MARYAM				
APPLICATION TOTALS		45.00		45.00
66654 13,615 12 SHADE TREE COURT ROMER MICHAEL T MARGARET A	03-08-102-018			
PERMIT NUMBER TYPE STATUS EST COST ISSUED EXPIRES	PERMITS 05/01/25 - EST VALUE	05/31/25 FEES	PERMITS YEA EST VALUE	R TO DATE FEES
A20224490 DRIVE/ APP ISSUED 13,615 05/01/25 10/28/25 DESC OF WORK: REMOVE AND REPLACE DRIVEWAY	0	45.00	0	45.00
PARTIES INVOLVED: GEN CONTRA PENA GROUP INC PROPOWNER ROMER MICHAEL T MARGARET A				
APPLICATION TOTALS		45.00		45.00
66671 4,800 621 SARATOGA CIRCLE  QUACH, SON H KRYSTLE T	19-31-103-007			
PERMIT NUMBER TYPE STATUS EST COST ISSUED EXPIRES	PERMITS 05/01/25 - EST VALUE	05/31/25 FEES	PERMITS YEA EST VALUE	R TO DATE FEES
A20224542 DRIVE/ APP ISSUED 4,800 05/08/25 11/04/25 DESC OF WORK: REMOVE AND REPLACE DRIVEWAY 6" OF CRUSHED STONE, EXTENSION AT 45 DEGREE ANGLE PARTIES INVOLVED:	0	45.00	EST VALUE 0	45.00
GEN CONTRA DE LA ROSA PAVING & SEALCOATING PROPOWNER QUACH, SON H KRYSTLE T				
APPLICATION TOTALS		45.00		45.00
66675 3,765 1921 CLOVERDALE LANE	03-05-204-003			

Report generated: 06/04/2025 11:50 User: hlee Program ID: pipiarpt Page




## **PERMITS ISSUED ANALYSIS**

YURIY NYDZA

PERMIT NUMBER	TYPE	STATUS	EST COST ISSUED	EXPIRES	PERMITS 05/01/25 EST VALUE	- 05/31/25 FEES	PERMITS YEAR EST VALUE	R TO DATE FEES
DEPARTMENT: COMMUNITY PROJECT : DRIVEWAY/		N		MAY 2025				DETAIL
APPLICATION REF	EST COST	LOCATION OWNER			PARCEL CODE			
A20224684 DESC OF WORK: REMOVE AND REPLAC	DRIVE/ AP CE ASPHALT	P ISSUED	3,765 05/16/2 AME FOR SAME	5 11/12/25	0	45.00	0	45.00
PARTIES INVOLVED: GEN CONTRA SANTOR PROPOWNER YURIY		TION						
APPLICATION TOTALS						45.00		45.00
66677	3,500	7 SHEFFIEI ZIELINSKI			03-05-453-005			
PERMIT NUMBER	TYPE	STATUS	EST COST ISSUED	EXPIRES	PERMITS 05/01/25 EST VALUE	- 05/31/25 FEES	PERMITS YEAR EST VALUE	R TO DATE FEES
A20224545 DESC OF WORK: REMOVE AND REPLAC	DRIVE/ AP CE ASPHALT		3,500 05/08/2	5 11/04/25	0	45.00	0	45.00
PARTIES INVOLVED: GEN CONTRA PARISI PROPOWNER ZIELIN								
APPLICATION TOTALS						45.00		45.00
66696	3,588		ER HILL DRIVE FFREY E JOYCE C		18-25-353-007			
PERMIT NUMBER	TYPE	STATUS	EST COST ISSUED	EXPIRES	PERMITS 05/01/25 EST VALUE	FEES	PERMITS YEAR EST VALUE	FEES
A20224683  DESC OF WORK:  REPLACE EXISTING	DRIVE/ AP		3,588 05/16/2 ME	5 11/12/25	0	45.00	0	45.00
PARTIES INVOLVED: GEN CONTRA PARISI PROPOWNER COHEN,								
APPLICATION TOTALS						45.00		45.00
66714	6,929	HOGLE, J	S CREEK LANE L C A TRS		19-31-176-007			
PERMIT NUMBER	TYPE	STATUS	EST COST ISSUED	EXPIRES	PERMITS 05/01/25 EST VALUE	FEES	PERMITS YEAR EST VALUE	FEES
A20224563  DESC OF WORK:  REMOVE AND REPLACE	DRIVE/ AP CE ASPHALT		6,929 05/12/2	5 11/08/25	0	45.00	0	45.00

Report generated: 06/04/2025 11:50 User: hlee Program ID: pipiarpt

Page



## **PERMITS ISSUED ANALYSIS**

EXTENDING 1 FOOT ON A 45 DEGREE ANGLE

MAY 2025

	DEVELOPMEN	
PROJECT : DRIVEWAY/	APPROACH	DETAIL

	/ APPROACH					DETAIL
APPLICATION REF	EST COST LOCATION OWNER		PARCEL CODE			
PARTIES INVOLVED: GEN CONTRA WOODS PROPOWNER HOGLE	TOCK PAVING SERVICE , J L C A TRS					
APPLICATION TOTALS				45.00		45.00
66717	3,600 731 TERRA PRESTER L	CE DRIVE AWRENCE E MARY C	19-33-176-01	0		
DEDMIT NUMBER	TVDE STATUS	FOT COST TOSHED EXPINES	PERMITS 05/01/2		PERMITS YEAR	
PERMIT NUMBER A20224573	TYPE STATUS DRIVE/ APP ISSUED	EST COST ISSUED EXPIRES 3,600 05/12/25 11/08/25	EST VALUE 0	FEES 45.00	EST VALUE 0	FEES 45.00
DESC OF WORK: TEAR OUT AND REP REPLACE SAME FOR	LACE DRIVEWAY NO CHAN	GE IN SIZE				
PARTIES INVOLVED:	ER PAVING OF NORTHERN	THE THOTS THE				
	ER LAWRENCE E MARY C	ILLINOIS INC				
APPLICATION TOTALS				45.00		45.00
66726	4,088 370 COUNT	RY LANE LENN J SUSAN A	19-28-377-05	6		
	TARTER, G	LENN J SUSAN A				
						TO BATE
DEBMIT NUMBER	TVDE STATUS	EST COST ISSUED EVETRES	PERMITS 05/01/2		PERMITS YEAR	
PERMIT NUMBER A20224588	TYPE STATUS DRIVE/ APP ISSUED	EST COST ISSUED EXPIRES 4,088 05/13/25 11/09/25	PERMITS 05/01/2 EST VALUE 0	5 - 05/31/25 FEES 45.00	PERMITS YEAR EST VALUE 0	FEES 45.00
A20224588 DESC OF WORK:	DRIVE/ APP ISSUED	4,088 05/13/25 11/09/25	EST VALUE	FEES	EST VALUE	FEES
A20224588 DESC OF WORK: REPLACE DRIVEWAY TOTAL WIDTH 21FT	DRIVE/ APP ISSUED  EXTEND 2.5 FEET ON E	4,088 05/13/25 11/09/25	EST VALUE	FEES	EST VALUE	FEES
A20224588  DESC OF WORK:  REPLACE DRIVEWAY  TOTAL WIDTH 21FT  PARTIES INVOLVED:  GEN CONTRA PARIS	DRIVE/ APP ISSUED EXTEND 2.5 FEET ON E I PAVING & SEALING	4,088 05/13/25 11/09/25	EST VALUE	FEES	EST VALUE	FEES
A20224588  DESC OF WORK:  REPLACE DRIVEWAY  TOTAL WIDTH 21FT  PARTIES INVOLVED:  GEN CONTRA PARIS	DRIVE/ APP ISSUED EXTEND 2.5 FEET ON E	4,088 05/13/25 11/09/25	EST VALUE	FEES	EST VALUE	FEES
A20224588 DESC OF WORK: REPLACE DRIVEWAY TOTAL WIDTH 21FT PARTIES INVOLVED: GEN CONTRA PARIS PROPOWNER TARTE APPLICATION TOTALS	DRIVE/ APP ISSUED EXTEND 2.5 FEET ON E I PAVING & SEALING R, GLENN J SUSAN A	4,088 05/13/25 11/09/25 ACH SIDE	EST VALUE 0	FEES 45.00	EST VALUE	FEES
A20224588  DESC OF WORK:  REPLACE DRIVEWAY  TOTAL WIDTH 21FT  PARTIES INVOLVED:  GEN CONTRA PARIS  PROPOWNER TARTE	DRIVE/ APP ISSUED EXTEND 2.5 FEET ON E I PAVING & SEALING R, GLENN J SUSAN A  2,000 301 CIRCL	4,088 05/13/25 11/09/25 ACH SIDE E DRIVE	EST VALUE	FEES 45.00	EST VALUE	FEES 45.00
A20224588 DESC OF WORK: REPLACE DRIVEWAY TOTAL WIDTH 21FT PARTIES INVOLVED: GEN CONTRA PARIS PROPOWNER TARTE APPLICATION TOTALS	DRIVE/ APP ISSUED EXTEND 2.5 FEET ON E I PAVING & SEALING R, GLENN J SUSAN A	4,088 05/13/25 11/09/25 ACH SIDE E DRIVE	EST VALUE 0	45.00 45.00	EST VALUE 0	FEES 45.00
A20224588 DESC OF WORK: REPLACE DRIVEWAY TOTAL WIDTH 21FT PARTIES INVOLVED: GEN CONTRA PARIS PROPOWNER TARTE APPLICATION TOTALS	DRIVE/ APP ISSUED EXTEND 2.5 FEET ON E I PAVING & SEALING R, GLENN J SUSAN A  2,000 301 CIRCL	4,088 05/13/25 11/09/25 ACH SIDE E DRIVE	EST VALUE 0	45.00 45.00	EST VALUE	FEES 45.00
A20224588 DESC OF WORK: REPLACE DRIVEWAY TOTAL WIDTH 21FT PARTIES INVOLVED: GEN CONTRA PARIS PROPOWNER TARTE APPLICATION TOTALS 66733  PERMIT NUMBER A20224648	DRIVE/ APP ISSUED  EXTEND 2.5 FEET ON E  I PAVING & SEALING R, GLENN J SUSAN A  2,000 301 CIRCL VANESSA G	4,088 05/13/25 11/09/25 ACH SIDE  E DRIVE OMEZ	EST VALUE 0 19-33-226-01 PERMITS 05/01/2	FEES 45.00 45.00 6	EST VALUE 0	45.00 45.00
A20224588 DESC OF WORK: REPLACE DRIVEWAY TOTAL WIDTH 21FT PARTIES INVOLVED: GEN CONTRA PARIS PROPOWNER TARTE  APPLICATION TOTALS 66733  PERMIT NUMBER A20224648 DESC OF WORK: REPLACE DRIVEWAY	DRIVE/ APP ISSUED  EXTEND 2.5 FEET ON E  I PAVING & SEALING R, GLENN J SUSAN A  2,000 301 CIRCL VANESSA G  TYPE STATUS DRIVE/ APP ISSUED  WITH CONCRETE	4,088 05/13/25 11/09/25  ACH SIDE  E DRIVE OMEZ  EST COST ISSUED EXPIRES 2,000 05/14/25 11/10/25	EST VALUE 0 19-33-226-01 PERMITS 05/01/2 EST VALUE	FEES 45.00 45.00 6 5 - 05/31/25 FEES	EST VALUE  0  PERMITS YEAR EST VALUE	45.00  TO DATE FEES
A20224588 DESC OF WORK: REPLACE DRIVEWAY TOTAL WIDTH 21FT PARTIES INVOLVED: GEN CONTRA PARIS PROPOWNER TARTE  APPLICATION TOTALS 66733  PERMIT NUMBER A20224648 DESC OF WORK: REPLACE DRIVEWAY	DRIVE/ APP ISSUED EXTEND 2.5 FEET ON E I PAVING & SEALING R, GLENN J SUSAN A  2,000 301 CIRCL VANESSA G  TYPE STATUS DRIVE/ APP ISSUED	4,088 05/13/25 11/09/25  ACH SIDE  E DRIVE OMEZ  EST COST ISSUED EXPIRES 2,000 05/14/25 11/10/25	EST VALUE 0 19-33-226-01 PERMITS 05/01/2 EST VALUE	FEES 45.00 45.00 6 5 - 05/31/25 FEES	EST VALUE  0  PERMITS YEAR EST VALUE	45.00  TO DATE FEES
A20224588 DESC OF WORK: REPLACE DRIVEWAY TOTAL WIDTH 21FT PARTIES INVOLVED: GEN CONTRA PARIS PROPOWNER TARTE  APPLICATION TOTALS 66733  PERMIT NUMBER A20224648 DESC OF WORK: REPLACE DRIVEWAY 4"OF STONE, 6"CO PARTIES INVOLVED: GEN CONTRA VANES	DRIVE/ APP ISSUED EXTEND 2.5 FEET ON E  I PAVING & SEALING R, GLENN J SUSAN A  2,000 301 CIRCL VANESSA G  TYPE STATUS DRIVE/ APP ISSUED  WITH CONCRETE NCRETE, LIKE FOR LIKE SA GOMEZ	4,088 05/13/25 11/09/25  ACH SIDE  E DRIVE OMEZ  EST COST ISSUED EXPIRES 2,000 05/14/25 11/10/25	EST VALUE 0 19-33-226-01 PERMITS 05/01/2 EST VALUE	FEES 45.00 45.00 6 5 - 05/31/25 FEES	EST VALUE  0  PERMITS YEAR EST VALUE	45.00  TO DATE FEES
A20224588 DESC OF WORK: REPLACE DRIVEWAY TOTAL WIDTH 21FT PARTIES INVOLVED: GEN CONTRA PARIS PROPOWNER TARTE  APPLICATION TOTALS 66733  PERMIT NUMBER A20224648 DESC OF WORK: REPLACE DRIVEWAY 4"OF STONE, 6"CO PARTIES INVOLVED:	DRIVE/ APP ISSUED EXTEND 2.5 FEET ON E  I PAVING & SEALING R, GLENN J SUSAN A  2,000 301 CIRCL VANESSA G  TYPE STATUS DRIVE/ APP ISSUED  WITH CONCRETE NCRETE, LIKE FOR LIKE SA GOMEZ	4,088 05/13/25 11/09/25  ACH SIDE  E DRIVE OMEZ  EST COST ISSUED EXPIRES 2,000 05/14/25 11/10/25	EST VALUE 0 19-33-226-01 PERMITS 05/01/2 EST VALUE	FEES 45.00 45.00 6 5 - 05/31/25 FEES	EST VALUE  0  PERMITS YEAR EST VALUE	45.00  TO DATE FEES

Report generated: 06/04/2025 11:50 User: hlee Program ID: pipiarpt Page



## **PERMITS ISSUED ANALYSIS**

66776 5,700 615 RED COACH LANE

DON KIM

19-35-104-009

						05 /04 /05		
PERMIT NUMBER	TYPE	STATUS	EST COST ISSUED	EXPIRES MAY 2025	PERMITS 05/01/25 EST VALUE	- 05/31/25 FEES	PERMITS YEA EST VALUE	R TO DATE FEES
DEPARTMENT: COMMUNIT PROJECT : DRIVEWAY				MAT 2023				DETAIL
APPLICATION REF	EST COST	LOCATION OWNER			PARCEL CODE			
A20224768  DESC OF WORK:  EXTEND DRIVEWAY  SEE NOTES ON 45  PARTIES INVOLVED:  GEN CONTRA CAVAZ  PROPOWNER DON 6	TO LEFT OF DEG ANGLE	PP ISSUED	5,700 05/23/2 RIVEWAY	25 11/19/25	0	45.00	0	45.00
APPLICATION TOTALS	2 700				40.22.22	45.00		45.00
66787	3,700		NG BROOK LANE RANK THERESA R		19-32-227-003			
					PERMITS 05/01/25	- 05/31/25	PERMITS YEA	R TO DATE
PERMIT NUMBER A20224819 DESC OF WORK: REMOVE EXISTING	,	STATUS PP ISSUED	EST COST ISSUED 3,700 05/30/2 REPLACE	EXPIRES 25 11/26/25	EST VALUE 0	FEES 45.00	EST VALUE 0	FEES 45.00
PARTIES INVOLVED: GEN CONTRA PARIS PROPOWNER PIEKA								
APPLICATION TOTALS						45.00		45.00
66809	5,500		N DRIVE NTRERAS PORCAYO		19-34-478-012			
PERMIT NUMBER A20224797 DESC OF WORK: REPLACE ASHALT E 45 DEGREE ANGLE PARTIES INVOLVED: GEN CONTRA BLACK PROPOWNER BENIT	PRIVEWAY WI E STONE ASPH	ALT PAVING	EST COST ISSUED 5,500 05/29/2 ON THE LEFT ON A	EXPIRES 25 11/25/25	PERMITS 05/01/25 EST VALUE 0	- 05/31/25 FEES 45.00	PERMITS YEA EST VALUE 0	R TO DATE FEES 45.00
APPLICATION TOTALS PROJECT TOTALS					0	45.00 1,890.00	0	45.00 1,890.00



#### PERMITS ISSUED ANALYSIS

**MAY 2025** 

DEPARTMENT: COMMUNITY DEVELOPMEN

PROJECT : WALKWAY DETAIL

APPLICATION REF EST COST LOCATION PARCEL CODE

OWNER

66604 6,980 650 CLOVER DRIVE 18-36-176-006

MATTHEW GALLANT

PERMITS 05/01/25 - 05/31/25 PERMITS YEAR TO DATE PERMIT NUMBER **TYPE** EST COST ISSUED EXPIRES EST VALUE FEES **STATUS FEES EST VALUE** 6,980 05/16/25 11/12/25 45.00 45.00 A20224676 WALKWAY ISSUED

DESC OF WORK:

WALKWAY INSTALLATION-104'X3

1" OF CA16 INSTEAD OF SAND -SEE TEXT

PARTIES INVOLVED:

GEN CONTRA ESPINOZA TWIN BROTHERS INC

PROPOWNER MATTHEW GALLANT

APPLICATION TOTALS 45.00 45.00

66635 3,600 314 LAKE GILLILAN WAY 03-02-126-063 SCORZO. SUSAN M

PERMITS 05/01/25 -05/31/25 PERMITS YEAR TO DATE PERMIT NUMBER TYPE STATUS EST COST ISSUED EXPIRES EST VALUE FEES **EST VALUE** FEES 3,600 05/09/25 11/05/25 A20224550 PATIO ISSUED 45.00 45.00 A20224584 WALKWAY **ISSUED** 3,600 05/09/25 11/05/25 0 45.00 0 45.00 DESC OF WORK:

REMOVE AND REPLACE CONCRETE ENTRANCE 3'X12 REMOVE AND REPLACE EXISTING PATIO 8'X10"

PARTIES INVOLVED:

GEN CONTRA BMS GROUP PROPOWNER SCORZO, SUSAN M

APPLICATION TOTALS 90.00 90.00

66827 2,500 1181 STONEGATE ROAD 19-32-179-009

WENG CHRISTOPHER A

PERMITS 05/01/25 - 05/31/25 PERMITS YEAR TO DATE FEES PERMIT NUMBER **TYPE STATUS** EST COST ISSUED EXPIRES EST VALUE **EST VALUE FEES** A20224818 WALKWAY **ISSUED** 2,500 05/30/25 11/26/25 45.00 45.00

DESC OF WORK:

REPLACE FRONT WALKWAY WITH PAVERS 85SQFT 8'' BASE GRAVEL AND 1"SAND FOR LEVELING

PARTIES INVOLVED:

GEN CONTRA CESAR MAYA

PROPOWNER WENG CHRISTOPHER A

 APPLICATION TOTALS
 45.00
 45.00

 PROJECT TOTALS
 0
 180.00
 0
 180.00



#### PERMITS ISSUED ANALYSIS

**MAY 2025** 

DEPARTMENT: COMMUNITY DEVELOPMEN PROJECT : FIREPIT/ FIREPLACE **DETAIL** 

APPLICATION REF EST COST LOCATION PARCEL CODE OWNER 1600 TANGLEWOOD DRIVE 66568 17.995 19-35-153-013

WOLAN MARIAN BARBARA

PERMITS 05/01/25 - 05/31/25 PERMITS YEAR TO DATE PERMIT NUMBER **TYPE** EST COST ISSUED EXPIRES FEES **STATUS** EST VALUE FEES **EST VALUE** A20224685 FIREPLACE ISSUED 17,995 05/15/25 11/11/25 45.00 45.00

DESC OF WORK:

WOOD BURNING FIREPLACE BORDEAUX W/ 2 CUSTOM BUILT WOOD BOXES SITTING ON 6'' CONCRETE PAD WIRE MESH 6'' RAVEL BASE

PARTIES INVOLVED:

GEN CONTRA KINGDOM LANDSCAPE INC PROPOWNER WOLAN MARIAN BARBARA

45.00 45.00 APPLICATION TOTALS

66600 1,000 391 WHITEHALL LANE 18-25-377-011 GARRARD, MICHAEL JULIE

PERMITS 05/01/25 - 05/31/25 PERMITS YEAR TO DATE EST COST ISSUED EXPIRES PERMIT NUMBER TYPE STATUS EST VALUE FEES **EST VALUE** FEES A20224480 FIREPLACE ISSUED 1,000 05/07/25 11/03/25 45.00 45.00 DESC OF WORK: INSTALL 48" CIRCULAR FIREPIT IN THE BACKYARD.INSTALL STONE PAVERS AND FIREPIT RING. HAVING A STONE SITTING AREA PARTIES INVOLVED: GEN CONTRA GARRARD, MICHAEL JULIE PROPOWNER GARRARD, MICHAEL JULIE APPLICATION TOTALS 45.00 45.00 0 PROJECT TOTALS 0 90.00 90.00

Report generated: 06/04/2025 11:50 hlee User: Program ID: pipiarpt



#### **PERMITS ISSUED ANALYSIS**

**MAY 2025** 

DEPARTMENT: COMMUNITY DEVELOPMEN

PROJECT : FENCE DETAIL

APPLICATION REF EST COST LOCATION PARCEL CODE

OWNER

65777 6,700 303 WEST POINT CIRCLE 18-36-327-002

JOSEPH DANCA

PERMITS 05/01/25 - 05/31/25 PERMITS YEAR TO DATE EST VALUE FEES PERMIT NUMBER **TYPE STATUS** EST COST ISSUED EXPIRES **FEES EST VALUE** AF20224434 6,700 05/02/25 10/29/25 45.00 45.00 FENCE **ISSUED** 

DESC OF WORK:

INSTALL FENCE, 5' WHITE VINYL

PARTIES INVOLVED:

GEN CONTRA AMERICAS BACKYARD PROPOWNER JOSEPH DANCA

APPLICATION TOTALS 45.00 45.00

66308 12,750 2191 SCHMITT CIRCLE 18-25-405-011

JOSEPH GRAP

PERMITS 05/01/25 -05/31/25 PERMITS YEAR TO DATE PERMIT NUMBER TYPE STATUS EST COST ISSUED EXPIRES EST VALUE FEES **EST VALUE** FEES AF20224796 FENCE **ISSUED** 12.750 05/29/25 11/25/25 45.00 45.00

DESC OF WORK:

INSTALLATION OF NEW ALUMINUM FENCE IN BACK AND SIDE YARDS

5'H. FLAT TOP PUPPY PICKET, 3 GATES-2X5 AND 1X4

PARTIES INVOLVED:

GEN CONTRA FENCE CONNECTION INC

PROPOWNER JOSEPH GRAP

APPLICATION TOTALS 45.00 45.00

66551 9,000 128 ELLIS ROAD 18-36-327-011 NATALIA KUPREWICZ

PERMITS 05/01/25 - 05/31/25 PERMITS YEAR TO DATE PERMIT NUMBER EST COST ISSUED EXPIRES TYPE STATUS EST VALUE FEES **EST VALUE** FEES AF20224449 9,000 05/02/25 10/29/25 FENCE ISSUED 45.00 45.00

DESC OF WORK:

INSTALL FENCE IN BACKYARD.

5' SEMI-PRIVACY 3/4" SPACING, VINYL WHITE

PARTIES INVOLVED:

GEN CONTRA AMERICAS BACKYARD PROPOWNER NATALIA KUPREWICZ

APPLICATION TOTALS 45.00 45.00

19-27-432-018

66556 5,500 1209 NORTH HARRISON STREET
MAYRA URBIETA

PERMITS 05/01/25 - 05/31/25 PERMITS YEAR TO DATE PERMIT NUMBER **TYPE STATUS** EST COST ISSUED EXPIRES **EST VALUE FEES EST VALUE** FEES AF20224436 FENCE ISSUED 5,500 05/02/25 10/29/25 0 45.00 0 45.00



#### **PERMITS ISSUED ANALYSIS**

DESC OF WORK:

6FT TALL SHADOWBOX FENCE WITH 3 GATES

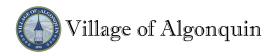
MAY 2025

DEPARTMENT: COMMUNITY DEVELOPMEN

PROJECT : FENCE DETAIL

APPLICATION REF	EST COST	LOCATION OWNER		PARCEL CODE			
PARTIES INVOLVED: GEN CONTRA MAYRA PROPOWNER MAYRA							
APPLICATION TOTALS					45.00		45.00
66561	14,368	900 SUSAN	COURT	19-34-478-024			
		DEVAYANI	MCCULLOUGH				
				PERMITS 05/01/25	- 05/31/25	PERMITS YEAR <sup>-</sup>	ΓΟ DATE
PERMIT NUMBER	TYPE	STATUS	EST COST ISSUED EXPIRES	EST VALUE	FEES	EST VALUE	FEES
AF20224761 DESC OF WORK:	FENCE	ISSUED	14,368 05/22/25 11/18/25	0	45.00	0	45.00
457' LINEAR FEET	OF 4'H BL	ACK ALLIMTNI	M FENCE				
WITH 1 GATE- 60"		tert /teorierte	T LIKE				
PARTIES INVOLVED:							
GEN CONTRA FENCE							
PROPOWNER DEVAY	ANI MCCULLO	JUGH					
APPLICATION TOTALS					45.00		45.00
66571	9,900	326 WEST	POINT CIRCLE	18-36-326-026			
		JOHN SEO					
				PERMITS 05/01/25	OF /21 /2F	PERMITS YEAR <sup>-</sup>	TO DATE
PERMIT NUMBER	TYPE	STATUS	EST COST ISSUED EXPIRES	EST VALUE	- 03/31/23 FEES	EST VALUE	FEES
AF20224579	FENCE	ISSUED	9,900 05/13/25 11/09/25	0	45.00	0	45.00
DESC OF WORK:							
5' WHITE PVC SEM 1-48" WIDE GATE	I-PRIVACY	FENCE. 280'	INCLUDING				
PARTIES INVOLVED:							
GEN CONTRA GOLDE	N FENCE						
PROPOWNER JOHN	SE0						
APPLICATION TOTALS					45.00		45.00
66576	8,000	1210 I FXT	NGTON DRIVE	19-33-176-002	.3.00		.5100
		KYLE BART					
				DEDUTTS OF /04 /25	05 /21 /25	DEDUTE: \	
PERMIT NUMBER	TYPE	STATUS	EST COST ISSUED EXPIRES	PERMITS 05/01/25 EST VALUE	- 05/31/25 FEES	PERMITS YEAR <sup>-</sup> EST VALUE	TO DATE FEES
AF20224475	FENCE	ISSUED	8.000 05/07/25 11/03/25	EST VALUE 0	45.00	EST VALUE 0	45.00
DESC OF WORK:	· LITCL	100010	2,300 03,01,23 11,03,23	Ü	.5.00	•	.3.00
FENCE IN THE BAC	KYARD WHERI	E THE POOL	IS				

FENCE IN THE BACKYARD WHERE THE POOL IS 6'H, 1-4'GATE,1-5' GATE
PARTIES INVOLVED:
GEN CONTRA RAPTOR FENCE INC
PROPOWNER KYLE BARTELS



## **PERMITS ISSUED ANALYSIS**

APPLICATION TOTALS 45.00 45.00

MAY 2025

DEPARTMENT: COMMUNITY DEVELOPMEN

PROJECT : FENCE DETAIL

PROJECT : FENCE								DETAIL
APPLICATION REF	EST COST	LOCATION OWNER			PARCEL CODE			
66578	8,000		POINT CIRCLE		18-36-326-029			
		DEBORAH H	10					
PERMIT NUMBER	TYPE	STATUS	EST COST ISSUED	EXPIRES	PERMITS 05/01/25 - EST VALUE	· 05/31/25 FEES	PERMITS YEA EST VALUE	R TO DATE FEES
AF20224452	FENCE	ISSUED	8,000 05/02/2	5 10/29/25	0	45.00	0	45.00
DESC OF WORK: 5' HEIGHT BLACK 70' GOING TO RE/ PARTIES INVOLVED: GEN CONTRA AMER: PROPOWNER DEBOR	AR OF HOUSE. ICAS BACKYAR	82' ACROS	OUT TO BOTH SIDES S BACK OF YARD					
APPLICATION TOTALS						45.00		45.00
66581	11,000		NGTON DRIVE		19-33-152-022			
		STANISLAW	KOMPERDA					
					PERMITS 05/01/25 -	05/31/25	PERMITS YEA	R TO DATE
PERMIT NUMBER	TYPE	STATUS	EST COST ISSUED	EXPIRES	EST VALUE 0	FEES	EST VALUE 0	FEES
AF20224458 DESC OF WORK:	FENCE	ISSUED	11,000 05/05/2	5 11/01/25	U	45.00	U	45.00
CHAIN LINK FENCT OF THE PROPERTY PARTIES INVOLVED: GEN CONTRA STANT PROPOWNER STANT	ISLAW KOMPER	RDA	SIDES AND REAR					
APPLICATION TOTALS						45.00		45.00
66603	11,000		S VIEW DRIVE		19-30-352-007			
		O TOOLE,	DENNIS SHARON					
PERMIT NUMBER	TYPE	STATUS	EST COST ISSUED	EXPIRES	PERMITS 05/01/25 - EST VALUE	FEES	PERMITS YEA EST VALUE	FEES
AF20224553 DESC OF WORK:	FENCE	ISSUED	11,000 05/09/2	5 11/05/25	0	45.00	0	45.00
	R PICKET WOO	D FENCE WI	TH 3/4" GAP SPACING	â				
PARTIES INVOLVED: GEN CONTRA PANOF PROPOWNER O TOO			NG INC					
APPLICATION TOTALS						45.00		45.00
66606	1,700				03-08-127-005			
		SHAREEF,	JAHAN ARA & AMJAD					
					PERMITS 05/01/25 -	05/31/25	PERMITS YEA	R TO DATE
PERMIT NUMBER	TYPE	STATUS	EST COST ISSUED	EXPIRES	EST VALUE	FEES	EST VALUE	FEES



PERMITS ISSUED ANALYSIS

AF20224721 FENCE ISSUED 1,700 05/21/25 11/17/25 0 45.00 0 45.00

MAY 2025

DEPARTMENT: COMMUNITY DEVELOPMEN

PROJECT : FENCE DETAIL

APPLICATION REF EST COST LOCATION PARCEL CODE

OWNER

DESC OF WORK:

INSTALL NEW FENCE IN BACKYARD. 35 LINEAR FT. 4' TALL

BOARD ON BOARD RED CEDAR

PARTIES INVOLVED:

GEN CONTRA FENCE CONNECTION INC

PROPOWNER SHAREEF, JAHAN ARA & AMJAD

APPLICATION TOTALS 45.00 45.00

66621 7,800 1102 SAWMILL LANE 19-32-179-013

STEINHAUSER ROBERT O SANDRA L

PERMIT NUMBER TYPE STATUS EST COST ISSUED EXPIRES EST VALUE FEES EST VALUE FEES

AF20224466 FENCE ISSUED 7,800 05/05/25 11/01/25 0 45.00 0 45.00

DESC OF WORK:

REPLACE/ADD FENCE, 5' ALUMINUM FENCE

1-48", 1- 5' WIDE GATES

PARTIES INVOLVED:

GEN CONTRA DIRECT FENCE INC

PROPOWNER STEINHAUSER ROBERT O SANDRA L

APPLICATION TOTALS 45.00 45.00

66641 11,000 675 CONCORD COURT 19-33-276-024

RICHARD MAJERCIK

PERMITS 05/01/25 - 05/31/25 PERMITS YEAR TO DATE PERMIT NUMBER **STATUS** EST COST ISSUED EXPIRES EST VALUE **EST VALUE FEES TYPE** FEES AF20224690 FENCE ISSUED 11.000 05/19/25 11/15/25 45.00 45.00

DESC OF WORK:

REPLACE CHAIN LINK FENCE WITH WOODEN FENCE-6' FOR BACK

& LEFT SIDE, 42" ON RIGHT SIDE

PARTIES INVOLVED:

GEN CONTRA R FENCE

PROPOWNER RICHARD MAJERCIK

APPLICATION TOTALS 45.00 45.00

66644 6,400 117 ELLIS ROAD 18-36-328-008

CODY HOLTHAUS

PERMITS 05/01/25 - 05/31/25 PERMITS YEAR TO DATE PERMIT NUMBER FEES TYPE STATUS EST COST ISSUED EXPIRES EST VALUE FEES **EST VALUE** AF20224698 FENCE ISSUED 6,400 05/20/25 11/16/25 45.00 45.00

DESC OF WORK:

174' OF 5' HIGH ALUMINUM FENCE WITH THREE

4' WIDE GATES

PARTIES INVOLVED:

GEN CONTRA DIAMOND FENCE CORP

PROPOWNER CODY HOLTHAUS

Report generated: 06/04/2025 11:50 User: hlee Program ID: pipiarpt

# Village of Algonquin

#### PERMITS ISSUED ANALYSIS

45.00 45.00 APPLICATION TOTALS MAY 2025

DEPARTMENT: COMMUNITY DEVELOPMEN

PROJECT : FENCE DETAIL

APPLICATION REF EST COST LOCATION PARCEL CODE **OWNER** 1640 CUMBERLAND PARKWAY 66690 7,000 19-35-181-017 JULIA MEYER

PERMITS 05/01/25 - 05/31/25 PERMITS YEAR TO DATE PERMIT NUMBER **TYPE STATUS** EST COST ISSUED EXPIRES EST VALUE **FEES EST VALUE FEES** 45.00 AF20224551 7.000 05/09/25 11/05/25 FENCE **ISSUED** 45.00

DESC OF WORK: INSTALL WESTERN RED CEDAR SHADOWBOX FENCE

PARTIES INVOLVED:

GEN CONTRA PARAMOUNT FENCE PROPOWNER JULIA MEYER

45.00 APPLICATION TOTALS 45.00

66691 401 WEBSTER STREET 19-34-333-001 ATHERTON. J JAY/AMY E

PERMITS 05/01/25 - 05/31/25 PERMITS YEAR TO DATE EST COST ISSUED EXPIRES PERMIT NUMBER **TYPE STATUS EST VALUE EST VALUE FEES** FEES 45.00 AF20224578 500 05/13/25 11/09/25 FENCE ISSUED 45.00 DESC OF WORK:

CONSTRUCT A 7'H x 16'W ALTERNATING HORIZONTAL PLANK PRIVACY FENCE AT END OF DECK

PARTIES INVOLVED:

GEN CONTRA ATHERTON, J JAY/AMY E PROPOWNER ATHERTON, J JAY/AMY E

45.00 45.00 APPLICATION TOTALS

66708 6,700 511 TUSCANY DRIVE 18-26-477-030 PIOTR LEDZINSKI

PERMITS 05/01/25 - 05/31/25 PERMITS YEAR TO DATE PERMIT NUMBER STATUS EST COST ISSUED EXPIRES EST VALUE FEES **EST VALUE FEES** TYPE 6,700 05/12/25 11/08/25 AF20224567 FENCE ISSUED 45.00 0 45.00 DESC OF WORK:

INSTALL 207' OF 4'H ALUMINUM FENCE WITH 2-48" W GATES.

PARTIES INVOLVED:

GEN CONTRA ARTEAGA FENCE PROPOWNER PIOTR LEDZINSKI

45.00 45.00 APPLICATION TOTALS

66716 655 BRAEWOOD DRIVE 03-04-203-011 REID, MICHAEL S

PERMITS 05/01/25 - 05/31/25 PERMITS YEAR TO DATE

Report generated: 06/04/2025 11:50

60 Page h1ee Program ID: pipiarpt



PERMITS ISSUED ANALYSIS

PERMIT NUMBER TYPE STATUS EST COST ISSUED EXPIRES **EST VALUE FEES EST VALUE FEES** 

MAY 2025

DEPARTMENT: COMMUNITY DEVELOPMEN

PROJECT : FENCE **DETAIL** 

APPLICATION REF EST COST LOCATION PARCEL CODE OWNER AF20224581 1.000 05/13/25 11/09/25 0 45.00 45.00 FENCE **ISSUED** 0 DESC OF WORK: REPLACE 96 FT OF FENCE PARTIES INVOLVED:

GEN CONTRA REID, MICHAEL S PROPOWNER REID, MICHAEL S

45.00 45.00 APPLICATION TOTALS

365 CRESTWOOD COURT 66727 4,450 19-28-352-007 DECICCO, TERESA

PERMITS 05/01/25 - 05/31/25 PERMITS YEAR TO DATE PERMIT NUMBER TYPE **STATUS** EST COST ISSUED EXPIRES EST VALUE **FEES EST VALUE FEES** 45.00 AF20224707 4.450 05/20/25 11/16/25 FENCE **ISSUED** 45.00 DESC OF WORK:

94'X6' SHADOW BOX TREATED

4' GATE

PARTIES INVOLVED:

GEN CONTRA PEERLESS FENCE PROPOWNER DECICCO, TERESA

45.00 45.00 APPLICATION TOTALS

66729 801 TREELINE DRIVE 18-25-451-008 PULTE HOME LLC TAX DEPT

PERMITS 05/01/25 - 05/31/25 PERMITS YEAR TO DATE PERMIT NUMBER EST COST ISSUED EXPIRES FEES TYPE **STATUS EST VALUE FEES EST VALUE** 45.00 AF20224678 FENCE ISSUED 0 05/16/25 11/12/25 45.00

DESC OF WORK:

110 LINEAR FEET 5' HIGH, GRANITE STYLE BLACK FENCE

PARTIES INVOLVED:

GEN CONTRA PEERLESS FENCE

PROPOWNER PULTE HOME LLC TAX DEPT

APPLICATION TOTALS 45.00 45.00

5,970 1305 SURREY LANE 66747 19-33-327-010

**EUNICE BARNES** 

PERMITS 05/01/25 - 05/31/25 PERMITS YEAR TO DATE PERMIT NUMBER **TYPE** STATUS EST COST ISSUED EXPIRES EST VALUE FEES **EST VALUE FEES** AF20224719 FENCE ISSUED 5,970 05/21/25 11/17/25 45.00 0 45.00

DESC OF WORK:

FENCE EAST SIDE WITH GATE-6'H

PARTIES INVOLVED:

GEN CONTRA NORTHWEST FENCE

Report generated: 06/04/2025 11:50 h1ee Program ID: pipiarpt



## **PERMITS ISSUED ANALYSIS**

PROPOWNER EUNICE BARNES

MAY 2025

DEPARTMENT:	COMMUNITY	DFVFI	OPMEN
-------------	-----------	-------	-------

PROJECT : FENCE	DETAIL
-----------------	--------

PROJECT : FENCE								DETAIL
APPLICATION REF	EST COST	LOCATION OWNER			PARCEL CODE			
APPLICATION TOTALS						45.00		45.00
66749	5,000	1840 FERN SHAWN WAL			03-05-252-025			
PERMIT NUMBER AF20224765 DESC OF WORK: INSTALL 197' OF 4	TYPE FENCE 4'H GOD EAR	STATUS ISSUED PICKET FE	EST COST ISSUED 5,000 05/23/25	EXPIRES 11/19/25	PERMITS 05/01/25 EST VALUE 0	- 05/31/25 FEES 45.00	PERMITS YEA EST VALUE 0	R TO DATE FEES 45.00
PARTIES INVOLVED: GEN CONTRA AZTEC PROPOWNER SHAWN		ANY						
APPLICATION TOTALS 66761	6,071	520 JAMES AUSTIN SP			19-34-333-016	45.00		45.00
PERMIT NUMBER	TYPE	STATUS	EST COST ISSUED	EXPIRES	PERMITS 05/01/25 EST VALUE	- 05/31/25 FEES	PERMITS YEA EST VALUE	AR TO DATE FEES
AF20224709 DESC OF WORK: INSTALL A FENCE	FENCE	ISSUED	6,071 05/20/25		0	45.00	0	45.00
PARTIES INVOLVED: GEN CONTRA PARAMO PROPOWNER AUSTIN								
APPLICATION TOTALS						45.00		45.00
66765	6,000	4 QUEENSB CHARLES A			18-25-329-009			
PERMIT NUMBER AF20224718 DESC OF WORK: 6FT TALL HORIZON	TYPE FENCE FAL FENCE	STATUS ISSUED	EST COST ISSUED 6,000 05/21/25	EXPIRES 11/17/25	PERMITS 05/01/25 EST VALUE 0	- 05/31/25 FEES 45.00	PERMITS YEA EST VALUE 0	R TO DATE FEES 45.00
PARTIES INVOLVED: GEN CONTRA CHARLI PROPOWNER CHARLI								
APPLICATION TOTALS						45.00		45.00
66778	6,550	626 CHATH SAGINE AU			19-32-201-005			

Report generated: 06/04/2025 11:50 User: hlee Program ID: pipiarpt

Page



PERMIT NUMBER	TYPE	STATUS	EST COST ISSUED EXPIRES MAY 2025	EST VALUE	FEES	EST VALUE	FEES
DEPARTMENT: COMMUNI	TY DEVELOPME	N	MAT 2023				
PROJECT : FENCE							DETAIL
APPLICATION REF	EST COST			PARCEL CODE			
AF20224762 DESC OF WORK: INSTALL FENCE	FENCE	OWNER ISSUED	6,550 05/22/25 11/18/25	0	45.00	0	45.00
PARTIES INVOLVED: GEN CONTRA PARA PROPOWNER SAGI							
APPLICATION TOTALS					45.00		45.00
66802	0	1401 LANC		03-04-354-01	1		
		WALLER, S	ΓΕΡΗΕΝ Μ & BARBARA				
				PERMITS 05/01/2	5 - 05/31/25	PERMITS YEA	R TO DATE
PERMIT NUMBER AF20224781	TYPE FENCE	STATUS ISSUED	EST COST ISSUED EXPIRES 0 05/27/25 11/23/25	EST VALUE 0	FEES 45.00	EST VALUE 0	FEES 45.00
DESC OF WORK: REPLACING EXIST POST HOLES 36" PARTIES INVOLVED: GEN CONTRA FELI PROPOWNER WALL	ING FENCE 4F DEEP PE AT HOME R	T, PICKET,	2"-3" GAP WOOD FENCE			·	
APPLICATION TOTALS					45.00		45.00
66812	8,600	1860 CROF		19-32-251-01	0		
		GORMAN, BI	RIAN				
				PERMITS 05/01/2	5 - 05/31/25	PERMITS YEA	R TO DATE
PERMIT NUMBER	TYPE	STATUS	EST COST ISSUED EXPIRES	EST VALUE	FEES	EST VALUE	FEES
AF20224811  DESC OF WORK:  INSTALL 104' 42  SHADOWBOX W/1 G  PARTIES INVOLVED:  GEN CONTRA GOLD  PROPOWNER GORM	ATE****NO PC EN FENCE	ISSUED ET DOG EAR OOL ON PROPI	8,600 05/30/25 11/26/25 W/1 GATE. 151' 6'H ERTY****	0	45.00	0	45.00
APPLICATION TOTALS					45.00		45.00



## **PERMITS ISSUED ANALYSIS**

**MAY 2025** 

DEPARTMENT: COMMUNITY DEVELOPMEN

PROJECT : RETAINING WALL DETAIL

APPLICATION REF	EST COST	LOCATION OWNER	PARCEL CODE
66688	23,759	618 GASLIGHT DRIVE	03-04-228-004
		BRANDEIS, RICHARD & HAAS, MARGARET-ANN	

	T) (D.E.	CTATUS		EVETES.	PERMITS 05/01/2		PERMITS YEAR			
PERMIT NUMBER	TYPE	STATUS	EST COST ISSUED	EXPIRES	EST VALUE	FEES	EST VALUE	FEES		
A20224717	RET WALL	ISSUED	23,759 05/21/2	5 11/17/25	0	178.00	0	178.00		
DESC OF WORK:										
INSTALL TIMBER	RETAINING WA	LL AND EDE	N OUTCROPPING							
PARTIES INVOLVED:  GEN CONTRA DAYBREAKER LAWN CARE  PROPOWNER BRANDEIS, RICHARD & HAAS, MARGARET-ANN										
APPLICATION TOTALS PROJECT TOTALS					0	178.00 178.00	0	178.00 178.00		



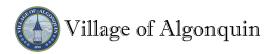
## **PERMITS ISSUED ANALYSIS**

**MAY 2025** 

DEPARTMENT: COMMUNITY DEVELOPMEN

PROJECT : DECK DETAIL

PROJECT : DECK								DETAIL
APPLICATION REF	EST COST	LOCATION OWNER			PARCEL CODE			
65324	500	9 DIVISION	I STREET		19-34-302-002			
		JAMES DALY	,					
					PERMITS 05/01/25 ·		PERMITS YEAR	
PERMIT NUMBER A20224562	TYPE DECK	STATUS ISSUED	EST COST ISSUED 500 05/09/2!	EXPIRES 11/05/25	EST VALUE 0	FEES 170.00	EST VALUE 0	FEES 170.00
DESC OF WORK:		133015	300 03, 03, 2.	3 11,03,23	v	1,0,00	v	270100
BUILT A NEW FRONT 2 x 6 JOISTS	r deck							
PARTIES INVOLVED:								
GEN CONTRA OWNER GEN CONTRA JAMES	DALY							
PROPOWNER JAMES								
APPLICATION TOTALS						170.00		170.00
66333	2,000		HARRISON STREET		19-26-157-016			
		CARDELLI,	RUSSELL W/MARY E					
DEDMIT NUMBER	T)/DE	CTATUS	EST COST TSSUED	EVETEE	PERMITS 05/01/25 ·		PERMITS YEAR	
PERMIT NUMBER A20224544	TYPE DECK	STATUS ISSUED	2,000 05/08/2	EXPIRES 11/04/25	EST VALUE 0	FEES 210.00	EST VALUE 0	FEES 210.00
DESC OF WORK:	SECK AND ST	ATDC						
REPAIR EXISTING D	DECK AND ST	AIKS						
PARTIES INVOLVED: GEN CONTRA CARDEI	IT DUSSEL	I W/MARY E						
PROPOWNER CARDEL								
APPLICATION TOTALS						210.00		210.00
66523	17,000	132 ELLIS			18-36-327-009			220.00
		TOM SCHULT	Z					
					PERMITS 05/01/25 ·		PERMITS YEAR	
PERMIT NUMBER A20224427	TYPE DECK	STATUS ISSUED	EST COST ISSUED 17,000 05/01/2	EXPIRES 10/28/25	EST VALUE 0	FEES 125,00	EST VALUE 0	FEES 125,00
DESC OF WORK:			,	2 20, 20, 23	v		·	
REPLACE BACK CONC DECK WILL BE UND								
PARTIES INVOLVED:								
GEN CONTRA TOM SO PROPOWNER TOM SO								
APPLICATION TOTALS						125.00		125.00
66588	50.000	1570 WESTE	BOURNE PARKWAY		03-05-476-008	123.00		123.00
		DAVID WARD						
					PERMITS 05/01/25 ·	- 05/31/2 <u>5</u>	PERMITS YEAR	R TO DATE
PERMIT NUMBER	TYPE	STATUS	EST COST ISSUED	EXPIRES	EST VALUE	FEES	EST VALUE	FEES



PERMITS ISSUED ANALYSIS

A20224472 DECK ISSUED 50.000 05/06/25 11/02/25 375.00 0 375.00

MAY 2025 DEPARTMENT: COMMUNITY DEVELOPMEN

PROJECT : DECK **DETAIL** 

APPLICATION REF EST COST LOCATION PARCEL CODE

**OWNER** DESC OF WORK:

BUILD NEW DECK AND SCREEN ROOM

PARTIES INVOLVED:

GEN CONTRA GRECO REMODELING SERVICES INC

PROPOWNER DAVID WARD

APPLICATION TOTALS 375.00 375.00

66593 2100 CUMBERLAND PARKWAY 24,000 19-35-401-007

COFFELT BARBARA J

PERMITS 05/01/25 - 05/31/25 PERMITS YEAR TO DATE FEES 105.00 PERMIT NUMBER **TYPE STATUS** EST COST ISSUED EXPIRES EST VALUE **EST VALUE FEES** 24,000 05/06/25 11/02/25 105.00 A20224474 DECK ISSUED

DESC OF WORK:

REMOVE EXISITING DECK, INSTALL NEW DECK

SEE TEXT

PARTIES INVOLVED:

GEN CONTRA CDC HOME IMPROVEMENT PROPOWNER COFFELT BARBARA J

APPLICATION TOTALS 105.00 105.00

66619 3,500 281 ALPINE DRIVE 18-25-428-021

PAVLO FEDAK

PERMITS 05/01/25 - 05/31/25 PERMITS YEAR TO DATE PERMIT NUMBER EST COST ISSUED EXPIRES EST VALUE **EST VALUE FEES TYPE STATUS FEES** A20224557 ISSUED 3,500 05/09/25 11/05/25 105.00 105.00 DECK

DESC OF WORK:

BUILD NEW DECK

PARTIES INVOLVED:

GEN CONTRA PAVLO FEDAK PROPOWNER PAVLO FEDAK

105.00 105.00 APPLICATION TOTALS

66684 1350 TIMBERLAND DRIVE 18-25-429-024 1,200

RUSSELL KNOTT

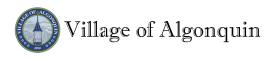
PERMITS 05/01/25 - 05/31/25 PERMITS YEAR TO DATE PERMIT NUMBER FEES **TYPE STATUS** EST COST ISSUED EXPIRES EST VALUE **EST VALUE FEES** A20224667 DECK ISSUED 1,200 05/15/25 11/11/25 105.00 105.00

DESC OF WORK: BUILDING A DECK

PARTIES INVOLVED: GEN CONTRA RUSH HOME IMPROVEMENT

PROPOWNER RUSSELL KNOTT

Report generated: 06/04/2025 11:50 hlee



#### **PERMITS ISSUED ANALYSIS**

APPLICATION TOTALS 105.00 105.00 MAY 2025

DEPARTMENT: COMMUNITY DEVELOPMEN

DETAIL PROJECT : DECK

APPLICATION REF	EST COST	LOCATION OWNER	PARCEL CODE
66700	14,000	1900 RIDGEFIELD AVENUE	03-05-280-001
		SARA TORRES	

					PERMITS 05/01/2	5 - 05/31/25	PERMITS YEAR	R TO DATE
PERMIT NUMBER	TYPE	STATUS	EST COST ISSUED EX	XPIRES	EST VALUE	FEES	EST VALUE	FEES
A20224594	DECK	ISSUED	14,000 05/09/25 1	1/05/25	0	125.00	0	125.00
DESC OF WORK:								

DECK BUILDOUT

PARTIES INVOLVED: GEN CONTRA JASON SCHNUPP PROPOWNER SARA TORRES

125.00 125.00 APPLICATION TOTALS

711 1 E E C / (1 E O ) / (E O				123.00	
66718	4,000	1621 NORTH RIVER ROAD	19-26-326-014		
		CHRISTOPHER A DUCZAK			

					PERMITS 05/01/2!	5 - 05/31/25	PERMITS YEAR	R TO DATE
PERMIT NUMBER	TYPE	STATUS	EST COST ISSUED	EXPIRES	EST VALUE	FEES	EST VALUE	FEES
A20224801	DECK	ISSUED	4,000 05/29/25	11/25/25	0	105.00	0	105.00
DESC OF WORK:								

INSTALL FRONT DECK

PARTIES INVOLVED: GEN CONTRA CHRISTOPHER A DUCZAK PROPOWNER CHRISTOPHER A DUCZAK

APPLICATION TOTALS 105.00 105.00

66739 47,825 4 LIAM COURT 18-25-401-005 MICHELLE BURTON

				PERMITS 05/01/2	5 - 05/31/25	PERMITS YEA	R TO DATE
PERMIT NUMBER	TYPE	STATUS	EST COST ISSUED EXPIRES	EST VALUE	FEES	EST VALUE	FEES
A20224675	DECK	ISSUED	47,825 05/16/25 11/12/25	0	145.00	0	145.00
DESC OF WORK:							

BUILDING NEW DECK TO REPLACE EXISTING DECK


PARTIES INVOLVED:

GEN CONTRA PLATINUM DECKING PROPOWNER MICHELLE BURTON

145.00 145.00 APPLICATION TOTALS

37,459 650 ALPINE DRIVE 18-25-401-012 ALEXANDRU CUSMIR PERMITS 05/01/25 - 05/31/25 PERMITS YEAR TO DATE

Report generated: 06/04/2025 11:50



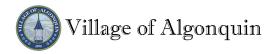
**PERMITS ISSUED ANALYSIS** 

PERMIT NUMBER TYPE STATUS EST COST ISSUED EXPIRES EST VALUE FEES EST VALUE FEES MAY 2025

DEPARTMENT: COMMUNITY DEVELOPMEN

PROJECT : DECK DETAIL

APPLICATION REF EST COST LOCATION PARCEL CODE OWNER A20224814 DECK ISSUED 37,459 05/30/25 11/26/25 0 125.00 0 125.00 DESC OF WORK: 12'x25' COMPOSITE DECK TO BUILD NEW. PARTIES INVOLVED: GEN CONTRA WOLF SPIRIT LLC PROPOWNER ALEXANDRU CUSMIR APPLICATION TOTALS 125.00 125.00 1,695.00 1,695.00 PROJECT TOTALS



#### PERMITS ISSUED ANALYSIS

**MAY 2025** 

DEPARTMENT: COMMUNITY DEVELOPMEN

PROJECT : POOL/ HOT TUB DETAIL

APPLICATION REF EST COST LOCATION PARCEL CODE
OWNER

66092 10,000 1025 MEGHAN AVENUE 03-03-228-004

MICHAEL ALBERTI

PERMITS 05/01/25 - 05/31/25 PERMITS YEAR TO DATE PERMIT NUMBER FEES **TYPE STATUS** EST COST ISSUED EXPIRES EST VALUE **FEES EST VALUE** 10,000 05/01/25 10/28/25 45.00 45.00 G20224426 GAS **ISSUED** 

DESC OF WORK:

INSTALL 27 FOOT ROUND, ABOVE GROUND POOL

PARTIES INVOLVED:

GEN CONTRA MICHAEL ALBERTI PROPOWNER MICHAEL ALBERTI

APPLICATION TOTALS 45.00 45.00

66385 100,000 1631 KENSINGTON DRIVE 03-05-226-014 ANGELO. JOHN R & CONNIE L

PERMITS 05/01/25 -05/31/25 PERMITS YEAR TO DATE PERMIT NUMBER TYPE STATUS EST COST ISSUED EXPIRES EST VALUE FEES **EST VALUE** FEES AP20224585 POOL/HTTUB ISSUED 100,000 05/09/25 11/05/25 345.00 345.00 U G20224586 GAS **ISSUED** 100,000 05/09/25 11/05/25 0 45.00 0 45.00 100,000 05/09/25 11/05/25 AF20224587 FENCE **ISSUED** 0 45.00 0 45.00 DESC OF WORK:

INSTALLATION OF INGROUND FIBERGLASS POOI, INGROUND HOT TUB

BRICK PATIO, AND 4' TALL BLACK POOL FENCE

PARTIES INVOLVED:

GEN CONTRA SONCO POOLS AND SPAS PROPOWNER ANGELO, JOHN R & CONNIE L

APPLICATION TOTALS 435.00 435.00

66407 35,787 1022 TWISTED OAK COURT 19-33-177-022

JEFFREY FERRANTE

PERMIT NUMBER TYPE STATUS EST COST ISSUED EXPIRES EST VALUE FEES EST VALUE FEES

AP20224469 POOL/HTTUB ISSUED 35,787 05/06/25 11/02/25 0 150.00 0 150.00

DESC OF WORK:

BUILD PARTIALLY IN-ROUND POOL (RECESSED) 16X24

PARTIES INVOLVED:

GEN CONTRA MMS ELECTRIC PROPOWNER JEFFREY FERRANTE

APPLICATION TOTALS 150.00 150.00

66542 1,000 411 OLD OAK CIRCLE 19-34-229-002

WILLIAM BRINKMAN

PERMITS 05/01/25 - 05/31/25

Report generated: 06/04/2025 11:50 User: hlee Program ID: pipiarpt 69

PERMITS YEAR TO DATE



PERMITS ISSUED ANALYSIS

PERMIT NUMBER TYPE STATUS EST COST ISSUED EXPIRES EST VALUE FEES EST VALUE FEES

MAY 2025

DEPARTMENT: COMMUNITY DEVELOPMEN

PROJECT : POOL/ HOT TUB DETAIL

APPLICATION REF EST COST LOCATION PARCEL CODE OWNER AP20224711 POOL/HTTUB ISSUED 1.000 05/20/25 11/16/25 45.00 45.00 0 0 DESC OF WORK: TEMPORARY POOL 18X48. 10 FT FROM PRIMARY STRUCTURE OVER 5 FEET FROM SIDE PROPERTY AND REAR PROPERTY LINE PARTIES INVOLVED: GEN CONTRA WILLIAM BRINKMAN

PROPOWNER WILLIAM BRINKMAN

APPLICATION TOTALS 45.00 45.00

66610 8,000 1230 TUNBRIDGE TRAIL 19-32-326-013

LAURA MANDILE

PERMITS 05/01/25 - 05/31/25 PERMITS YEAR TO DATE FEES PERMIT NUMBER **TYPE STATUS** EST COST ISSUED EXPIRES EST VALUE **FEES EST VALUE** AP20224548 8.000 05/09/25 11/05/25 150.00 150.00 POOL/HTTUB ISSUED 8,000 05/09/25 11/05/25 G20224549 **ISSUED** 0 45.00 0 45.00 GAS DESC OF WORK:

INSTALLING A 16X24 SEMI-INGROUND POOL

PARTIES INVOLVED:

ELECTRCIAN WATTS UP ELECTRICAL GEN CONTRA DYNASTY POOLS PROPOWNER LAURA MANDILE

APPLICATION TOTALS 195.00 195.00

66672 6,000 1540 SOUTHRIDGE TRAIL 03-09-103-007

EWELINA BUCZAKOWSKI

PERMITS 05/01/25 - 05/31/25 PERMITS YEAR TO DATE PERMIT NUMBER TYPE STATUS EST COST ISSUED EXPIRES EST VALUE FEES EST VALUE FEES AP20224759 POOL/HTTUB ISSUED 6,000 05/22/25 11/18/25 150.00 150.00 DESC OF WORK:

INSTALLATION OF 18' POOL

PARTIES INVOLVED:

GEN CONTRA EWELINA BUCZAKOWSKI PROPOWNER EWELINA BUCZAKOWSKI

APPLICATION TOTALS 150.00 150.00

66699 80,000 300 SUMMERDALE LANE 18-25-327-008

ERIN OMALLEY

			PERMITS 05/01/25 - 0	5/31/25	PERMITS YEAR T	O DATE
PERMIT NUMBER	TYPE STATU	S EST COST ISSUED EXPIRES	EST VALUE	FEES	EST VALUE	FEES
A20224691	PATIO ISSUE	D 80,000 05/19/25 11/15/25	0	45.00	0	45.00
AP20224692	POOL/HTTUB ISSUE	D 80,000 05/19/25 11/15/25	0	300.00	0	300.00
G20224693	GAS ISSUE	D 80,000 05/19/25 11/15/25	0	45.00	0	45.00
AF20224695	FENCE ISSUE	D 80,000 05/19/25 11/15/25	0	45.00	0	45.00

Report generated: 06/04/2025 11:50 User: hlee

pipiarpt

Program ID:



#### PERMITS ISSUED ANALYSIS

DESC OF WORK:

INGROUND VINYL LINER POOL, AUTO POOL SAFETY COVER

FENCE AND PATIO

MAY 2025

DEPARTMENT: COMMUNITY DEVELOPMEN

PROJECT : POOL/ HOT TUB **DETAIL** 

APPLICATION REF EST COST LOCATION PARCEL CODE OWNER PARTIES INVOLVED: ELECTRCIAN STAR ELECTRIC GEN CONTRA ELEVATION POOL & HARDSCAPES LLC PROPOWNER ERIN OMALLEY APPLICATION TOTALS 435.00 435.00 66730 7,000 440 SHAGBARK COURT 19-33-106-004 KENNETH PRIGGE PERMITS 05/01/25 - 05/31/25 PERMITS YEAR TO DATE EST VALUE EST VALUE FEES 150.00 STATUS EST COST ISSUED EXPIRES **FEES** 7,000 05/30/25 11/26/25 150.00 POOL/HTTUB ISSUED

PERMIT NUMBER AP20224816 DESC OF WORK: REPLACEMENT OF LEAKING POOL, AND REPLACING DECKING BOARDS

ALL SAME SIZE AS ORIGINALS PARTIES INVOLVED:

GEN CONTRA KENNETH PRIGGE PROPOWNER KENNETH PRIGGE

APPLICATION TOTALS 150.00 150.00

66745 15,416 2020 CLOVERDALE LANE 03-05-128-009 MARIAN GILLIANA

						PERMITS U5/U1/2	5 - U5/31/25	PERMITS YEAR	IO DATE
PERMIT NUMBER	TYPE	STATUS	EST COST	ISSUED	EXPIRES	EST VALUE	FEES	EST VALUE	FEES
AP20224688	POOL/HTTUB	ISSUED			11/11/25	0	150.00	0	150.00
G20224689	GAS	ISSUED	15,416	05/15/25	11/11/25	0	45.00	0	45.00
DESC OF WORK:									
INSTALLATION OF A	POOL WITH	A HEATER							
	OCK HEATING GILLIANA NCH INC	& COOLING							
APPLICATION TOTALS							195.00		195.00
PROJECT TOTALS						0	1,800.00	0	1,800.00



## **PERMITS ISSUED ANALYSIS**

**MAY 2025** 

DEPARTMENT: COMMUNITY DEVELOPMEN
PROJECT : PERGOLA/ ARBOR/ GAZEBO
DETAIL

APPLICATION REF EST COST LOCATION PARCEL CODE
OWNER

66669 3,500 1300 RIVERWOOD DRIVE 03-03-227-048
KAMIL PRYSZCZ

						PERMITS 05/01/25	5 - 05/31/25	PERMITS YEAR	TO DATE
PERMIT NUMBER	TYPE	STATUS	EST COST	ISSUED	EXPIRES	EST VALUE	FEES	EST VALUE	FEES
BR20224583	AWNG CNPY	ISSUED	3,500	05/13/25	11/09/25	0	45.00	0	45.00
DESC OF WORK:									
INSTALLING/BUIL	ING ATTACHED	COVERED	PORCH REAR						
PARTIES INVOLVED: GEN CONTRA KAMII PROPOWNER KAMII	PRYSZCZ PRYSZCZ								
APPLICATION TOTALS PROJECT TOTALS						0	45.00 45.00	0	45.00 45.00




## **PERMITS ISSUED ANALYSIS**

**MAY 2025** 

DEPARTMENT: COMMUNITY DEVELOPMEN

PROJECT : ROOF DETAIL

PROJECT : ROOF								DETAIL
APPLICATION REF E	ST COST	LOCATION OWNER			PARCEL CODE			
65794	36,369	660 CLAYMO CAROLYN MO			19-35-127-027			
	YPE IDING	STATUS ISSUED	EST COST ISSUED 36,369 05/15/25		PERMITS 05/01/25 - EST VALUE 0	- 05/31/25 FEES 45.00	PERMITS YEAF EST VALUE 0	R TO DATE FEES 45.00
PARTIES INVOLVED: GEN CONTRA FIRST HO PROPOWNER CAROLYN ROOFING FIRST HO	MCCLENDO							
APPLICATION TOTALS	224 000	33E COUTU	DANIDALL BOAD		10 20 201 002	45.00		45.00
66514	324,000	BMO HARRIS	RANDALL ROAD S N A		19-29-301-003			
	YPE OOF E PLY ROO	STATUS ISSUED OF OVER EXI	EST COST ISSUED 324,000 05/02/25	EXPIRES 10/29/25	PERMITS 05/01/25 - EST VALUE 0	- 05/31/25 FEES 102.00	PERMITS YEAF EST VALUE 0	R TO DATE FEES 102.00
PARTIES INVOLVED: PROPOWNER BMO HARR ROOFING CROWTHER		& SHEET ME	TAL INC					
APPLICATION TOTALS						102.00		102.00
66559	13,993	1911 RIDGE VAREKA, DA	FIELD AVENUE NIEL		03-05-281-005			
_	YPE OOF	STATUS ISSUED	EST COST ISSUED 13,993 05/02/25	EXPIRES 10/29/25	PERMITS 05/01/25 - EST VALUE 0	- 05/31/25 FEES 45.00	PERMITS YEAR EST VALUE 0	R TO DATE FEES 45.00
PARTIES INVOLVED: GEN CONTRA AC HOME PROPOWNER VAREKA,	CONSTRUCT							
APPLICATION TOTALS 66564	30,605	710 ASH ST KARINA LOF			19-27-330-022	45.00		45.00
					PERMITS 05/01/25 -	- 05/31/25	PERMITS YEAR	R TO DATE



74

PERMITS ISSUED ANALYSIS

PERMIT NUMBER TYPE STATUS EST COST ISSUED EXPIRES EST VALUE FEES EST VALUE FEES

MAY 2025

DEPARTMENT: COMMUNITY DEVELOPMEN

PROJECT : ROOF DETAIL

EST COST APPLICATION REF LOCATION PARCEL CODE OWNER BR20224429 ROOF 30,605 05/01/25 10/28/25 0 45.00 45.00 **ISSUED** 0 DESC OF WORK: REROOF AND RESIDE ROOF-OWENS CORNING DURANTION. SIDING-ALUMINUM VINYL PARTIES INVOLVED:

GEN CONTRA PINK ROOFING PROPOWNER KARINA LOPEZ ROOFING PINK ROOFING

APPLICATION TOTALS 45.00 45.00

66592 17,000 1220 WHITE CHAPEL LANE 03-09-102-001
VESELY. JEFFREY & ANTHONY DAVID A

PERMITS 05/01/25 - 05/31/25 PERMITS YEAR TO DATE PERMIT NUMBER **TYPE STATUS** EST COST ISSUED EXPIRES EST VALUE **FEES EST VALUE FEES** 17,000 05/05/25 11/01/25 45.00 BR20224459 ROOF ISSUED 45.00 DESC OF WORK:

TEAR OFF EXISTING ROOF AND INSTALL NEW

PARTIES INVOLVED:

GEN CONTRA RABY ROOFING INC

PROPOWNER VESELY, JEFFREY & ANTHONY DAVID A

ROOFING RABY ROOFING INC

APPLICATION TOTALS 45.00 45.00

66616 46,950 1010 EINEKE BOULEVARD 19-31-382-001

DEBORRAH LOHRMANN

PERMITS 05/01/25 - 05/31/25 PERMITS YEAR TO DATE PERMIT NUMBER TYPE STATUS EST COST ISSUED EXPIRES EST VALUE FEES EST VALUE FEES BR20224679 ROOF ISSUED 46,950 05/16/25 11/12/25 45.00 45.00

DESC OF WORK: RE-ROOF

PARTIES INVOLVED:

PROP MNGR GRAND RESERVE ALGONQUIN MASTER ASSOCIATI

PROPOWNER DEBORRAH LOHRMANN

ROOFING CHARLES COPLEY ROOFING INC

APPLICATION TOTALS 45.00 45.00

66620 46,950 1012 EINEKE BOULEVARD 19-31-382-002

VITONO ANNA

PERMITS 05/01/25 - 05/31/25 PERMITS YEAR TO DATE EST VALUE **EST VALUE** PERMIT NUMBER **TYPE** STATUS EST COST ISSUED EXPIRES FEES **FEES** BR20224680 ROOF ISSUED 46,950 05/16/25 11/12/25 45.00 45.00

DESC OF WORK: RE-ROOF

# Village of Algonquin

#### PERMITS ISSUED ANALYSIS

MAY 2025

DEPARTMENT: COMMUNITY DEVELOPMEN

PROJECT : ROOF DETAIL

APPLICATION REF EST COST LOCATION PARCEL CODE OWNER PARTIES INVOLVED: PROP MNGR GRAND RESERVE ALGONQUIN MASTER ASSOCIATI PROPOWNER VITONO ANNA ROOFING CHARLES COPLEY ROOFING INC 45.00 45.00 APPLICATION TOTALS 66622 46.950 1014 EINEKE BOULEVARD 19-31-382-003 DAN A SHAW PERMITS 05/01/25 - 05/31/25 PERMITS YEAR TO DATE PERMIT NUMBER **FEES TYPE STATUS** EST COST ISSUED EXPIRES EST VALUE FEES **EST VALUE** BR20224681 46.950 05/16/25 11/12/25 45.00 45.00 ROOF ISSUED DESC OF WORK: RE-ROOF PARTIES INVOLVED: PROP MNGR GRAND RESERVE ALGONQUIN MASTER ASSOCIATI PROPOWNER DAN A SHAW ROOFING CHARLES COPLEY ROOFING INC APPLICATION TOTALS 45.00 45.00 66623 46,950 1016 EINEKE BOULEVARD 19-31-382-004 ROBERT G EYERLY PERMITS 05/01/25 - 05/31/25 PERMITS YEAR TO DATE EST COST ISSUED EXPIRES EST VALUE FST VALUE PERMIT NUMBER TYPE STATUS FEES **FFFS** BR20224682 ROOF ISSUED 46,950 05/16/25 11/12/25 45.00 45.00 DESC OF WORK: RE - ROOF PARTIES INVOLVED: PROP MNGR GRAND RESERVE ALGONQUIN MASTER ASSOCIATI PROPOWNER ROBERT G EYERLY ROOFING CHARLES COPLEY ROOFING INC

APPLICATION TOTALS 45.00 45.00

66642 40,274 791 FOXGLOVE DRIVE 18-36-252-008

KATHLEEN GONZALEZ

PERMITS 05/01/25 - 05/31/25 PERMITS YEAR TO DATE PERMIT NUMBER **TYPE STATUS** EST COST ISSUED EXPIRES **EST VALUE FEES EST VALUE FEES** 40.274 05/07/25 11/03/25 BR20224479 ROOF ISSUED 45.00 45.00


DESC OF WORK:

TEAR OFF AND RE-ROOF

PARTIES INVOLVED:

GEN CONTRA NEW AMERICAN HOME IMPROVEMENT

PROPOWNER KATHLEEN GONZALEZ



#### **PERMITS ISSUED ANALYSIS**

ROOFING NEW AMERICAN HOME IMPROVEMENT

MAY 2025

DEPARTMENT: COMMUNITY DEVELOPMEN

PROJECT : ROOF DETAIL

ROJECT . ROOT							DETAIL
PPLICATION REF	EST COST	LOCATION OWNER		PARCEL CODE			
PPLICATION TOTALS					45.00		45.00
6676	18,750	227 LA FO	X RIVER DRIVE	19-34-161-007			
	,	TAYLOR KE	LLER				
				PERMITS 05/01/25	- 05/31/25	PERMITS YEAR	R TO DATE
ERMIT NUMBER	TYPE	STATUS	EST COST ISSUED EXPIRES	EST VALUE	FEES	EST VALUE	FEE
20224532 DESC OF WORK:	ROOF	ISSUED	18,750 05/07/25 11/03/25	0	45.00	U	45.0
INSTALL NEW ROOF	:						
PARTIES INVOLVED:							
GEN CONTRA BUD I							
PROPOWNER TAYLO	OR KELLER CHRKE CO						
	TINKL CO				45.00		
PLICATION TOTALS	26 000	030 REDWO		19-35-277-012	45.00		45.0
709	26,000	930 REDWO	JUANITO M	19-33-277-012			
		6/10/1220	36,2.16		25 (24 (25		
RMIT NUMBER	TYPE	STATUS	EST COST ISSUED EXPIRES	PERMITS 05/01/25 EST VALUE	- 05/31/25 FEES	PERMITS YEAR EST VALUE	R TO DATE FEE
20224576	ROOF	ISSUED	26,000 05/13/25 11/09/25	0	45.00	0	45.0
DESC OF WORK:  REMOVE AND REPLA	CE BOOE TA	ICTALL LAMTI	NATED IMPACT				
RESISTANT SHINGL		NSTALL LAMIT	NATED IMPACT				
PARTIES INVOLVED:							
GEN CONTRA RZG R PROPOWNER CASTI			INC				
		ING GUTTERS	INC				
PLICATION TOTALS					45.00		45.0
754	18.900	1491 FOST	ER CIRCLE	03-05-427-014	13.00		13.0
	, , , , , , , , , , , , , , , , , , , ,	WANSEKERA	HEMANTHA R				
				PERMITS 05/01/25	- 05/31/25	PERMITS YEAR	R TO DATE
RMIT NUMBER	TYPE	STATUS	EST COST ISSUED EXPIRES	EST VALUE	FEES	EST VALUE	FEE
20224701 20224702	ROOF WINDOWS	ISSUED ISSUED	18,900 05/20/25 11/16/25 18,900 05/20/25 11/16/25	0	45.00 45.00	0	45.0 45.0
DESC OF WORK:			, , , , , , ,	v	13.00	· ·	.5.0
	3 VELUX SI	(YLIGHTS WI	TH SOLAR PANEL BLINDS				
SEE TEXT PARTIES INVOLVED:							
GEN CONTRA A&D F	IOME IMPROVE	EMENT					
PROPOWNER WANSE	KERA HEMAN	ΓHA R					

Report generated: 06/04/2025 11:50 User: hlee Program ID: pipiarpt

A&D HOME IMPROVEMENT

ROOFING

APPLICATION TOTALS

Page

90.00

76

90.00



77

## **PERMITS ISSUED ANALYSIS**


60,000 715 NORTH HARRISON STREET

GORE JOSEPH J, CRAWFORD NANCY M

19-27-453-011

					PERMITS 05/01/25	_ 05/21/25	PERMITS YEAR	TO DATE
PERMIT NUMBER	TYPE	STATUS	EST COST ISSUED	EXPIRES	EST VALUE	FEES	EST VALUE	FEES
DEPARTMENT: COMMUNITY	/ DEVELORM	-N		MAY 2025				
PROJECT : ROOF	I DEVELOPM	_IN						DETAIL
APPLICATION REF	EST COST	LOCATION			PARCEL CODE			
APPLICATION REF	EST COST	OWNER			PARCEL CODE			
BR20224699 BR20224700	ROOF SIDING	ISSUED ISSUED	60,000 05/20/ 60,000 05/20/		0	45.00 45.00	0	45.00 45.00
DESC OF WORK:	SIDING	1220ED	00,000 03/20/	23 11/10/23	U	43.00	U	43.00
RE-ROOF AND SIDIN	NG							
PARTIES INVOLVED:								
GEN CONTRA SUNRIS			UCV. M					
PROPOWNER GORE : ROOFING SUNRIS	SE EXTERIO		NCY M					
ADDITION TOTALS						90.00		90.00
APPLICATION TOTALS 66763	15.696	1311 IVY I	ANE		19-35-431-010	90.00		90.00
307 03	13,030	DEMETRIOU			13 33 131 010			
					PERMITS 05/01/25	- 05/31/25	PERMITS YEAR	TO DATE
PERMIT NUMBER	TYPE	STATUS	EST COST ISSUED		EST VALUE	FEES	EST VALUE	FEES
BR20224722 DESC OF WORK:	ROOF	ISSUED	15,696 05/21/	25 11/17/25	0	45.00	0	45.00
RE-ROOF								
PARTIES INVOLVED:								
PROPOWNER DEMET								
ROOFING JERRY	NEWMAN RO	OFING REMODI	ELING INC					
APPLICATION TOTALS						45.00		45.00
66774	9,255	1150 GREEN	NRIDGE AVENUE		03-03-229-025			
		SAWCZUK, I	DANIEL J					
PERMIT NUMBER	TYPE	STATUS	EST COST ISSUED	EXPIRES	PERMITS 05/01/25 · EST VALUE	- 05/31/25 FEES	PERMITS YEAR EST VALUE	TO DATE FEES
BR20224720	ROOF	ISSUED	9,255 05/21/		0	45.00	0	45.00
DESC OF WORK: REROOF HOUSE								
KEROOF HOUSE								
PARTIES INVOLVED: GEN CONTRA AMB RO	OCETNIC AND	SUEETMETAI	SEDVICES					
PROPOWNER SAWCZU	JK, DANIEL	J						
ROOFING AMB RO	OOFING AND	SHEETMETAL	SERVICES					
APPLICATION TOTALS						45.00		45.00
66799	14,000	850 PROVII		-	19-32-277-010			
		KELPINSKI	, THOMAS GERALDIN	E				

Report generated: 06/04/2025 11:50 User: hlee Program ID: pipiarpt Page



#### PERMITS ISSUED ANALYSIS

PERMITS 05/01/25 - 05/31/25 PERMITS YEAR TO DATE

PERMIT NUMBER TYPE STATUS EST COST ISSUED EXPIRES EST VALUE FEES EST VALUE FEES

MAY 2025

DEPARTMENT: COMMUNITY DEVELOPMEN

PROJECT : ROOF DETAIL

APPLICATION REF EST COST LOCATION PARCEL CODE

OWNER

BR20224775 ROOF ISSUED 14,000 05/27/25 11/23/25 0 45.00 0 45.00

DESC OF WORK:

REMOVE AND REPLACE ROOF

PARTIES INVOLVED:

GEN CONTRA TOTAL MIDWEST CONSTRUCTION INC PROPOWNER KELPINSKI, THOMAS GERALDINE ROOFING TOTAL MIDWEST CONSTRUCTION INC

APPLICATION TOTALS 45.00 45.00

66819 16,395 585 TANGLEWOOD COURT 19-26-354-002 MICHAEL R SOSINE

PERMITS 05/01/25 - 05/31/25 PERMITS YEAR TO DATE PERMIT NUMBER **TYPE STATUS** EST COST ISSUED EXPIRES EST VALUE FEES 45.00 **EST VALUE FEES** 16,395 05/30/25 11/26/25 BR20224813 45.00 ROOF ISSUED DESC OF WORK: REMOVE AND REPLACE ROOF PARTIES INVOLVED: GEN CONTRA W BROTHERS ROOFING INC PROPOWNER MICHAEL R SOSINE ROOFING W BROTHERS ROOFING INC APPLICATION TOTALS 45.00 45.00 PROJECT TOTALS 0 957.00 0 957.00



#### **PERMITS ISSUED ANALYSIS**

**MAY 2025** 

DEPARTMENT: COMMUNITY DEVELOPMEN

PROJECT : SIDING DETAIL

							DETAIL
APPLICATION REF	EST COST	LOCATION OWNER		PARCEL CODE			
66513	15,000		GILLILAN WAY	19-35-376-008			
	, , , , , , , , , , , , , , , , , , , ,		A MINH/HANH HIEN				
				PERMITS 05/01/25 -	- 05/31/25	PERMITS YEAR	TO DATE
PERMIT NUMBER	TYPE	STATUS	EST COST ISSUED EXPIRES	EST VALUE	FEES	EST VALUE	FEES
BR20224574	SIDING	ISSUED	15,000 05/12/25 11/08/25	0	45.00	0	45.00
DESC OF WORK: BRICK REPLACEMNE	T ON THE ER	ONT EACADE	OF HOUSE				
BRICK REFEACEMINE	I ON THE FR	ONT FACADE	OF HOUSE				
PARTIES INVOLVED: GEN CONTRA MONAF PROPOWNER DOAN			LC				
	, ,,,,,,,,,,,,,,,,,,,,,,,,,,,,,,,,,,,,,				45.00		45.00
APPLICATION TOTALS	FO 0F3	1040 0101		02 05 202 000	45.00		45.00
66617	50,953		ERDALE LANE W TODD & ELIZABETH K	03-05-203-008			
		,					
DEBMIT NUMBER	TVDE	CTATUC	FET COST ISSUED EVELPES	PERMITS 05/01/25 -	- 05/31/25 FEES	PERMITS YEAR	
PERMIT NUMBER BR20224471	TYPE SIDING	STATUS ISSUED	EST COST ISSUED EXPIRES 50.953 05/06/25 11/02/25	EST VALUE 0	45.00	EST VALUE 0	FEES 45.00
DESC OF WORK:			, , , , , , , , , , , , , , , , , , , ,	·	.5.00	·	.5100
SIDING REPLACEME	ENT, GUTTERS	AND DOWNS	POUTS				
PARTIES INVOLVED: GEN CONTRA STRAF PROPOWNER ELLIC							
GEN CONTRA STRAF					45.00		45.00
GEN CONTRA STRAF PROPOWNER ELLIC		& ELIZABET  2660 HARN	H K ISH DRIVE	19-31-326-003	45.00		45.00
GEN CONTRA STRAF PROPOWNER ELLIC APPLICATION TOTALS	OTT, W TODD	& ELIZABET	H K ISH DRIVE	19-31-326-003	45.00		45.00
GEN CONTRA STRAF PROPOWNER ELLIC APPLICATION TOTALS	OTT, W TODD	& ELIZABET  2660 HARN	H K ISH DRIVE			PERMITS YEAR	
GEN CONTRA STRAF PROPOWNER ELLIC  APPLICATION TOTALS 66652  PERMIT NUMBER	5,000 TYPE	& ELIZABET  2660 HARN ANDREW BA  STATUS	H K  ISH DRIVE UER  EST COST ISSUED EXPIRES	PERMITS 05/01/25 - EST VALUE	- 05/31/25 FEES	EST VALUE	TO DATE FEES
GEN CONTRA STRAF PROPOWNER ELLIC  APPLICATION TOTALS 66652  PERMIT NUMBER BR20224533	5,000	& ELIZABET  2660 HARN ANDREW BA	H K ISH DRIVE UER	PERMITS 05/01/25 -	- 05/31/25		TO DATE
GEN CONTRA STRAF PROPOWNER ELLIC APPLICATION TOTALS 66652  PERMIT NUMBER BR20224533 DESC OF WORK:	5,000  TYPE SIDING	& ELIZABET  2660 HARN ANDREW BA  STATUS ISSUED	H K  ISH DRIVE UER  EST COST ISSUED EXPIRES 5,000 05/07/25 11/03/25	PERMITS 05/01/25 - EST VALUE	- 05/31/25 FEES	EST VALUE	TO DATE FEES
GEN CONTRA STRAF PROPOWNER ELLIC  APPLICATION TOTALS 66652  PERMIT NUMBER BR20224533 DESC OF WORK: REPLACE VINYL SI	5,000  TYPE SIDING	& ELIZABET  2660 HARN ANDREW BA  STATUS ISSUED	H K  ISH DRIVE UER  EST COST ISSUED EXPIRES	PERMITS 05/01/25 - EST VALUE	- 05/31/25 FEES	EST VALUE	TO DATE FEES
GEN CONTRA STRAF PROPOWNER ELLIC APPLICATION TOTALS 66652  PERMIT NUMBER BR20224533 DESC OF WORK:	5,000  TYPE SIDING  EDING AND TR	& ELIZABET  2660 HARN ANDREW BA  STATUS ISSUED	H K  ISH DRIVE UER  EST COST ISSUED EXPIRES 5,000 05/07/25 11/03/25	PERMITS 05/01/25 - EST VALUE	- 05/31/25 FEES	EST VALUE	TO DATE FEES
GEN CONTRA STRAF PROPOWNER ELLIC  APPLICATION TOTALS  66652  PERMIT NUMBER  BR20224533  DESC OF WORK: REPLACE VINYL SI  PARTIES INVOLVED: GEN CONTRA ANDRE PROPOWNER ANDRE	5,000  TYPE SIDING  EDING AND TR	& ELIZABET  2660 HARN ANDREW BA  STATUS ISSUED	H K  ISH DRIVE UER  EST COST ISSUED EXPIRES 5,000 05/07/25 11/03/25	PERMITS 05/01/25 - EST VALUE	- 05/31/25 FEES 45.00	EST VALUE	TO DATE FEES 45.00
GEN CONTRA STRAF PROPOWNER ELLIC  APPLICATION TOTALS 66652  PERMIT NUMBER BR20224533 DESC OF WORK: REPLACE VINYL SI PARTIES INVOLVED: GEN CONTRA ANDRE	TYPE SIDING EDING AND TR	& ELIZABET  2660 HARN ANDREW BA  STATUS ISSUED	H K  ISH DRIVE UER  EST COST ISSUED EXPIRES 5,000 05/07/25 11/03/25 WINDOWS AND DOORS	PERMITS 05/01/25 - EST VALUE	- 05/31/25 FEES	EST VALUE	TO DATE FEES
GEN CONTRA STRAF PROPOWNER ELLIC  APPLICATION TOTALS  66652  PERMIT NUMBER BR20224533 DESC OF WORK: REPLACE VINYL SI PARTIES INVOLVED: GEN CONTRA ANDRE PROPOWNER ANDRE	TYPE SIDING EDING AND TR	& ELIZABET  2660 HARN ANDREW BA  STATUS ISSUED  IP AROUND	H K  ISH DRIVE UER  EST COST ISSUED EXPIRES 5,000 05/07/25 11/03/25 WINDOWS AND DOORS	PERMITS 05/01/25 - EST VALUE 0	- 05/31/25 FEES 45.00	EST VALUE	TO DATE FEES 45.00
GEN CONTRA STRAF PROPOWNER ELLIC  APPLICATION TOTALS  66652  PERMIT NUMBER BR20224533 DESC OF WORK: REPLACE VINYL SI PARTIES INVOLVED: GEN CONTRA ANDRE PROPOWNER ANDRE	TYPE SIDING EDING AND TR	& ELIZABET  2660 HARN ANDREW BA  STATUS ISSUED  IP AROUND	H K  ISH DRIVE UER  EST COST ISSUED EXPIRES 5,000 05/07/25 11/03/25 WINDOWS AND DOORS  ER LANE	PERMITS 05/01/25 - EST VALUE 0	- 05/31/25 FEES 45.00	EST VALUE O	TO DATE FEES 45.00
GEN CONTRA STRAF PROPOWNER ELLIC  APPLICATION TOTALS  66652  PERMIT NUMBER BR20224533 DESC OF WORK: REPLACE VINYL SI PARTIES INVOLVED: GEN CONTRA ANDRE PROPOWNER ANDRE	TYPE SIDING EDING AND TR	& ELIZABET  2660 HARN ANDREW BA  STATUS ISSUED  IP AROUND	H K  ISH DRIVE UER  EST COST ISSUED EXPIRES 5,000 05/07/25 11/03/25 WINDOWS AND DOORS  ER LANE	PERMITS 05/01/25 - EST VALUE 0	- 05/31/25 FEES 45.00	EST VALUE	TO DATE FEES 45.00
GEN CONTRA STRAF PROPOWNER ELLIC  APPLICATION TOTALS 66652  PERMIT NUMBER BR20224533 DESC OF WORK: REPLACE VINYL SI PARTIES INVOLVED: GEN CONTRA ANDRE PROPOWNER ANDRE APPLICATION TOTALS 66689	TYPE SIDING EDING AND TREW BAUER S5,700	& ELIZABET  2660 HARN ANDREW BA  STATUS ISSUED  IP AROUND  1861 COOP VAN CLEAV	H K  ISH DRIVE UER  EST COST ISSUED EXPIRES 5,000 05/07/25 11/03/25 WINDOWS AND DOORS  ER LANE E, TIMOTHY & DENISE	PERMITS 05/01/25 - EST VALUE 0 0 03-08-204-005	- 05/31/25 FEES 45.00 45.00	EST VALUE 0	TO DATE FEES 45.00  45.00

Report generated: 06/04/2025 11:50 hlee Program ID: pipiarpt

Page

79



#### **PERMITS ISSUED ANALYSIS**

DESC OF WORK:

TEAR OFF AND RE-SIDE, NEW FASCIA AND SOFFITS, NEW GUTTERS AND DOWNSPOUT. 1 HALF ROUND BATHROOM WINDOW

MAY 2025

DEPARTMENT: COMMUNITY DEVELOPMEN

PROJECT : SIDING DETAIL

APPLICATION REF	EST COST	LOCATION OWNER			PARCEL CODE			
PARTIES INVOLVED: GEN CONTRA FIJI PROPOWNER VAN			SE					
APPLICATION TOTALS						45.00		45.00
66808	9,382	1444 SEMIN	IOLE ROAD		19-26-152-020			
		TMG GRP LI	.C					
					PERMITS 05/01/25	- 05/31/25	PERMITS YE	EAR TO DATE
PERMIT NUMBER	TYPE	STATUS	EST COST ISSUED	EXPIRES	EST VALUE	FEES	EST VALUE	FEES
BR20224809	SIDING	ISSUED	9,382 05/30/25	11/26/25	0	45.00	0	45.00
DESC OF WORK:								
REPLACE GARAGE	SIDING, GARA	GE WINDOW,	AND GARAGE ROOF					
PARTIES INVOLVED: GEN CONTRA MEGA PROPOWNER TMG	PROS							
APPLICATION TOTALS						45.00		45.00
66821	3,500	611 KIRKLA			19-32-201-016			
		JESSICA AF	RANDA					

					PERMITS 05/01/25	- 05/31/25	PERMITS YEAR	TO DATE
PERMIT NUMBER	TYPE	STATUS	EST COST ISSUED	EXPIRES	EST VALUE	FEES	EST VALUE	FEES
BR20224805	SIDING	ISSUED	3,500 05/29/25	5 11/25/25	0	45.00	0	45.00
BR20224806	WINDOWS	ISSUED	3,500 05/29/25	5 11/25/25	0	45.00	0	45.00
DESC OF WORK:								
REPLACE SIDING ON	FRONT HOME	E AND REPL	ACE 2 WINDOWS					
PARTIES INVOLVED: GEN CONTRA JESSIC PROPOWNER JESSIC	A ARANDA A ARANDA							
APPLICATION TOTALS					_	90.00	_	90.00
PROJECT TOTALS					0	315.00	0	315.00

Report generated: 06/04/2025 11:50 hlee Program ID: pipiarpt



#### **PERMITS ISSUED ANALYSIS**

**MAY 2025** 

DEPARTMENT: COMMUNITY DEVELOPMEN

PROJECT : DOORS DETAIL

APPLICATION REF EST COST LOCATION PARCEL CODE
OWNER
65933 5,000 3811 WINTERGREEN TERRACE 18-36-179-002

DANIEL ROEBKE

PERMITS 05/01/25 - 05/31/25 PERMITS YEAR TO DATE EST VALUE FEES PERMIT NUMBER **TYPE STATUS** EST COST ISSUED EXPIRES **FEES EST VALUE** BR20224565 5,000 05/12/25 11/08/25 45.00 45.00 DOOR **ISSUED** 

DESC OF WORK:

REPLACE FRONT ENTRY DOOR, LIKE FOR LIKE

PARTIES INVOLVED:

GEN CONTRA HOME DEPOT USA PROPOWNER DANIEL ROEBKE

APPLICATION TOTALS 45.00 45.00

66480 5,700 3 BENTON COURT 18-26-426-046

JEFFREY A ZERWER

PERMITS 05/01/25 -05/31/25 PERMITS YEAR TO DATE PERMIT NUMBER TYPE STATUS EST COST ISSUED EXPIRES EST VALUE FEES **EST VALUE** FEES BR20224457 DOOR **ISSUED** 5,700 05/05/25 11/01/25 45.00 45.00

DESC OF WORK:

REPLACE 1 PATIO DOOR-NO SIZE CHANGE

PARTIES INVOLVED:

GEN CONTRA RENEWAL BY ANDERSON PROPOWNER JEFFREY A ZERWER

APPLICATION TOTALS 45.00 45.00

66597 3,700 920 SUSAN COURT 19-34-478-022
KANNER CYNTHIA GARY

PERMITS 05/01/25 - 05/31/25 PERMITS YEAR TO DATE EST COST ISSUED EXPIRES PERMIT NUMBER TYPE **STATUS** EST VALUE FEES **EST VALUE** FEES BR20224558 DOOR **ISSUED** 3,700 05/09/25 11/05/25 45.00 45.00

DESC OF WORK:

PATIO DOOR REPLACEMENT

PARTIES INVOLVED:

GEN CONTRA RF INSTALLATIONS LLC PROPOWNER KANNER CYNTHIA GARY


APPLICATION TOTALS 45.00 45.00

66658 6,600 300 STONEY BROOK COURT 19-28-353-010

DAVID HOWARD

PERMITS 05/01/25 - 05/31/25 PERMITS YEAR TO DATE PERMIT NUMBER **TYPE STATUS** EST COST ISSUED EXPIRES **EST VALUE FEES EST VALUE** FEES BR20224481 DOOR ISSUED 6,600 05/07/25 11/03/25 0 45.00 0 45.00

Report generated: 06/04/2025 11:50 User: hlee Program ID: pipiarpt



#### PERMITS ISSUED ANALYSIS

DESC OF WORK:

LIKE FOR LIKE SLIDING GLASS DOOR REPLACEMENT. NO CHANGE

IN SIZE OR ROUGH OPENING

MAY 2025

DEPARTMENT: COMMUNITY DEVELOPMEN

PROJECT : DOORS DETAIL

APPLICATION REF EST COST LOCATION PARCEL CODE **OWNER** PARTIES INVOLVED: GEN CONTRA WARMDREAMS HOME REMODELING PROPOWNER DAVID HOWARD APPLICATION TOTALS 45.00 45.00 66680 10,000 3 COVINGTON COURT 19-30-303-012 LORI RANDAZZO PERMITS 05/01/25 - 05/31/25 PERMITS YEAR TO DATE PERMIT NUMBER FEES EST VALUE **TYPE** STATUS EST COST ISSUED EXPIRES EST VALUE **FEES** BR20224564 DOOR **ISSUED** 10,000 05/12/25 11/08/25 0 45.00 0 45.00 DESC OF WORK: REPLACE FRONT DOOR. DOUBLE DOOR WITH 2 SIDELIGHTS PARTIES INVOLVED: GEN CONTRA DOORS 4 YOU PROPOWNER LORI RANDAZZO 45.00 45.00 APPLICATION TOTALS 66685 2,123 201 CLAY STREET 19-34-184-001 JOHN PUSATERA PERMITS 05/01/25 - 05/31/25 PERMITS YEAR TO DATE PERMIT NUMBER EST COST ISSUED EXPIRES **EST VALUE TYPE STATUS** EST VALUE **FEES FEES** BR20224592 2,123 05/14/25 11/10/25 45.00 45.00 ISSUED DOOR DESC OF WORK: REPLACE BACK DOOR AND SCREEN DOOR PARTIES INVOLVED: GEN CONTRA HOME DEPOT USA PROPOWNER JOHN PUSATERA APPLICATION TOTALS 45.00 45.00 66705 7,526 1321 SURREY COURT 19-33-326-040

MELGOSA, RALPH W ERIN M

PERMITS 05/01/25 - 05/31/25 PERMITS YEAR TO DATE PERMIT NUMBER **TYPE STATUS** EST COST ISSUED EXPIRES EST VALUE **FEES EST VALUE** FEES 7,526 05/22/25 11/18/25 45.00 BR20224760 DOOR **ISSUED** 45.00

DESC OF WORK:

ONE ENTRY DOOR REPLACEMENT LIKE FOR LIKE

PARTIES INVOLVED:

GEN CONTRA INSTALL PARTNERS LLC PROPOWNER MELGOSA, RALPH W ERIN M

Report generated: 06/04/2025 11:50 h1ee User: Program ID: pipiarpt



45.00

0

#### PERMITS ISSUED ANALYSIS

**APPLICATION TOTALS** 45.00 45.00 MAY 2025

DEPARTMENT: COMMUNITY DEVELOPMEN

PROJECT : DOORS **DETAIL** 

APPLICATION REF EST COST LOCATION PARCEL CODE **OWNER** 3,000 1831 WHITE OAK DRIVE 03-05-202-006 66707

PEREZ, JUAN C & KELLY A

05/31/25 PERMITS 05/01/25 -PERMITS YEAR TO DATE STATUS EST COST ISSUED EXPIRES EST VALUE **FEES** PERMIT NUMBER **TYPE** EST VALUE FEES 45.00 BR20224568 3,000 05/12/25 11/08/25 45.00 DOOR **ISSUED** 

DESC OF WORK: FRONT DOOR REPLACEMENT

PARTIES INVOLVED:

GEN CONTRA RF INSTALLATIONS LLC PROPOWNER PEREZ. JUAN C & KELLY A

45.00 45.00 APPLICATION TOTALS

66740 2,700 345 KIRKLAND DRIVE 19-29-456-005 FRANTIK GARY DIONNE TRUST

PERMITS 05/01/25 - 05/31/25 PERMITS YEAR TO DATE PERMIT NUMBER TYPE STATUS EST COST ISSUED EXPIRES EST VALUE FEES **EST VALUE** FEES BR20224627 DOOR **ISSUED** 2,700 05/14/25 11/10/25 45.00 45.00

DESC OF WORK:

REPLACE BACK PATIO DOOR

PARTIES INVOLVED:

GEN CONTRA HOME DEPOT USA

PROPOWNER FRANTIK GARY DIONNE TRUST

APPLICATION TOTALS 45.00 45.00

66751 41,500 812 OCEOLA DRIVE 19-34-357-006 VODICKA GLEN A BRENDA C

PERMITS 05/01/25 - 05/31/25 PERMITS YEAR TO DATE PERMIT NUMBER **TYPE STATUS** EST COST ISSUED EXPIRES EST VALUE FEES **EST VALUE** BR20224703 BR20224704 41,500 05/20/25 11/16/25 SIDING ISSUED 45.00

41,500 05/20/25 11/16/25

DESC OF WORK:

REMOVE AND REPLACE 6 SLIDING PATIO DOORS USING EXISTING OPENINGS. VINYL REPLACEMENT REAR OF HOME FIRST FLOOR

**ISSUED** 

PARTIES INVOLVED:

GEN CONTRA GREAT DAY IMPROVEMENTS DBA UNIVERSAL WIN

PROPOWNER VODICKA GLEN A BRENDA C

DOOR

90.00 90.00 APPLICATION TOTALS

170 ABERDEEN DRIVE 66772 3,000 19-29-402-011

DECKER, MICHAEL W LORI J

PERMITS 05/01/25 - 05/31/25 PERMITS YEAR TO DATE

0

**FEES** 

45.00

45.00



PERMITS ISSUED ANALYSIS

PERMIT NUMBER TYPE STATUS EST COST ISSUED EXPIRES EST VALUE FEES EST VALUE FEES

MAY 2025

DEPARTMENT: COMMUNITY DEVELOPMEN

GEN CONTRA HOME DEPOT USA

PROJECT : DOORS DETAIL

APPLICATION REF EST COST LOCATION PARCEL CODE OWNER BR20224758 DOOR 3.000 05/22/25 11/18/25 0 45.00 45.00 **ISSUED** 0 DESC OF WORK: REPLACE EXISTING SLIDING GLASS PATIO DOOR ANDERSEN 70 1/2'' X 79 1/2" 200 SERIES BLACK LEFT HAND PARTIES INVOLVED: GEN CONTRA RF INSTALLATION LLC PROPOWNER DECKER, MICHAEL W LORI J 45.00 45.00 APPLICATION TOTALS

APPLICATION TOTALS

43.00

43.00

66784 5,571 10 DORCHESTER COURT 03-05-254-021
TORRES, RAMON

PERMITS 05/01/25 - 05/31/25 PERMITS YEAR TO DATE PERMIT NUMBER TYPE **STATUS** EST COST ISSUED EXPIRES **EST VALUE FEES EST VALUE FEES** BR20224776 45.00 5.571 05/27/25 11/23/25 DOOR **ISSUED** 45.00 DESC OF WORK: REMOVE AND REPLACE 1 PATIO DOOR LIKE FOR LIKE NO STRUCTURAL CHANGES PARTIES INVOLVED:

PROPOWNER TORRES, RAMON

APPLICATION TOTALS

45.00

45.00

66800 2.000 340 GLENWOOD COURT 19-28-351-016

MELODIE MESIANO

PERMITS 05/01/25 - 05/31/25 PERMITS YEAR TO DATE PERMIT NUMBER EST COST ISSUED EXPIRES FEES **TYPE STATUS EST VALUE** FEES **EST VALUE** BR20224804 45.00 2,000 05/29/25 11/25/25 DOOR **ISSUED** 45.00 DESC OF WORK: REPLACE 72"X80" SLIDING GLASS DOOR PARTIES INVOLVED: GEN CONTRA SMART FULL PROPOWNER MELODIE MESIANO APPLICATION TOTALS 45.00 45.00

0

630.00

0

630.00

84

Report generated: 06/04/2025 11:50
User: hlee Page

User: hlee Program ID: pipiarpt

PROJECT TOTALS



#### PERMITS ISSUED ANALYSIS

**MAY 2025** 

DEPARTMENT: COMMUNITY DEVELOPMEN

PROJECT : WINDOWS **DETAIL** 

APPLICATION REF EST COST LOCATION PARCEL CODE OWNER 4 EDGEBROOK COURT 19-30-451-052 66256 AMANDA ABEL

PERMITS 05/01/25 - 05/31/25 PERMITS YEAR TO DATE EST VALUE FEES PERMIT NUMBER **TYPE STATUS** EST COST ISSUED FXPTRFS **FEES EST VALUE** 5,154 05/02/25 10/29/25 45.00 45.00 BR20224442 WINDOWS **ISSUED** 

DESC OF WORK:

REPLACING 2 WINDOWS, LIKE FOR LIKE. NO CHANGE IN SIZE

PARTIES INVOLVED:

GEN CONTRA WARMDREAMS HOME REMODELING PROPOWNER AMANDA ABEL

45.00 45.00 APPLICATION TOTALS 66355 21,196 1630 HIGHMEADOW LANE 03-08-227-011

ASHLEY MORAN

PERMITS 05/01/25 -05/31/25 PERMITS YEAR TO DATE PERMIT NUMBER TYPE STATUS EST COST ISSUED EXPIRES EST VALUE **FEES EST VALUE** FEES BR20224552 WINDOWS ISSUED 21,196 05/09/25 11/05/25 130.00 130.00

DESC OF WORK:

REPLACE 13 WINDOWS. LIKE FOR LIKE

PARTIES INVOLVED:

GEN CONTRA LAKE COOK EXTERIORS PROPOWNER ASHLEY MORAN

APPLICATION TOTALS

130.00 130.00 66394 11,000 3621 WINTERGREEN TERRACE 18-36-279-002

KLEMENT, BRIAN KENNETH

PERMITS 05/01/25 - 05/31/25 PERMITS YEAR TO DATE PERMIT NUMBER TYPE STATUS EST COST ISSUED EXPIRES EST VALUE **FEES** EST VALUE FEES BR20224534 11,000 05/08/25 11/04/25 110.00 110.00 WINDOWS ISSUED

DESC OF WORK:

REPLACING 11 WINDOWS IN FRONT OF HOUSE AND BACK PATIO

SLIDING GLASS DOOR

PARTIES INVOLVED:

GEN CONTRA OLSON WINDOWS DOORS SIDING

PROPOWNER KLEMENT, BRIAN KENNETH

110.00 APPLICATION TOTALS 110.00

66511 1190 STONEGATE ROAD 19-32-178-021 7,700

KEITH SCOTTI

PERMITS 05/01/25 - 05/31/25 PERMITS YEAR TO DATE PERMIT NUMBER **TYPE STATUS** EST COST ISSUED **EST VALUE FEES EST VALUE** FEES BR20224780 WINDOWS **ISSUED** 7,700 05/27/25 11/23/25 0 110.00 0 110.00



#### PERMITS ISSUED ANALYSIS

DESC OF WORK:

REPLACE 11 WINDOWS. WHITE IN AND WHITE OUT WITH LOWE GLASS

WITH ARGON, HALD SCREENS

MAY 2025

DEPARTMENT: COMMUNITY DEVELOPMEN

PROJECT : WINDOWS DETAIL

APPLICATION REF EST COST LOCATION PARCEL CODE **OWNER** PARTIES INVOLVED: GEN CONTRA JACOBS 1 CONSTRUCTION PROPOWNER KEITH SCOTTI APPLICATION TOTALS 110.00 110.00 12,058 700 WEBSTER STREET 19-34-404-008 66575 MASELLA SAM/NANCY PERMITS 05/01/25 - 05/31/25 PERMITS YEAR TO DATE FEES PERMIT NUMBER **TYPE** STATUS EST COST ISSUED EXPIRES EST VALUE EST VALUE **FEES** BR20224430 WINDOWS **ISSUED** 12,058 05/01/25 10/28/25 0 80.00 0 80.00 DESC OF WORK: REMOVE AND REPLACE 8 WINDOWS. LIKE W/LIKE NO STRUCTURAL CHANGES PARTIES INVOLVED: GEN CONTRA WINDOW NATION PROPOWNER MASELLA SAM/NANCY APPLICATION TOTALS 80.00 80.00 12,185 2493 STONEGATE ROAD 66580 03-08-153-039 LISA MITCHELL PERMITS 05/01/25 - 05/31/25 PERMITS YEAR TO DATE PERMIT NUMBER EST COST ISSUED EXPIRES **EST VALUE TYPE STATUS EST VALUE FEES FEES** 50.00 BR20224431 12,185 05/01/25 10/28/25 50.00 WINDOWS ISSUED DESC OF WORK: REPLACE 5 WINDOWS, LIKE FOR LIKE PARTIES INVOLVED: GEN CONTRA INSTALL PARTNERS LLC PROPOWNER LISA MITCHELL APPLICATION TOTALS 50.00 50.00 66589 18,000 2 WILLOUGHBY COURT 03-05-276-014 VINCENT, MAURICE & MEGAN PERMITS 05/01/25 - 05/31/25 PERMITS YEAR TO DATE

PERMIT NUMBER **TYPE STATUS** EST COST ISSUED EXPIRES EST VALUE **FEES EST VALUE** FEES BR20224569 18,000 05/12/25 11/08/25 240.00 WINDOWS **ISSUED** 240.00

DESC OF WORK:

REPLACING 24 WINDOWS

PARTIES INVOLVED:

GEN CONTRA CLIMATE GUARD PROPOWNER VINCENT, MAURICE & MEGAN

Report generated: 06/04/2025 11:50 h1ee User: Program ID: pipiarpt



#### PERMITS ISSUED ANALYSIS

**APPLICATION TOTALS 240.00**MAY 2025

DEPARTMENT: COMMUNITY DEVELOPMEN

PROJECT : WINDOWS DETAIL

APPLICATION REF EST COST LOCATION PARCEL CODE

OWNER

66602 3,320 681 WOODS CREEK LANE 19-31-128-009

CORRINE GERSTMAYR

05/31/25 PERMITS 05/01/25 -PERMITS YEAR TO DATE PERMIT NUMBER TYPE STATUS EST COST ISSUED EXPIRES EST VALUE **FEES** EST VALUE FEES 45.00 BR20224591 3,320 05/14/25 11/10/25 45.00 WINDOWS **ISSUED** DESC OF WORK:

REPLACE 4 THERMOPANE EGRESS WINDOWS

PARTIES INVOLVED:

GEN CONTRA CORRINE GERSTMAYR
PROPOWNER CORRINE GERSTMAYR

APPLICATION TOTALS 45.00 45.00

66682 7,000 1621 YOSEMITE PARKWAY 19-35-480-011
PATRYCJA ZAKRZEWSKI

PERMITS 05/01/25 - 05/31/25 PERMITS YEAR TO DATE PERMIT NUMBER TYPE STATUS EST COST ISSUED EXPIRES EST VALUE FEES **EST VALUE** FEES BR20224547 WINDOWS ISSUED 7,000 05/09/25 11/05/25 100.00 100.00

DESC OF WORK:

REPLACE 10 WINDOWS AND 1 PATIO DOOR

PARTIES INVOLVED:

GEN CONTRA PATRYCJA ZAKRZEWSKI PROPOWNER PATRYCJA ZAKRZEWSKI

APPLICATION TOTALS 100.00 100.00

66702 26,000 610 CONCORD COURT 19-33-276-021

JORGE VARAGAS

PERMITS 05/01/25 - 05/31/25 PERMITS YEAR TO DATE EST VALUE PERMIT NUMBER TYPE STATUS EST COST ISSUED EXPIRES EST VALUE FEES **FEES** BR20224669 WINDOWS **ISSUED** 26,000 05/15/25 11/11/25 200.00 200.00

DESC OF WORK:

REPLACING ORIGINAL WINDOWS AND SLIDING GLASS DOOR

PARTIES INVOLVED:

GEN CONTRA OLSON WINDOWS DOORS SIDING

PROPOWNER JORGE VARAGAS

APPLICATION TOTALS 200.00 200.00

66711 14,665 9 LACROSSE COURT 19-26-158-008

DEAN ROLAND E MARY ANN

PERMITS 05/01/25 - 05/31/25 PERMITS YEAR TO DATE PERMIT NUMBER TYPE STATUS EST COST ISSUED EXPIRES EST VALUE FEES EST VALUE FEES



PERMITS ISSUED ANALYSIS

BR20224790 WINDOWS ISSUED 14.665 05/27/25 11/23/25 0 45.00 0 45.00

MAY 2025

DEPARTMENT: COMMUNITY DEVELOPMEN

PROJECT : WINDOWS DETAIL

APPLICATION REF EST COST LOCATION PARCEL CODE
OWNER

DESC OF WORK:

REPLACE 3 WINDOWS, NO SIZE CHANGE

PARTIES INVOLVED:

GEN CONTRA RENEWAL BY ANDERSON PROPOWNER DEAN ROLAND E MARY ANN

APPLICATION TOTALS 45.00 45.00

66715 5,000 665 OAKVIEW DRIVE 19-33-177-018 CZYZ, ANDRZEJ JOANNA

PERMIT NUMBER TYPE STATUS EST COST ISSUED EXPIRES EST VALUE FEES EST VALUE FEES BR20224668 WINDOWS ISSUED 5,000 05/15/25 11/11/25 0 45.00 0 45.00

DESC OF WORK:

REPLACE BASEMENT WITH BIGGER WINDOW. 48"X48" CUTTING LARGER OPENING IN CONCRETE WALL PARTIES INVOLVED:

GEN CONTRA PHOENIX CONCRETE SAWING INC PROPOWNER CZYZ. ANDRZEJ JOANNA

PROPOWNER CZYZ, ANDRZEJ JUANNA

APPLICATION TOTALS 45.00 45.00

66728 31,600 481 CLOVER DRIVE 18-25-377-020

MEYER TODD N JULIE I

PERMITS 05/01/25 - 05/31/25 PERMITS YEAR TO DATE PERMIT NUMBER TYPE STATUS EST COST ISSUED EXPIRES EST VALUE **EST VALUE FEES FEES** BR20224582 WINDOWS ISSUED 31.600 05/13/25 11/09/25 110.00 110.00

DESC OF WORK:

REPLACEMENT OF 10 WINDOWS , 1 SLIDING GLASS DOOR LIKE FOR LIKE

PARTIES INVOLVED:

GEN CONTRA PELLA WINDOWS DOORS PROPOWNER MEYER TODD N JULIE I

APPLICATION TOTALS 110.00 110.00

66743 3.900 1830 LAWNDALE DRIVE 03-05-278-008

60743 3,900 1830 LAWNDALE DRIVE 03-05-278-0 EWELINA KUBKOWSKI

PERMITS 05/01/25 - 05/31/25 PERMITS YEAR TO DATE PERMIT NUMBER **FEES** TYPE **STATUS** EST COST ISSUED EXPIRES EST VALUE FEES **EST VALUE** BR20224677 WINDOWS ISSUED 3,900 05/16/25 11/12/25 90.00 90.00


DESC OF WORK:

REPLACE 9 WINDOWS

PARTIES INVOLVED:

GEN CONTRA EWELINA KUBKOWSKI PROPOWNER EWELINA KUBKOWSKI

Report generated: 06/04/2025 11:50 User: hlee Program ID: pipiarpt



#### PERMITS ISSUED ANALYSIS

APPLICATION TOTALS

MAY 2025

90.00

90.00

DEPARTMENT: COMMUNITY DEVELOPMEN

PROJECT : WINDOWS DETAIL

APPLICATION REF EST COST LOCATION PARCEL CODE

OWNER

66753 31,000 3560 BUNKER HILL DRIVE 18-36-226-007

GENE CASSIDY

PERMITS 05/01/25 - 05/31/25 PERMITS YEAR TO DATE PERMIT NUMBER **TYPE STATUS** EST COST ISSUED EXPIRES EST VALUE **FEES EST VALUE FEES** BR20224716 31.000 05/21/25 11/17/25 170.00 WINDOWS **ISSUED** 170.00

DESC OF WORK:

REPLACE 17 WINDOWS ON MAIN LEVEL.

PARTIES INVOLVED:

GEN CONTRA WINDOWS & EXTERIORS BY OLSON INC

PROPOWNER GENE CASSIDY

APPLICATION TOTALS 170.00 170.00

66771 1,409 301 CIRCLE DRIVE 19-33-226-016 VANESSA GOMEZ

PERMITS 05/01/25 - 05/31/25 PERMITS YEAR TO DATE PERMIT NUMBER TYPE **STATUS** EST COST ISSUED EXPIRES **EST VALUE EST VALUE FEES** FEES 45.00 BR20224812 WINDOWS ISSUED 1,409 05/30/25 11/26/25 45.00

DESC OF WORK:
REMOVE AND REPLACE 1 WINDOW IN EXISTING OPENING

PARTIES INVOLVED:

GEN CONTRA FELDCO FACTORY DIRECT LLC

PROPOWNER VANESSA GOMEZ

APPLICATION TOTALS 45.00 45.00

66779 29,302 211 PRESTWICKE BOULEVARD 18-25-327-001
CHINTAN VORA

PERMITS 05/01/25 - 05/31/25 PERMITS YEAR TO DATE FEES PERMIT NUMBER **TYPE** STATUS EST COST ISSUED EXPIRES EST VALUE **EST VALUE** FEES 29,302 05/23/25 11/19/25 BR20224766 WINDOWS ISSUED 210.00 0 210.00

REMOVE AND REPLACE 20 WINDOWS, 1 PATIO DOOR

SAME SIZE, NO STRUCTURAL CHANGE

PARTIES INVOLVED:

DESC OF WORK:


GEN CONTRA HOME DEPOT USA PROPOWNER CHINTAN VORA

APPLICATION TOTALS 210.00 210.00

66797 2,500 457 RIDGE STREET 19-34-401-009

AMIR AHMED

PERMITS 05/01/25 - 05/31/25 PERMITS YEAR TO DATE



**PERMITS ISSUED ANALYSIS** 

PERMIT NUMBER TYPE STATUS EST COST ISSUED EXPIRES EST VALUE **FEES EST VALUE FEES** 

DEPARTMENT: COMMUNITY DEVELOPMEN

MAY 2025 PROJECT : WINDOWS DETAIL

APPLICATION REF	EST COST	LOCATION OWNER		PARCEL CODE			
BR20224794 DESC OF WORK: REPLACE 11 WINDO	WINDOWS DWS	ISSUED	2,500 05/27/25 11/23/25	0	110.00	0	110.00
PARTIES INVOLVED: GEN CONTRA AMIR PROPOWNER AMIR	AHMED AHMED						
APPLICATION TOTALS PROJECT TOTALS				0	110.00 1,935.00	0	110.00 1,935.00

Report generated: 06/04/2025 11:50 Program ID:



#### PERMITS ISSUED ANALYSIS

**MAY 2025** 

DEPARTMENT: COMMUNITY DEVELOPMEN

PROJECT : REMODEL/ REPAIR RESIDENTIAL DETAIL

APPLICATION REF EST COST LOCATION PARCEL CODE
OWNER
66550 15,000 1021 GRAYHAWK DRIVE 18-36-405-002

BROWN, LARRY M/DANA CHRISTINE

PERMIT NUMBER TYPE STATUS EST COST ISSUED EXPIRES EST VALUE FEES EST VALUE FEES B20224671 RMDL RPR R ISSUED 150,000 05/15/25 05/15/26 0 113.00 0 113.00

DESC OF WORK:

CHANGING GARAGE DOOR HEIGHT FROM 7FT TO 8FT-SEE TEXT

PARTIES INVOLVED:

GEN CONTRA TAURUS CONSTRUCTION INC PROPOWNER BROWN, LARRY M/DANA CHRISTINE

APPLICATION TOTALS 113.00 113.00

66565 18,505 1960 WHITE OAK DRIVE 03-05-126-002 BARTMAN DOUGLAS H VERONICA

PERMITS 05/01/25 -05/31/25 PERMITS YEAR TO DATE EST VALUE PERMIT NUMBER TYPE STATUS EST COST ISSUED EXPIRES **FEES EST VALUE** FEES B20224440 RMDL RPR R ISSUED 18,505 05/02/25 05/02/26 165.00 165.00

DESC OF WORK:

FULL BATHROOM REMODEL - SEE TEXT

PARTIES INVOLVED:

ELECTRCIAN BARRINGTON ELECTRIC
GEN CONTRA DASCANIO CUSTOM INC
PROPOWNER BARTMAN DOUGLAS H VERONICA
PLUMBING JCB PLUMBING, LLC

APPLICATION TOTALS 165.00 165.00

66649 180,000 1631 CREEKS CROSSING DRIVE 03-05-480-012

PERMITS 05/01/25 - 05/31/25 PERMITS YEAR TO DATE
PERMIT NUMBER TYPE STATUS EST COST ISSUED EXPIRES EST VALUE FEES
B20224641 RMDL RPR R ISSUED 180,000 05/09/25 05/09/26 0 1,895.00 0 1,895.00

DESC OF WORK:

FINISHING BASEMENT

PARTIES INVOLVED:

ELECTRCIAN VOLTECH ELECTRIC

GEN CONTRA GRECO REMODELING SERVICES INC

PROPOWNER MURRAY NANCE

PLUMBING CORKS PLUMBING & HEATING


APPLICATION TOTALS 1,895.00 1,895.00

66724 29.800 4 WALNUT LANE 19-34-429-007

COLE GERALD W

MURRAY NANCE

Report generated: 06/04/2025 11:50 User: hlee Program ID: pipiarpt



## **PERMITS ISSUED ANALYSIS**

PERMIT NUMBER	TYPE	STATUS	EST COST ISSUED	EXPIRES	PERMITS 05/01/25 EST VALUE	- 05/31/25 FEES	PERMITS YEA EST VALUE	R TO DATE FEES
DEPARTMENT: COMMUNI PROJECT : REMODEL	TY DEVELOPM / REPAIR RE			MAY 2025				DETAIL
APPLICATION REF	EST COST	LOCATION OWNER			PARCEL CODE			
	ERGROUND PL	ELECTRIC LLC NSTRUCTION L		25 05/15/26	0	388.00	0	388.00
APPLICATION TOTALS PROJECT TOTALS					0	388.00 2,561.00	0	388.00 2,561.00



#### PERMITS ISSUED ANALYSIS

**MAY 2025** 

DEPARTMENT: COMMUNITY DEVELOPMEN

PROJECT : REMODEL/ REPAIR COMMERCIAL DETAIL

APPLICATION REF EST COST LOCATION PARCEL CODE
OWNER
63100 3,500,000 2216 SOUTH RANDALL ROAD 03-06-226-005

ALGONQUIN I LLC

PERMITS 05/01/25 - 05/31/25 PERMITS YEAR TO DATE PERMIT NUMBER FEES **TYPE STATUS** EST COST ISSUED EXPIRES EST VALUE FEES **EST VALUE** OR20224543 CO RES 3,500,000 05/02/25 580.00 580.00 ISSUED

DESC OF WORK:

THE FRESH MARKET-INTERIOR B.O. OF EXISTING RETAIL SPACE FOR GROCERY STORE, ADDITION OF NEW ENTRANCE VESTIBULE-SEE TEXT PARTIES INVOLVED:

ARCHITECT NADEL STUDIO ONE INC ELECTRCIAN NDP ELECTRIC INC GEN CONTRA SIERRA CONTRACTING PROPOWNER ALGONQUIN I LLC PLUMBING JB PLUMBING

PROPOWNER SHERRY DEVOGE

APPLICATION TOTALS 580.00 580.00

65948 650,000 1806 SOUTH RANDALL ROAD 03-06-226-004
IN RETAIL FUND ALGONOUIN COMMONS LLC

PERMITS 05/01/25 - 05/31/25 PERMITS YEAR TO DATE PERMIT NUMBER **TYPE** STATUS EST COST ISSUED **EXPIRES** EST VALUE FEES **EST VALUE FEES** 140.00 OR20224754 CO RES COMPLT 650.000 05/20/25 140.00 DESC OF WORK: INT TENANT BUILDOUT. NEW PLUM. MECH AND ELEC\*\*JCREW PARTIES INVOLVED: GEN CONTRA SHERRY DEVOGE PROPOWNER IN RETAIL FUND ALGONQUIN COMMONS LLC

 APPLICATION TOTALS
 140.00
 140.00

 PROJECT TOTALS
 0
 720.00
 0
 720.00

Report generated: 06/04/2025 11:50 User: hlee Program ID: pipiarpt



#### **PERMITS ISSUED ANALYSIS**

**MAY 2025** 

DEPARTMENT: COMMUNITY DEVELOPMEN
PROJECT : COMMUNICATION ANTENNA
DETAIL

APPLICATION REF EST COST LOCATION PARCEL CODE

OWNER

66601 3,000 1401 MERCHANT DRIVE 19-32-300-027

HOME STATE BANK NA TRUST 3989

						PERMITS 05/01/25 -	- 05/31/25	PERMITS YEAR 1	TO DATE
PERMIT NUMBER	TYPE	STATUS	EST COST I	ISSUED	EXPIRES	EST VALUE	FEES	EST VALUE	FEES
B20224476	ANTENNA	ISSUED	3,000 (	05/07/25	05/07/26	0	85.00	0	85.00
DESC OF WORK:									
REPLACEMENT OF	EXISTING LEAD	ACID BAT	TERIES THAT	ARE HOU	ISED				
ON THE GROUND	WITHIN SECURE	EQUIPMENT	CABINET-SEE	TEXT					
PARTIES INVOLVED	:								
GEN CONTRA CEA	POWER LLC								
OTHER INS	ITE RE INC								
PROPOWNER HOM	E STATE BANK N	NA TRUST 3	989						
APPLICATION TOTALS							85.00		85.00
PROJECT TOTALS						0	85.00	0	85.00



#### **PERMITS ISSUED ANALYSIS**

**MAY 2025** 

DEPARTMENT: COMMUNITY DEVELOPMEN
PROJECT : BLDG REROOF COM DETAIL

APPLICATION REF	EST COST	LOCATION OWNER	PARCEL CODE
66701	61,350	646 SOUTH MAIN STREET UNIT 2	19-34-152-004
		J P & S F ENTERPRISES LLC	

PERMIT NUMBER	TYPE	STATUS	EST COST ISSUED	EXPIRES	PERMITS 05/01/25 EST VALUE	- 05/31/25 FEES	PERMITS YEAR T EST VALUE	O DATE FEES
BC20224705	REROOF C	ISSUED	61,350 05/20/25		0	85.00	0	85.00
DESC OF WORK:								
REMOVE ROOF TO	WOOD DECK, FA	ASCIA WHER	E NEEDED, ATTACH					
INSULATION, INS	STALL DRAINS,	VENTS, CU	RBS					
PARTIES INVOLVED								
GEN CONTRA SING			UCTION COMPANY					
	& S F ENTERPI							
ROOFING SING	GLES ROOFING A	AND CONSTR	UCTION COMPANY					
APPLICATION TOTALS PROJECT TOTALS					0	85.00 85.00	0	85.00 85.00



#### **PERMITS ISSUED ANALYSIS**

**MAY 2025** 

DEPARTMENT: COMMUNITY DEVELOPMEN

PROJECT : ELECTRIC DETAIL

APPLICATION REF	EST COST	LOCATION OWNER	PARCEL CODE
66663	1,000	116 ELLIS ROAD	18-36-326-009
		AREK WISNIEWSKI	

PERMIT NUMBER	TYPE	STATUS	EST COST ISSUED	EXPIRES	PERMITS 05/01/25 EST VALUE	- 05/31/25 FEES	PERMITS YEAR ' EST VALUE	TO DATE FEES
E20224580	ELEC BAS	SIC ISSUED	1,000 05/13/2	25 11/09/25	0	45.00	0	45.00
DESC OF WORK:	DEDLACE F	TI ECTRICAL A	CONDUCTO					
WIRING GARAGE TO	) REPLACE E	ELECTRICAL (	CONDUITS					
PARTIES INVOLVED: ELECTRCIAN SIRAN	NT FLECTRIC	-						
GEN CONTRA SIRA								
PROPOWNER AREK	WISNIEWSKI	Ī						
APPLICATION TOTALS						45.00		45.00
PROJECT TOTALS					0	45.00	0	45.00



#### **PERMITS ISSUED ANALYSIS**

**MAY 2025** 

DEPARTMENT: COMMUNITY DEVELOPMEN
PROJECT : ELECTRIC GENERATOR DETAIL


APPLICATION REF EST COST LOCATION PARCEL CODE

OWNER

66548 4,874 2621 LENORE LANE 19-31-380-012

BILLY CORDERO

PERMITS 05/01/25 - 05/31/25 PERMITS YEAR TO DATE PERMIT NUMBER TYPE STATUS EST COST ISSUED EXPIRES FEES 145.00 **FEES** EST VALUE **EST VALUE** EG20224450 GENERATOR ISSUED 4,874 05/02/25 10/29/25 145.00 DESC OF WORK: INSTALL A 14KW GENERATOR PARTIES INVOLVED: **ELECTRCIAN JRC GENERATORS** GEN CONTRA JRCV GENERATORS PROPOWNER BILLY CORDERO 145.00 145.00 APPLICATION TOTALS 0 145.00 0 145.00 PROJECT TOTALS



#### PERMITS ISSUED ANALYSIS

**MAY 2025** 

DEPARTMENT: COMMUNITY DEVELOPMEN

PROJECT : SOLAR PANEL DETAIL

APPLICATION REF EST COST LOCATION PARCEL CODE

OWNER

66558 3,780 255 FARMHILL DRIVE 19-29-426-014

DENNIS CORRIGAN

PERMITS 05/01/25 -05/31/25 PERMITS YEAR TO DATE PERMIT NUMBER EST COST ISSUED EXPIRES **TYPE STATUS** EST VALUE **FEES EST VALUE FEES** 100.00 E20224473 SOLAR PNL ISSUED 3,780 05/06/25 11/02/25 100.00

DESC OF WORK:

REMOVE AND REINSTALL 30 PANELS WITH NO ELECTRICAL UPGRADES

PARTIES INVOLVED:

ELECTRCIAN ALL ABOUT ELECTRIC PROPOWNER DENNIS CORRIGAN

APPLICATION TOTALS 100.00 100.00

66786 1,620 445 SOMERSET COURT 19-33-102-012
ALFRED HAGER

PERMITS 05/01/25 -05/31/25 PERMITS YEAR TO DATE PERMIT NUMBER TYPE STATUS EST COST ISSUED EXPIRES EST VALUE FEES **EST VALUE** FEES E20224770 SOLAR PNL ISSUED 1,620 05/27/25 11/23/25 100.00 100.00 DESC OF WORK: REINSTALL EXISTING SOLAR PANELS PARTIES INVOLVED: ELECTRCIAN RIGHT PATH SOLAR SOLUTIONS LLC GEN CONTRA RIGHT PATH SOLAR SOLUTIONS LLC PROPOWNER ALFRED HAGER

 APPLICATION TOTALS
 100.00
 100.00

 PROJECT TOTALS
 0
 200.00
 0
 200.00



#### **PERMITS ISSUED ANALYSIS**

**MAY 2025** 

DEPARTMENT: COMMUNITY DEVELOPMEN

PROJECT : FIRE SPRINKLER DETAIL

APPLICATION REF	EST COST	LOCATION OWNER	PARCEL CODE
66744	14,675	2286 COUNTY LINE ROAD	19-32-351-021
		HARRIS TR SVGS BANK TR 11 5374	

PERMIT NUMBER	TYPE	STATUS	EST COST	TSSUED	EXPIRES	PERMITS 05/01/25 EST VALUE	- 05/31/25 FEES	PERMITS YEAR EST VALUE	TO DATE FEES
FS20224687	FIRESPRINK				05/15/26	0	85.00	0	85.00
DESC OF WORK:									
UPRIGHT SPRINKLER	COVERAGE T	HROUGHOUT	NEW OPEN S	SPACE					
ENSURE COVERAGE A	LONG NEW DE	MISING WA	LL						
PARTIES INVOLVED:									
FIRE PROTE SHAMRO	CK FIRE PRO	TECTION L	LC						
GEN CONTRA SHAMRO	CK FIRE PRO	TECTION L	LC						
PROPOWNER HARRIS	TR SVGS BA	NK TR 11	5374						
ADDITION TOTALS							85.00		85.00
APPLICATION TOTALS						0		0	
PROJECT TOTALS						0	85.00	0	85.00

# Village of Algonquin


## **PERMITS ISSUED ANALYSIS**

**MAY 2025** 

DEPARTMENT: COMMUNITY DEVELOPMEN

PROJECT : FIRE ALARM DETAIL

	<del>.</del>							· · · <u></u>
APPLICATION REF	EST COST	LOCATION OWNER			PARCEL CODE			
66231			RANDALL ROAD NG CTR PHASE II LLO	С	19-29-301-010			
PERMIT NUMBER FA20224577 DESC OF WORK:	TYPE FIRE ALARM	STATUS 1 ISSUED	EST COST ISSUED 10,048 05/13/25	EXPIRES 05/13/26	PERMITS 05/01/25 EST VALUE 0	- 05/31/25 FEES 85.00	PERMITS YEA EST VALUE 0	R TO DATE FEES 85.00
ADDING ADDITIONAL BURLINGTON DEALS PARTIES INVOLVED: *UNKNOWN FOX VA FIRE PROTE FOX VA GEN CONTRA FOX VA PROPOWNER RPA SH	BRANDS LLEY FIRE & LLEY FIRE & LLEY FIRE &	SAFETY SAFETY SAFETY						
APPLICATION TOTALS	11 450	2288 COUNT	TV LINE BOAD		10 22 251 021	85.00		85.00
66510			Y LINE ROAD SVGS BANK TR 11 53	74	19-32-351-021			
PERMIT NUMBER	TYPE	STATUS	EST COST ISSUED	EXPIRES	PERMITS 05/01/25 EST VALUE	- 05/31/25 FEES	PERMITS YEA	R TO DATE FEES
FA20224468  DESC OF WORK:  PROVIDE EXPANSION  ILLINOIS BONE AND  PARTIES INVOLVED:  ELECTRCIAN KAS EL  FIRE PROTE KAS EL  GEN CONTRA MORGAN  PROPOWNER HARRIS	FIRE ALARM ON EXISTIN JOINT ECTRIC ECTRIC HARBOUR CO	I ISSUED  IG FIRE ALA  INSTRUCTION	11,450 05/06/25 RM SYSTEM		0	85.00	0	85.00
APPLICATION TOTALS 66798	35 000	Q10 WEST A	LGONQUIN ROAD		19-28-402-015	85.00		85.00
00730		LION TOOL/			13-20-402-013			
PERMIT NUMBER	TYPE	STATUS	EST COST ISSUED	EXPIRES	PERMITS 05/01/25 EST VALUE	FEES	PERMITS YEA EST VALUE	FEES
FA20224778  DESC OF WORK:  INSTALL ADDRESSAE  DUCT SMOKE DETECT  PARTIES INVOLVED:  FIRE PROTE FIRST  GEN CONTRA FIRST  PROPOWNER LION T	TON AND MAND DETECTION SETECTION SET	ARM, FULL C NUL PULL ST		05/27/26	0	85.00	0	85.00
APPLICATION TOTALS PROJECT TOTALS					0	85.00 255.00	0	85.00 255.00



## **PERMITS ISSUED ANALYSIS**

66670 10,000 820 HARPER DRIVE

O BRIEN, JOSEPH D JOANNE F

19-33-401-004

PERMIT NUMBER	TYPE	STATUS	EST COST		PIRES	PERMITS 05/01/25 EST VALUE	5 - 05/31/25 FEES	PERMITS YEA EST VALUE	R TO DATE FEES
DEPARTMENT: COMMUNITY PROJECT : HVAC	/ DEVELOPME	N		MAY 2	.023				DETAIL
APPLICATION REF	EST COST	LOCATION OWNER				PARCEL CODE			
M20224537 DESC OF WORK: REPLACE FURNACE A	HVACREPLA AND AC		10,000	05/08/25 11/	04/25	0	45.00	0	45.00
PARTIES INVOLVED: GEN CONTRA ARS OF PROPOWNER O BRIE		D JOANNE F							
APPLICATION TOTALS							45.00		45.00
66720	8,085	13 CLARA (				19-30-401-022			
PERMIT NUMBER	TYPE	STATUS	EST COST	TSSHED EXE	PIRES	PERMITS 05/01/25 EST VALUE	5 - 05/31/25 FEES	PERMITS YEA EST VALUE	R TO DATE FEES
M20224570 DESC OF WORK: REMOVE AND INSTRA	HVACREPLA	C ISSUED	8,085	05/12/25 11/		0	45.00	0	45.00
PARTIES INVOLVED: GEN CONTRA BRAVO PROPOWNER LEOBAR			ITIONING						
APPLICATION TOTALS							45.00		45.00
66732	8,348	1580 HAVE	RFORD DRIVE RIGGS			03-05-227-017	,		
						PERMITS 05/01/25	5 - 05/31/25	PERMITS YEA	R TO DATE
PERMIT NUMBER M20224620	TYPE HVACREPLA	STATUS C ISSUED	EST COST 8.348	ISSUED EXP 05/09/25 11/	PIRES 05/25	EST VALUE 0	FEES 45.00	EST VALUE 0	FEES 45.00
DESC OF WORK: REPLACE FURNACE E			5,510	,,	,	ū	.5.55	·	.5.50
PARTIES INVOLVED: GEN CONTRA LEGACY PROPOWNER LINDSE		ICES LLC							
APPLICATION TOTALS							45.00		45.00
66750	16,464	1671 HART MELISSA V				19-32-255-030			
PERMIT NUMBER M20224696	TYPE HVACREPLA	STATUS C ISSUED	EST COST 16,464	ISSUED EXF 05/20/25 11/	PIRES (16/25	PERMITS 05/01/25 EST VALUE 0	5 - 05/31/25 FEES 45.00	PERMITS YEA EST VALUE 0	R TO DATE FEES 45.00

Report generated: 06/04/2025 11:50 User: hlee Program ID: pipiarpt Page 101



45.00

315.00

0

PERMITS ISSUED ANALYSIS

M20224697 HVACREPLAC ISSUED 16,464 05/20/25 11/16/25 0 45.00 0 45.00

MAY 2025

DEPARTMENT: COMMUNITY DEVELOPMEN

PROJECT : HVAC DETAIL

APPLICATION REF EST COST LOCATION PARCEL CODE
OWNER

DESC OF WORK:

REPLACE FURNACE AND AC

PARTIES INVOLVED:

GEN CONTRA GSHA SERVICES PROPOWNER MELISSA VARANDA

APPLICATION TOTALS 90.00 90.00

66767 12,929 2201 CUMBERLAND PARKWAY 19-35-476-006

KATZ JONATHAN

PERMIT NUMBER TYPE STATUS EST COST ISSUED EXPIRES EST VALUE FEES EST VALUE FEES M20224764 HVACREPLAC ISSUED 12,929 05/23/25 11/19/25 0 45.00 0 45.00

DESC OF WORK:

APPLICATION TOTALS

PROJECT TOTALS

REPLACE FURNACE AND AC

PARTIES INVOLVED:

GEN CONTRA ARS OF ILLINOIS PROPOWNER KATZ JONATHAN

APPLICATION TOTALS 45.00 45.00

66801 14,985 11 EDGEBROOK COURT 19-30-451-029

BRAUN, DIANA LYNNE

PERMITS 05/01/25 - 05/31/25 PERMITS YEAR TO DATE PERMIT NUMBER TYPE STATUS EST COST ISSUED EXPIRES EST VALUE FEES **EST VALUE FEES** 14,985 05/27/25 11/23/25 M20224777 HVACREPLAC ISSUED 45.00 45.00 DESC OF WORK: REMOVE AND REPLACE FURNACE AND AC PARTIES INVOLVED: GEN CONTRA ABC PLUMBING HEATING COOLING ELECTRIC IN PROPOWNER BRAUN, DIANA LYNNE

Report generated: 06/04/2025 11:50

User: hlee Program ID: pipiarpt 45.00

315.00



#### **PERMITS ISSUED ANALYSIS**

**MAY 2025** 

DEPARTMENT: COMMUNITY DEVELOPMEN
PROJECT : HOME OCCUPATION DETAIL

APPLICATION REF EST COST LOCATION PARCEL CODE
OWNER

66712 0 2220 CUMBERLAND PARKWAY 19-35-426-007
BRIGHT PLAY TURF

PERMIT NUMBER	TYPE	STATUS	EST COST ISSUED EXPIRES	PERMITS 05/01/25 EST VALUE	- 05/31/25 FEES	PERMITS YEAR <sup>-</sup> EST VALUE	ΓΟ DATE FEES
он20224593	HOME OCC	ISSUED	0 05/14/25	0	.00	0	.00
DESC OF WORK: BRIGHTPLAY TURF							
HOME BUSINESS REP PARTIES INVOLVED:	GISTRATION						
PROPOWNER BRIGH	T PLAY TURF						
APPLICATION TOTALS PROJECT TOTALS				0	.00	0	.00



.00

.00

0

#### PERMITS ISSUED ANALYSIS

**MAY 2025** 

DEPARTMENT: COMMUNITY DEVELOPMEN
PROJECT : BUSINESS REGISTRATION DETAIL

APPLICATION REF EST COST LOCATION PARCEL CODE

OWNER

66181 0 1740 TANGLEWOOD DRIVE 19-35-176-005

TRACY PHILLIPS

PERMITS 05/01/25 - 05/31/25 PERMITS YEAR TO DATE PERMIT NUMBER **TYPE** EST COST ISSUED EXPIRES **STATUS** EST VALUE **FEES EST VALUE FEES** ов20224555 BIZ REG 0 05/09/25 .00 .00 ISSUED

DESC OF WORK:

APPLICATION TOTALS

PROJECT TOTALS

MOBILE PET GROOMING SALON FOR DOGS AND CATS. PROFESSIONAL TRAVELER GROOMER.BUSINESS/HOME ADDRESS FOR OFFICE SPACE

PARTIES INVOLVED:

OTHER KATELYN PHILLIPS
PROPOWNER TENANT TRACY PHILLIPS
TRACY PHILLIPS

APPLICATION TOTALS .00 .00

66629 0 121 SOUTH RANDALL ROAD 19-29-301-019

MANAGEMENT MARKETING SERVICES

PERMITS 05/01/25 - 05/31/25 PERMITS YEAR TO DATE PERMIT NUMBER TYPE STATUS EST COST ISSUED EXPIRES EST VALUE FEES EST VALUE FEES ов20224530 BIZ REG ISSUED 0 05/02/25 .00 .00 DESC OF WORK: DL ZIMCO INC DBA FLEET FEET PARTIES INVOLVED: PROPOWNER MANAGEMENT MARKETING SERVICES TENANT DL ZIMCO INC DBA FLEET FEET

Report generated: 06/04/2025 11:50

User: hlee Program ID: pipiarpt .00

.00

# Village of Algonquin

#### PERMITS ISSUED ANALYSIS

**MAY 2025** 

DEPARTMENT: COMMUNITY DEVELOPMEN
PROJECT : WATER HEATER/ SOFTENER
DETAIL

APPLICATION REF EST COST LOCATION PARCEL CODE OWNER 66481 671 GOLDENROD DRIVE 18-36-180-001 2.462 AMELIO, MICHAEL G/KAREN M PERMITS 05/01/25 - 05/31/25 PERMITS YEAR TO DATE PERMIT NUMBER **TYPE STATUS** EST COST ISSUED EXPIRES EST VALUE **FEES EST VALUE FEES** P PERM R 2,462 05/07/25 11/03/25 10.00 10.00 P20224477 ISSUED DESC OF WORK: PROVIDE AND INSTALL NEW WATER HEATER PARTIES INVOLVED: PROPOWNER AMELIO, MICHAEL G/KAREN M PLUMBING BLACK DIAMOND PLBG & MECH INC 10.00 10.00 APPLICATION TOTALS 66540 812 2 GILLINGHAM COURT 18-25-351-055 DELLEGRAZIO, JOSEPH A THERESA I PERMITS 05/01/25 -05/31/25 PERMITS YEAR TO DATE PERMIT NUMBER TYPE STATUS EST COST ISSUED EXPIRES EST VALUE FEES **EST VALUE** FEES 812 05/07/25 11/03/25 P20224478 P PERM R ISSUED 10.00 10.00 DESC OF WORK: PROVIDE AND INSTALL NEW 50 GAL.WATER HEATER PARTIES INVOLVED: GEN CONTRA BLACK DIAMOND PLBG & MECH INC PROPOWNER DELLEGRAZIO, JOSEPH A THERESA I PLUMBING BLACK DIAMOND PLBG & MECH INC APPLICATION TOTALS 10.00 10.00 66590 1214 RIVERWOOD DRIVE 03-03-233-019 2,353 JOSH WOJDA PERMITS 05/01/25 - 05/31/25 PERMITS YEAR TO DATE EST VALUE PERMIT NUMBER TYPE STATUS EST COST ISSUED EXPIRES EST VALUE FEES **FEES** P20224460 2,353 05/05/25 11/01/25 10.00 10.00 P PERM R **ISSUED** DESC OF WORK: WATER HEAT REPLACEMENT PARTIES INVOLVED: GEN CONTRA DRF TRUSTED PROPERTY SOLUTIONS

APPLICATION TOTALS 10.00 10.00

66706 2,438 1010 APPLEWOOD LANE 19-35-180-007

BEVERLY FUHLER

DRF TRUSTED PROPERTY SOLUTIONS

PERMITS 05/01/25 - 05/31/25

Report generated: 06/04/2025 11:50 User: hlee Program ID: pipiarpt

PROPOWNER JOSH WOJDA

PLUMBING

PERMITS YEAR TO DATE



PERMITS ISSUED ANALYSIS

DEPARTMENT: COMMUNITY DEVELOPMEN

PERMIT NUMBER TYPE STATUS EST COST ISSUED EXPIRES EST VALUE FEES EST VALUE FEES

MAY 2025

PROJECT : WATER HEATER/ SOFTENER DETAIL

APPLICATION REF EST COST LOCATION PARCEL CODE

OWNER

P20224601 P PERM R ISSUED 2.438 05/09/25 11/05/25 0 10.00 0 10.00

DESC OF WORK:

WATER HEATER REPLACEMENT

PARTIES INVOLVED:

GEN CONTRA DRF TRUSTED PROPERTY SOLUTIONS PROPOWNER BEVERLY FUHLER

PLUMBING DRF TRUSTED PROPERTY SOLUTIONS

APPLICATION TOTALS 10.00 10.00

66735 2,053 2627 CHRISTIE DRIVE 03-06-203-072 JOHN H MCDONEL JR

PERMITS 05/01/25 - 05/31/25 PERMITS YEAR TO DATE PERMIT NUMBER TYPE **STATUS** EST COST ISSUED EXPIRES EST VALUE **FEES EST VALUE FEES** 10.00 P20224725 P PERM R ISSUED 2,053 05/21/25 11/17/25 10.00

DESC OF WORK:

WATER HEATER REPLACEMENT

PARTIES INVOLVED:

PROPOWNER JOHN H MCDONEL JR

PLUMBING DRF TRUSTED PROPERTY SOLUTIONS

APPLICATION TOTALS 10.00 10.00

66756 2.531 3 MADISON STREET 19-34-159-007

MISTINE DIECKMAN

PERMITS 05/01/25 - 05/31/25 PERMITS YEAR TO DATE PERMIT NUMBER TYPE **STATUS** EST COST ISSUED EXPIRES EST VALUE FEES **EST VALUE FEES** P20224706 P PERM R ISSUED 2,531 05/20/25 11/16/25 10.00 10.00

DESC OF WORK:

PROVIDE AND INSTALL NEW WATER HEATER

PARTIES INVOLVED:

PROPOWNER MISTINE DIECKMAN

PLUMBING BLACK DIAMOND PLBG & MECH INC

APPLICATION TOTALS 10.00 10.00

66757 6,180 211 RIDGE STREET 19-34-183-006

CLINE THOMAS

PERMITS 05/01/25 - 05/31/25 PERMITS YEAR TO DATE PERMIT NUMBER EST COST ISSUED EXPIRES EST VALUE **FEES EST VALUE** TYPE STATUS **FEES** 6,180 05/20/25 11/16/25 P20224708 P PERM R 10.00 10.00 ISSUED

DESC OF WORK:

PROVIDE AND INSTALL NEW WATER HEATER

PARTIES INVOLVED:



#### **PERMITS ISSUED ANALYSIS**

PROPOWNER CLINE THOMAS

MAY 2025

DEPARTMENT: COMMUNITY DEVELOPMEN
PROJECT : WATER HEATER/ SOFTENER DETAIL

PROJECT : WATER HEA	IER/ SOFIE	NEK						DETAIL
APPLICATION REF	EST COST	LOCATION OWNER			PARCEL CODE			
PLUMBING BLACK	DIAMOND PL	3G & MECH I	INC					
APPLICATION TOTALS						10.00		10.00
66769	4,465		YWINE CIRCLE MAEL A JOYCE M		03-04-102-015			
		LUEIH MICH	IAEL A JUYCE M					
PERMIT NUMBER	TYPE	STATUS	EST COST ISSUED	EXPIRES	PERMITS 05/01/25 EST VALUE	- 05/31/25 FEES	PERMITS YEAR EST VALUE	TO DATE FEES
P20224724	P PERM R	ISSUED	4,465 05/21/25		0	10.00	0	10.00
DESC OF WORK: REPLACE WATER HEA	TED BDADEOU	ON WHITE CE	:/50 CALLON CAS					
POWER VENT WATER		ND WILL GE	./ JU GALLON GAS					
PARTIES INVOLVED: PROPOWNER LUETH	ΜΤζΗΔΕΙ Δ΄	IOYCE M						
			CHANICAL INC					
APPLICATION TOTALS						10.00		10.00
66770	2,831	800 OLD OA	K CIRCLE		19-34-229-075	10100		10100
		NOWICKE F	OGER MARGOT					
					PERMITS 05/01/25		PERMITS YEAR	TO DATE
PERMIT NUMBER P20224723	TYPE P PERM R	STATUS ISSUED	2,831 05/21/25	EXPIRES 11/17/25	EST VALUE 0	FEES 10.00	EST VALUE 0	FEES 10.00
DESC OF WORK:		133020	2,031 03/21/23	11/11/23	· ·	10.00	· ·	10.00
WATER HEATER REPL	ACEMENT							
PARTIES INVOLVED:								
PROPOWNER NOWICK PLUMBING BLACK	E ROGER MA DIAMOND PLE		:NC					
						10.00		10.00
APPLICATION TOTALS 66791	2 736	1810 RTVFR	WOOD DRIVE		03-03-428-013	10.00		10.00
00731	2,730		JAMES T & CATHY M		03 03 120 013			
					PERMITS 05/01/25	- 05/31/25	PERMITS YEAR	TO DATE
PERMIT NUMBER	TYPE	STATUS	EST COST ISSUED	EXPIRES	EST VALUE	FEES	EST VALUE	FEES
P20224774 DESC OF WORK:	P PERM R	ISSUED	2,736 05/27/25	11/23/25	0	10.00	0	10.00
PROVIDE AND INSTA	LL NEW WATI	ER HEATER						
PARTIES INVOLVED:								
GEN CONTRA BLACK								
PROPOWNER SPIZZI PLUMBING BLACK	RKI, JAMES DIAMOND PLI							
APPLICATION TOTALS						10.00		10.00
PROJECT TOTALS					0	100.00	0	100.00

Report generated: 06/04/2025 11:50 User: hlee

Program ID: pipiarpt



#### **PERMITS ISSUED ANALYSIS**

5,800 990 PAR DRIVE

KABB, ALAN B/BARBARA A

PERMITS 05/01/25 - 05/31/25 PERMITS YEAR TO DATE
PERMIT NUMBER TYPE STATUS EST COST ISSUED EXPIRES EST VALUE FEES EST VALUE FEES

MAY 2025

DEPARTMENT: COMMUNITY DEVELOPMEN

18-36-428-003

PROJECT : SEWER SERVICE REPAIR DETAIL

APPLICATION REF EST COST LOCATION PARCEL CODE OWNER P20224817 SWR REPAIR ISSUED 5,800 05/30/25 11/26/25 75.00 0 75.00 0 DESC OF WORK: REPAIR SHEARED OVERHEAD SEWER LINE IN FRONT OF THE HOUSE \*\*\*\*\*EMERGENCY REPAIR\*\*\*\*\* PARTIES INVOLVED: GEN CONTRA LUDWIG FAMILY PLUMBING PROPOWNER KABB, ALAN B/BARBARA A PLUMBING LUDWIG FAMILY PLUMBING APPLICATION TOTALS 75.00 75.00 0 75.00 0 75.00 PROJECT TOTALS



### **PERMITS ISSUED ANALYSIS**

**MAY 2025** 

DEPARTMENT: COMMUNITY DEVELOPMEN PROJECT : REPLACE WATER METER ONLY DETAIL

APPLICATION REF EST COST LOCATION PARCEL CODE OWNER 2,514 910 WEST ALGONQUIN ROAD 66815 19-28-402-015 LION TOOL/DIE CO

PERMIT NUMBER	TYPE	STATUS	EST COST ISSUED	EXPIRES	PERMITS 05/01/25 EST VALUE	5 - 05/31/25 FEES	PERMITS YEAR EST VALUE	TO DATE FEES
WM20224792	WTR METER	ISSUED	2,514 05/28/25	5 05/28/26	0	2,564.00	0	2,564.00
DESC OF WORK: INSTALL NEW WATE	P METER_1 5"							
PARTIES INVOLVED: GEN CONTRA DARRE PROPOWNER LION								
APPLICATION TOTALS					•	2,564.00	•	2,564.00
PROJECT TOTALS					0	2,564.00	0	2,564.00

Report generated: 06/04/2025 11:50

109 Page hlee Program ID: pipiarpt



#### **PERMITS ISSUED ANALYSIS**

**MAY 2025** 

DEPARTMENT: COMMUNITY DEVELOPMEN PROJECT : IRRIGATION SYSTEM DETAIL

APPLICATION REF EST COST LOCATION PARCEL CODE OWNER 2940 HARNISH DRIVE 19-31-381-011 66686 5,800 ROBERT SEIFERT

PERMITS 05/01/25 - 05/31/25 PERMITS YEAR TO DATE PERMIT NUMBER EST COST ISSUED EXPIRES FEES 90.00 FEES STATUS EST VALUE **EST VALUE** PI20224556 IRRIGATION ISSUED 5,800 05/09/25 11/05/25 90.00 DESC OF WORK: IRRIGATION SYSTEM INSTALLATION PARTIES INVOLVED: GEN CONTRA WATER WORKS INC PROPOWNER ROBERT SEIFERT PLUMBING ENGLAND PLUMBING INC 90.00 90.00 APPLICATION TOTALS 0 90.00 0 90.00 PROJECT TOTALS

Report generated: 06/04/2025 11:50

Page 110 hlee Program ID: pipiarpt



#### PERMITS ISSUED ANALYSIS

**MAY 2025** 

DEPARTMENT: COMMUNITY DEVELOPMEN
PROJECT : PARKING LOT COMMERCIAL DETAIL

APPLICATION REF EST COST LOCATION PARCEL CODE
OWNER

66596 5.376 2284 COUNTY LINE ROAD 19-32-351-021

HARRIS TR SVGS BANK TR 11 5374

PERMITS 05/01/25 - 05/31/25 PERMITS YEAR TO DATE
PERMIT NUMBER TYPE STATUS EST COST ISSUED EXPIRES EST VALUE FEES EST VALUE FEES
W20224535 PARKINGLOT ISSUED 5,376 05/08/25 11/04/25 0 85.00 0 85.00

DESC OF WORK:

PATCH ASPHALT AREAS

PARTIES INVOLVED:

GEN CONTRA SAFEGUARD SEALCOATING

PROPOWNER HARRIS TR SVGS BANK TR 11 5374

APPLICATION TOTALS 85.00 85.00

66794 21,220 734 SOUTH RANDALL ROAD 19-31-226-019
KOHL'S DEPARTMENT STORES

PERMITS 05/01/25 -05/31/25 PERMITS YEAR TO DATE PERMIT NUMBER TYPE STATUS EST COST ISSUED EXPIRES EST VALUE FEES **EST VALUE** FEES 21,220 05/27/25 11/23/25 w20224795 PARKINGLOT ISSUED 159.15 159.15

DESC OF WORK:

MILL AND OVERLAY 6,769 SQ FT @ 2" IN 10 AREAS

PARTIES INVOLVED:

GEN CONTRA PROFESSIONAL PAVING & CONCRETE CO INC

PROPOWNER KOHL'S DEPARTMENT STORES

APPLICATION TOTALS 159.15 159.15

66803 750 2375 SOUTH RANDALL ROAD 03-08-103-003

BROADSMORE CENTER LLC

PERMITS 05/01/25 - 05/31/25 PERMITS YEAR TO DATE EST COST ISSUED EXPIRES EST VALUE PERMIT NUMBER TYPE STATUS EST VALUE FEES FEES w20224793 PARKINGLOT ISSUED 750 05/27/25 11/23/25 85.00 85.00 DESC OF WORK: LINE MARKING-BLACK OUT HANDY CAP IN REAR OF BUILDING. LINE STALLS ASS HASH IN REAR LOT. PARTIES INVOLVED: GEN CONTRA MIDWEST SEALCOAT, INC PROPOWNER BROADSMORE CENTER LLC

 APPLICATION TOTALS
 85.00
 85.00

 PROJECT TOTALS
 0
 329.15
 0
 329.15

# Village of Algonquin

#### PERMITS ISSUED ANALYSIS

**MAY 2025** 

DEPARTMENT: COMMUNITY DEVELOPMEN
PROJECT : EVENT SPECIAL/ PUBLIC DETAIL

APPLICATION REF EST COST LOCATION PARCEL CODE OWNER 66149 1501 EAST ALGONOUIN ROAD 19-35-304-003 JEWEL C/O NEW ALBERTSONS INC PERMITS 05/01/25 -05/31/25 PERMITS YEAR TO DATE PERMIT NUMBER EST COST ISSUED EXPIRES EST VALUE FEES **TYPE STATUS FEES EST VALUE** Z20224441 SPEC EVENT ISSUED 0 05/02/25 07/31/25 150.00 150.00 DESC OF WORK: YEARLY GARDEN CENTER DISPLAY IN FRONT OF STORE JEWEL OSCO PARTIES INVOLVED: OTHER JEWEL C/O NEW ALBERTSONS INC PROPOWNER JEWEL C/O NEW ALBERTSONS INC 150.00 150.00 APPLICATION TOTALS 66499 826 SOUTH RANDALL ROAD 19-31-426-004 RANDALL HOLDINGS PERMITS 05/01/25 -05/31/25 PERMITS YEAR TO DATE PERMIT NUMBER TYPE STATUS EST COST ISSUED EXPIRES EST VALUE FEES **EST VALUE** FEES z20224437 SPEC EVENT ISSUED 0 05/02/25 07/31/25 100.00 100.00 DESC OF WORK: PET ADOPTION EVENT IN FRONT OF STORE MAY 3 AND 4. 10AM TO 2PM. FLOOR & DECOR PARTIES INVOLVED: OTHER FLOOR AND DECOR PROPOWNER RANDALL HOLDINGS TENANT FLOOR AND DECOR APPLICATION TOTALS 100.00 100.00 66785 2451 SOUTH RANDALL ROAD 03-08-151-004 RPS CAPITAL PERMITS 05/01/25 - 05/31/25 PERMITS YEAR TO DATE PERMIT NUMBER TYPE STATUS EST COST ISSUED EXPIRES EST VALUE FEES **EST VALUE FEES** z20224779 PUB EVENT ISSUED 0 05/27/25 08/25/25 50.00 50.00 DESC OF WORK: PEL FOR CAR SHOW 5-25-25, 10AM TO 3PM AMERICAS ANTIQUE MALL PARTIES INVOLVED: JULIE COPPEDGE OTHER PROPOWNER RPS CAPITAL APPLICATION TOTALS 50.00 50.00 0 PROJECT TOTALS 0 300.00 300.00



#### PERMITS ISSUED ANALYSIS

**MAY 2025** 

DEPARTMENT: COMMUNITY DEVELOPMEN

PROJECT : SIGN/ BANNER **DETAIL** 

APPLICATION REF EST COST LOCATION PARCEL CODE OWNER 1958 SOUTH RANDALL ROAD 03-06-226-005 65927 4.000 SHERRY DEVOGE

PERMITS 05/01/25 - 05/31/25 PERMITS YEAR TO DATE PERMIT NUMBER EST VALUE FEES **TYPE STATUS** EST COST ISSUED FXPTRFS FEES **EST VALUE** 4,000 05/30/25 08/28/25 135.00 135.00 S20224810 SIGN LIT ISSUED

DESC OF WORK:

SINGLE FACE ILLUMINATED WALL SIGN - CHANNEL LETTERS-SPENCERS

PARTIES INVOLVED:

ELECTRCIAN DECO GRAPHICS PROPOWNER SHERRY DEVOGE

SIGN BRIGHT SIGNS AND AWNINGS

135.00 135.00 APPLICATION TOTALS

65952 1900 SOUTH RANDALL ROAD 03-06-226-005 SHERRY DEVOGE

PERMITS 05/01/25 - 05/31/25 PERMITS YEAR TO DATE PERMIT NUMBER TYPE STATUS EST COST ISSUED EXPIRES EST VALUE FEES **EST VALUE** FEES S20224595 SIGN GRND ISSUED 500 05/14/25 11/10/25 180.00 180.00

DESC OF WORK:

MONUMENT PANEL, ILLUMINATED, DOUBLE SIDED. SOUTH SIGN #3 FRESH MARKET, 2 PANELS 14"H, 116"W, 11.28 SQ FT. SIGN #1

PARTIES INVOLVED:

GEN CONTRA CHICAGO SIGN GROUP PROPOWNER SHERRY DEVOGE CHICAGO SIGN GROUP SIGN

APPLICATION TOTALS 180.00 180.00

1900 SOUTH RANDALL ROAD 65962 500 03-06-226-005 SHERRY DEVOGE

PERMITS 05/01/25 - 05/31/25 PERMITS YEAR TO DATE PERMIT NUMBER EST COST ISSUED EXPIRES TYPE STATUS EST VALUE FEES **EST VALUE FEES** SIGN GRND ISSUED 500 05/14/25 11/10/25 180.00 180.00 S20224597

DESC OF WORK:

MONUMENT PANEL, ILLUMINATED, DOUBLE SIDED. SOUTH SIGN #3 DSW, 14"H, 116"W, 11.28 SQ FT. SIGN #2

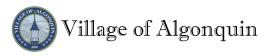
PARTIÉS INVÓLVED:

GEN CONTRA CHICAGO SIGN GROUP PROPOWNER SHERRY DEVOGE CHICAGO SIGN GROUP SIGN

180.00 180.00 APPLICATION TOTALS

65963 1900 SOUTH RANDALL ROAD 03-06-226-005

SHERRY DEVOGE



PERMITS ISSUED ANALYSIS PERMITS 05/01/25 - 05/31/25 PERMITS YEAR TO DATE PERMIT NUMBER STATUS EST COST ISSUED EXPIRES EST VALUE FEES EST VALUE FEES TYPE MAY 2025 DEPARTMENT: COMMUNITY DEVELOPMEN PROJECT : SIGN/ BANNER DETATI APPLICATION REF EST COST LOCATION PARCEL CODE OWNER S20224600 180.00 180.00 SIGN GRND ISSUED 500 05/14/25 11/10/25 0 DESC OF WORK: MONUMENT PANEL, ILLUMINATED, DOUBLE SIDED. SOUTH SIGN #3 FIVE BELOW, 14"H, 116"W, 11.28 SQ FT. SIGN #3 PARTIES INVOLVED: GEN CONTRA CHICAGO SIGN GROUP PROPOWNER SHERRY DEVOGE SIGN CHICAGO SIGN GROUP 180.00 APPLICATION TOTALS 180.00 65964 500 1900 SOUTH RANDALL ROAD 03-06-226-005 SHERRY DEVOGE PERMITS 05/01/25 - 05/31/25 PERMITS YEAR TO DATE PERMIT NUMBER **TYPE** EST COST ISSUED EXPIRES **EST VALUE** FEES **STATUS** EST VALUE **FEES** 180.00 S20224603 500 05/14/25 11/10/25 180.00 SIGN GRND ISSUED DESC OF WORK: MONUMENT PANEL, ILLUMINATED, DOUBLE SIDED. SOUTH SIGN #3 KIDS EMPIRE, 14"H, 116"W, 11.28 SQ FT. SIGN #4 PARTIES INVOLVED: GEN CONTRA CHICAGO SIGN GROUP PROPOWNER SHERRY DEVOGE SIGN CHICAGO SIGN GROUP APPLICATION TOTALS 180.00 180.00 65965 1900 SOUTH RANDALL ROAD 03-06-226-005 SHERRY DEVOGE PERMITS YEAR TO DATE PERMITS 05/01/25 - 05/31/25 PERMIT NUMBER EST COST ISSUED EXPIRES EST VALUE FEES **EST VALUE** FEES STATUS S20224605 151.00 SIGN GRND ISSUED 500 05/14/25 11/10/25 151.00 DESC OF WORK: MONUMENT PANEL, ILLUMINATED, DOUBLE SIDED. SOUTH SIGN #3 TE'AMO,  $10^{\rm H}$ H,  $57^{\rm H}$ W, 3.94 SQ FT. SIGN #5 PARTIES INVOLVED: GEN CONTRA CHICAGO SIGN GROUP PROPOWNER SHERRY DEVOGE CHICAGO SIGN GROUP SIGN 151.00 151.00 APPLICATION TOTALS 65966 500 1900 SOUTH RANDALL ROAD 03-06-226-005 SHERRY DEVOGE PERMITS YEAR TO DATE PERMITS 05/01/25 - 05/31/25 EST VALUE EST COST ISSUED EXPIRES PERMIT NUMBER STATUS EST VALUE FEES FEES 151.00 S20224607 SIGN GRND ISSUED 500 05/14/25 11/10/25 151.00

Report generated: 06/04/2025 11:50 h1ee Program ID: pipiarpt

DESC OF WORK:



#### **PERMITS ISSUED ANALYSIS**

 $\begin{array}{c} \textbf{MONUMENT PANEL, ILLUMINATED, DOUBLE SIDED. SOUTH SIGN \#3} \\ \text{CARTERS, } 10\text{"H, } 57\text{"W, } 3.94\text{ SQ FT. SIGN }\#6 \end{array}$ 

MAY 2025

DEPARTMENT: COMMUNITY DEVELOPMEN

PROJECT : SIGN/ BANNER DETAIL

APPLICATION REF	EST COST	LOCATION OWNER			PARCEL CODE			
PARTIES INVOLVED: GEN CONTRA CHICAG PROPOWNER SHERR' SIGN CHICAG		UP						
APPLICATION TOTALS						151.00		151.00
65967	500	1900 SOUTH RAN	DALL ROAD		03-06-226-005			
		SHERRY DEVOGE						
					PERMITS 05/01/25	- 05/31/25	PERMITS YEAR	TO DATE
PERMIT NUMBER	TYPE		COST ISSUED	EXPIRES	EST VALUE	FEES	EST VALUE	FEES
S20224609 DESC OF WORK:	SIGN GRND	ISSUED	500 05/14/25	11/10/25	0	151.00	0	151.00
MONUMENT PANEL, 1 PANDORA, 10"H, 5			SOUTH SIGN #3					
PARTIES INVOLVED:	•	•						
GEN CONTRA CHICAG PROPOWNER SHERRY		UP						
	GO SIGN GRO	UP						
ADDITION TOTALS						151 00		151 00
APPLICATION TOTALS 65968	500	1900 SOUTH RAN	DALL BOAD		03-06-226-005	151.00		151.00
03908	300	SHERRY DEVOGE	DALL KUAD		03-00-220-003			
					DEDUTE: 05 /01 /25	05 /21 /25	DEDUTES VEAR	TO 0475
PERMIT NUMBER	TYPE	STATUS EST	COST ISSUED	EXPIRES	PERMITS 05/01/25 EST VALUE	- U5/31/25 FEES	PERMITS YEAR EST VALUE	FEES
s20224611	SIGN GRND		500 05/14/25		0	151.00	0	151.00
DESC OF WORK:	EL LUMENATED	DOUBLE CIDED	COUTH CTCN #2					
MONUMENT PANEL, I								
PARTIES INVOLVED:	,	•						
GEN CONTRA CHICAG PROPOWNER SHERRY		UP						
	GO SIGN GRO	UP						
						151 00		151 00
APPLICATION TOTALS 65972	500	1900 SOUTH RAN	DALL BOAD		03-06-226-005	151.00		151.00
03972	300	SHERRY DEVOGE	DALL KUAD		03-00-220-003			
					DEDUTE: 05 /01 /25	05 /21 /25	DEDUTES VEAR	TO 0475
PERMIT NUMBER	TYPE	STATUS EST	COST ISSUED	EXPIRES	PERMITS 05/01/25 EST VALUE	- 05/31/25 FEES	PERMITS YEAR EST VALUE	TO DATE FEES
s20224615	SIGN GRND		500 05/14/25		0	156.00	0	156.00
DESC OF WORK:  MONUMENT PANEL, 3	TI I IIMTNATED	DOUBLE STOP	SOUTH STON #2					
THE GOOD FEET, 10								
PARTIES INVOLVED:		•						
GEN CONTRA CHICAG	GO SIGN GRO	UP						

# Village of Algonquin

### **PERMITS ISSUED ANALYSIS**

PROPOWNER SHERRY DEVOGE

MAY 2025

DEPARTMENT: COMMUNITY DEVELOPMEN

PROJECT : SIGN/ BANNER DETAIL

PROJECT : SIGN/ BANNER		DETAIL
APPLICATION REF EST COST LOCATION OWNER	PARCEL CODE	
SIGN CHICAGO SIGN GROUP		
APPLICATION TOTALS	156.00	156.00
65974 500 1900 SOUTH RANDALL ROAD SHERRY DEVOGE	03-06-226-005	
5/12/MAX 527032	DEDUTTO 05 /01 /25 05 /21 /25	
PERMIT NUMBER TYPE STATUS EST COST ISSUED EXPIRES	PERMITS 05/01/25 - 05/31/25 EST VALUE FEES	PERMITS YEAR TO DATE EST VALUE FEES
\$20224617	0 149.00	0 149.00
MONUMENT PANEL, ILLUMINATED, DOUBLE SIDED. SOUTH SIGN #3 BLEND JUICERY, 8"H, 63"W, 3.52 SQ FT. SIGN #11		
PARTIES INVOLVED: GEN CONTRA CHICAGO SIGN GROUP		
PROPOWNER SHERRY DEVOGE		
SIGN CHICAGO SIGN GROUP		
APPLICATION TOTALS 65975 500 1900 SOUTH RANDALL ROAD	149.00	149.00
65975 500 1900 SOUTH RANDALL ROAD SHERRY DEVOGE	03-06-226-005	
	PERMITS 05/01/25 - 05/31/25	PERMITS YEAR TO DATE
PERMIT NUMBER TYPE STATUS EST COST ISSUED EXPIRES	EST VALUE FEES	EST VALUE FEES
\$20224619	0 149.00	0 149.00
MONUMENT PANEL, ILLUMINATED, DOUBLE SIDED. SOUTH SIGN #3 HOTWORX, 8"H, 63"W, 3.52 SQ FT. SIGN #12		
PARTIES INVOLVED:		
GEN CONTRA CHICAGO SIGN GROUP PROPOWNER SHERRY DEVOGE		
SIGN CHICAGO SIGN GROUP		
APPLICATION TOTALS	149.00	149.00
65976 500 1900 SOUTH RANDALL ROAD SHERRY DEVOGE	03-06-226-005	
SHERRI DEVOGE		
PERMIT NUMBER TYPE STATUS EST COST ISSUED EXPIRES	PERMITS 05/01/25 - 05/31/25 EST VALUE FEES	PERMITS YEAR TO DATE EST VALUE FEES
S20224622 SIGN GRND ISSUED 500 05/14/25 11/10/25 DESC OF WORK:		0 149.00
MONUMENT PANEL, ILLUMINATED, DOUBLE SIDED. SOUTH SIGN #3		
PVOLVE, 8"H, 63"W, 3.52 SQ FT. SIGN #13 PARTIES INVOLVED:		
GEN CONTRA CHICAGO SIGN GROUP		
PROPOWNER SHERRY DEVOGE SIGN CHICAGO SIGN GROUP		
APPLICATION TOTALS	149.00	149.00
	1.5.00	113.00




#### PERMITS ISSUED ANALYSIS

65977 500 1900 SOUTH RANDALL ROAD

SHERRY DEVOGE

03-06-226-005

PERMITS 05/01/25 - 05/31/25 PERMITS YEAR TO DATE PERMIT NUMBER TYPE STATUS EST COST ISSUED **EXPIRES** EST VALUE FEES EST VALUE FEES MAY 2025 DEPARTMENT: COMMUNITY DEVELOPMEN PROJECT : SIGN/ BANNER DETAIL APPLICATION REF EST COST LOCATION PARCEL CODE OWNER S20224624 0 SIGN GRND ISSUED 500 05/14/25 11/10/25 149.00 0 149.00 DESC OF WORK: MONUMENT PANEL. ILLUMINATED. DOUBLE SIDED. SOUTH SIGN #3 V'S BARBER, 8"H, 63"W, 3.52 SQ FT. SIGN #14 PARTIES INVOLVED: GEN CONTRA CHICAGO SIGN GROUP PROPOWNER SHERRY DEVOGE SIGN CHICAGO SIGN GROUP APPLICATION TOTALS 149.00 149.00 65980 1900 SOUTH RANDALL ROAD 03-06-226-005 SHERRY DEVOGE PERMITS 05/01/25 - 05/31/25 PERMITS YEAR TO DATE PERMIT NUMBER EST COST ISSUED EXPIRES EST VALUE FEES 180.00 EST VALUE **TYPE** STATUS **FEES** 500 05/14/25 11/10/25 S20224626 SIGN GRND ISSUED 180.00 DESC OF WORK: MONUMENT PANEL, ILLUMINATED, DOUBLE SIDED. CENTER SIGN #1 DICK'S, 14"H, 116"W, 11.28 SQ FT. SIGN #1 PARTIES ÍNVOLVÉD: GEN CONTRA CHICAGO SIGN GROUP PROPOWNER SHERRY DEVOGE SIGN CHICAGO SIGN GROUP 180.00 180.00 APPLICATION TOTALS 65981 500 1900 SOUTH RANDALL ROAD 03-06-226-005 SHERRY DEVOGE PERMITS 05/01/25 - 05/31/25 PERMITS YEAR TO DATE PERMIT NUMBER **TYPE** STATUS EST COST ISSUED EXPIRES EST VALUE FEES **EST VALUE** FEES 500 05/14/25 11/10/25 180.00 S20224629 SIGN GRND ISSUED 180.00 DESC OF WORK: MONUMENT PANEL, ILLUMINATED, DOUBLE SIDED. CENTER SIGN #1 OLD NAVY, 14"H, 116"W, 11.28 SQ FT. SIGN #2 PARTIES INVOLVED: GEN CONTRA CHICAGO SIGN GROUP PROPOWNER SHERRY DEVOGE SIGN CHICAGO SIGN GROUP APPLICATION TOTALS 180.00 180.00 65983 1900 SOUTH RANDALL ROAD 03-06-226-005 SHERRY DEVOGE




#### PERMITS ISSUED ANALYSIS

PERMITS 05/01/25 - 05/31/25 PERMITS YEAR TO DATE PERMIT NUMBER STATUS EST COST ISSUED EXPIRES EST VALUE FEES EST VALUE FEES TYPE MAY 2025 DEPARTMENT: COMMUNITY DEVELOPMEN PROJECT : SIGN/ BANNER DETATI APPLICATION REF EST COST LOCATION PARCEL CODE OWNER S20224631 0 180.00 180.00 SIGN GRND ISSUED 500 05/14/25 11/10/25 DESC OF WORK: MONUMENT PANEL, ILLUMINATED, DOUBLE SIDED. CENTER SIGN #1 ROSS DRESS FOR LESS, 14"H, 116"W, 11.28 SQ FT. SIGN #3 PARTIES INVOLVED: GEN CONTRA CHICAGO SIGN GROUP PROPOWNER SHERRY DEVOGE SIGN CHICAGO SIGN GROUP APPLICATION TOTALS 180.00 180.00 65984 500 1900 SOUTH RANDALL ROAD 03-06-226-005 SHERRY DEVOGE PERMITS 05/01/25 - 05/31/25 PERMITS YEAR TO DATE PERMIT NUMBER **TYPE** EST COST ISSUED EXPIRES **EST VALUE** FEES **STATUS** EST VALUE **FEES** 180.00 S20224633 SIGN GRND 500 05/14/25 11/10/25 180.00 ISSUED DESC OF WORK: MONUMENT PANEL, ILLUMINATED, DOUBLE SIDED. CENTER SIGN #1 NORDSTROM RACK. 14"H. 116"W. 11.28 SO FT. SIGN #4 PARTIES INVOLVED: GEN CONTRA CHICAGO SIGN GROUP PROPOWNER SHERRY DEVOGE SIGN CHICAGO SIGN GROUP APPLICATION TOTALS 180.00 180.00 65985 1900 SOUTH RANDALL ROAD 03-06-226-005 SHERRY DEVOGE PERMITS YEAR TO DATE PERMITS 05/01/25 - 05/31/25 PERMIT NUMBER EST COST ISSUED EXPIRES EST VALUE FEES **EST VALUE** FEES STATUS S20224635 SIGN GRND ISSUED 500 05/14/25 11/10/25 151.00 151.00 DESC OF WORK: MONUMENT PANEL, ILLUMINATED, DOUBLE SIDED. CENTER SIGN #1 TILLYS, 10"H, 57"W, 3.94 SQ FT. SIGN #5 PARTIES INVOLVED: GEN CONTRA CHICAGO SIGN GROUP PROPOWNER SHERRY DEVOGE CHICAGO SIGN GROUP SIGN 151.00 151.00 APPLICATION TOTALS 65986 500 1900 SOUTH RANDALL ROAD 03-06-226-005 SHERRY DEVOGE PERMITS YEAR TO DATE PERMITS 05/01/25 - 05/31/25 EST VALUE EST COST ISSUED EXPIRES PERMIT NUMBER STATUS EST VALUE FEES FEES 151.00 S20224637 SIGN GRND ISSUED 500 05/14/25 11/10/25 151.00

Report generated: 06/04/2025 11:50 h1ee Program ID: pipiarpt

DESC OF WORK:



#### **PERMITS ISSUED ANALYSIS**

MONUMENT PANEL, ILLUMINATED, DOUBLE SIDED. CENTER SIGN #1

CLAIRE'S, 10"H, 57"W, 3.94 SQ FT. SIGN #6

MAY 2025

DEPARTMENT: COMMUNITY DEVELOPMEN

PROJECT : SIGN/ BANNER DETAIL

APPLICATION REF	EST COST	LOCATION OWNER			PARCEL CODE			
PARTIES INVOLVED: GEN CONTRA CHICAG PROPOWNER SHERRY SIGN CHICAG		UP						
APPLICATION TOTALS						151.00		151.00
65987	500	1900 SOUTH RAN	IDALL ROAD		03-06-226-005			
		SHERRY DEVOGE						
DEDMIT NUMBER	TYPE	STATUS EST	COST ISSUED	EXPIRES	PERMITS 05/01/25 -		PERMITS YEAR EST VALUE	R TO DATE FEES
PERMIT NUMBER S20224639	SIGN GRND		500 05/14/2		EST VALUE 0	FEES 151.00	0	151.00
DESC OF WORK:	LLUMTNATED	DOUBLE CIDED	CENTER STON	<b>#1</b>				
MONUMENT PANEL, I TORRID, 10"H, 57"			CENTER SIGN 1	71				
PARTIES INVOLVED: GEN CONTRA CHICAG	O STON CRO	UD						
PROPOWNER SHERRY		UP						
SIGN CHICAG	O SIGN GRO	UP						
APPLICATION TOTALS						151.00		151.00
65988	500	1900 SOUTH RAN	IDALL ROAD		03-06-226-005			
		SHERRY DEVOGE						
					PERMITS 05/01/25 -		PERMITS YEAR	
PERMIT NUMBER S20224640	TYPE SIGN GRND		COST ISSUED 500 05/14/2!	EXPIRES 11/10/25	EST VALUE 0	FEES 151.00	EST VALUE 0	FEES 151,00
DESC OF WORK:				, ,	· ·	131.00	v	131.00
MONUMENT PANEL, I SPENCERS, 10"H, 5			CENTER SIGN 7	#1				
PARTIES INVOLVED:	,	•						
GEN CONTRA CHICAG PROPOWNER SHERRY		UP						
	O SIGN GRO	UP						
APPLICATION TOTALS						151.00		151.00
65989	500	1900 SOUTH RAN	IDALL ROAD		03-06-226-005	131.00		131.00
		SHERRY DEVOGE						
					PERMITS 05/01/25 -	05/31/25	PERMITS YEAR	R TO DAT <u>E</u>
PERMIT NUMBER	TYPE		COST ISSUED	EXPIRES	EST VALUE	FEES	EST VALUE	FEES
S20224596 DESC OF WORK:	SIGN GRND	ISSUED	500 05/14/2	5 11/10/25	0	156.00	0	156.00
MONUMENT PANEL, I				#1				
AMERICAN EAGLE, 1 PARTIES INVOLVED:	U"H, /4"W,	5.12 SQ FT. SI	.GN #9					
GEN CONTRA CHICAG	O SIGN GRO	UP						



### **PERMITS ISSUED ANALYSIS**


PROPOWNER SHERRY DEVOGE

MAY 2025

DEPARTMENT: COMMUNITY DEVELOPMEN

PROJECT : SIGN/ BANNER DETAIL

PROJECT : SIGN/ BANNER				DETAIL
APPLICATION REF EST COST LOCATION OWNER	PARCEL CODE			
SIGN CHICAGO SIGN GROUP				
APPLICATION TOTALS	22 26 226 226	156.00		156.00
65990 500 1900 SOUTH RANDALL ROAD SHERRY DEVOGE	03-06-226-005			
	DEDUTTS OF /01 /25	05 /21 /25	DEDMITS VEAD	TO DATE
PERMIT NUMBER TYPE STATUS EST COST ISSUED EXPIRES	PERMITS 05/01/25 - EST VALUE	FEES	PERMITS YEAR EST VALUE	FEES
\$20224598	0	156.00	0	156.00
MONUMENT PANEL, ILLUMINATED, DOUBLE SIDED. CENTER SIGN #1 APRICOT LANE, 10"H, 74"W, 5.12 SQ FT. SIGN #10				
PARTIES INVOLVED:  GEN CONTRA CHICAGO SIGN GROUP PROPOWNER SHERRY DEVOGE SIGN CHICAGO SIGN GROUP				
APPLICATION TOTALS		156.00		156.00
65992 500 1900 SOUTH RANDALL ROAD	03-06-226-005	130.00		130.00
SHERRY DEVOGE				
	PERMITS 05/01/25 -		PERMITS YEAR	
PERMIT NUMBER TYPE STATUS EST COST ISSUED EXPIRES S20224602 SIGN GRND ISSUED 500 05/14/25 11/10/25	EST VALUE 0	FEES 149.00	EST VALUE 0	FEES 149.00
DESC OF WORK: MONUMENT PANEL, ILLUMINATED, DOUBLE SIDED. CENTER SIGN #1				
SALON LOFTS, 8"H, 63"W, 3.52 SQ FT. SIGN #11				
PARTIES INVOLVED: GEN CONTRA CHICAGO SIGN GROUP				
PROPOWNER SHERRY DEVOGE				
SIGN CHICAGO SIGN GROUP				
APPLICATION TOTALS	03 00 330 005	149.00		149.00
65993 500 1900 SOUTH RANDALL ROAD SHERRY DEVOGE	03-06-226-005			
	PERMITS 05/01/25 -	N5 /31 /25	PERMITS YEAR	TO DATE
PERMIT NUMBER TYPE STATUS EST COST ISSUED EXPIRES	EST VALUE	FEES	EST VALUE	FEES
\$20224604	0	149.00	0	149.00
MONUMENT PANEL, ILLUMINATED, DOUBLE SIDED. CENTER SIGN #1				
PRIME IV, 8"H, 63"W, 3.52 SQ FT. SIGN #12 PARTIES INVOLVED:				
GEN CONTRA CHICAGO SIGN GROUP PROPOWNER SHERRY DEVOGE				
SIGN CHICAGO SIGN GROUP				
APPLICATION TOTALS		149.00		149.00



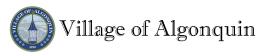
#### PERMITS ISSUED ANALYSIS

65994 500 1900 SOUTH RANDALL ROAD

SHERRY DEVOGE

03-06-226-005

PERMITS 05/01/25 - 05/31/25 PERMITS YEAR TO DATE PERMIT NUMBER TYPE STATUS EST COST ISSUED **EXPIRES** EST VALUE FEES EST VALUE FEES MAY 2025 DEPARTMENT: COMMUNITY DEVELOPMEN PROJECT : SIGN/ BANNER DETAIL APPLICATION REF EST COST LOCATION PARCEL CODE OWNER S20224606 SIGN GRND ISSUED 0 149.00 500 05/14/25 11/10/25 0 149.00 DESC OF WORK: MONUMENT PANEL, ILLUMINATED, DOUBLE SIDED. CENTER SIGN #1 COCO NAIL BAR, 8"H, 63"W, 3.52 SQ FT. SIGN #13 PARTIES INVOLVED: GEN CONTRA CHICAGO SIGN GROUP PROPOWNER SHERRY DEVOGE SIGN CHICAGO SIGN GROUP APPLICATION TOTALS 149.00 149.00 65995 1900 SOUTH RANDALL ROAD 03-06-226-005 SHERRY DEVOGE PERMITS 05/01/25 - 05/31/25 PERMITS YEAR TO DATE PERMIT NUMBER EST COST ISSUED EXPIRES EST VALUE FEES 149.00 EST VALUE **TYPE** STATUS **FEES** 500 05/14/25 11/10/25 S20224608 SIGN GRND ISSUED 149.00 DESC OF WORK: MONUMENT PANEL, ILLUMINATED, DOUBLE SIDED. CENTER SIGN #1 EUROPEAN WAX, 8"H, 63"W, 3.52 SQ FT. SIGN #14 PARTIES INVOLVÉD: GEN CONTRA CHICAGO SIGN GROUP PROPOWNER SHERRY DEVOGE SIGN CHICAGO SIGN GROUP 149.00 149.00 APPLICATION TOTALS 65997 500 1900 SOUTH RANDALL ROAD 03-06-226-005 SHERRY DEVOGE PERMITS 05/01/25 - 05/31/25 PERMITS YEAR TO DATE PERMIT NUMBER **TYPE** STATUS EST COST ISSUED EXPIRES EST VALUE FEES **EST VALUE FEES** 500 05/14/25 11/10/25 180.00 S20224610 SIGN GRND ISSUED 180.00 DESC OF WORK: MONUMENT PANEL, ILLUMINATED, DOUBLE SIDED. NORTH SIGN #2 BARNES AND NOBLE, 14"H, 116"W, 11.28 SQ FT. SIGN #1 PARTIES INVOLVED: GEN CONTRA CHICAGO SIGN GROUP PROPOWNER SHERRY DEVOGE SIGN CHICAGO SIGN GROUP APPLICATION TOTALS 180.00 180.00 65998 1900 SOUTH RANDALL ROAD 03-06-226-005 SHERRY DEVOGE



PERMITS ISSUED ANALYSIS PERMITS 05/01/25 - 05/31/25 PERMITS YEAR TO DATE PERMIT NUMBER STATUS EST COST ISSUED EXPIRES EST VALUE FEES EST VALUE FEES TYPE MAY 2025 DEPARTMENT: COMMUNITY DEVELOPMEN PROJECT : SIGN/ BANNER DETATI APPLICATION REF EST COST LOCATION PARCEL CODE OWNER S20224612 180.00 180.00 SIGN GRND ISSUED 500 05/14/25 11/10/25 0 DESC OF WORK: MONUMENT PANEL, ILLUMINATED, DOUBLE SIDED. NORTH SIGN #2 TRADER JOE'S, 14"H, 116"W, 11.28 SQ FT. SIGN #2 PARTIES INVOLVED: GEN CONTRA CHICAGO SIGN GROUP PROPOWNER SHERRY DEVOGE SIGN CHICAGO SIGN GROUP APPLICATION TOTALS 180.00 180.00 65999 500 1900 SOUTH RANDALL ROAD 03-06-226-005 SHERRY DEVOGE PERMITS 05/01/25 - 05/31/25 PERMITS YEAR TO DATE PERMIT NUMBER **TYPE** EST COST ISSUED EXPIRES **EST VALUE** FEES **STATUS** EST VALUE **FEES** 180.00 S20224614 500 05/14/25 11/10/25 180.00 SIGN GRND ISSUED DESC OF WORK: MONUMENT PANEL, ILLUMINATED, DOUBLE SIDED. NORTH SIGN #2 BOB'S DISCOUNT FURNITURE, 14"H, 116"W, 11.28 SO FT, SIGN #3 PARTIES INVOLVED: GEN CONTRA CHICAGO SIGN GROUP PROPOWNER SHERRY DEVOGE SIGN CHICAGO SIGN GROUP APPLICATION TOTALS 180.00 180.00 66000 1900 SOUTH RANDALL ROAD 03-06-226-005 SHERRY DEVOGE PERMITS 05/01/25 - 05/31/25 PERMITS YEAR TO DATE FEES PERMIT NUMBER EST COST ISSUED EXPIRES EST VALUE **EST VALUE** FEES STATUS S20224616 SIGN GRND ISSUED 500 05/14/25 11/10/25 180.00 180.00 DESC OF WORK: MONUMENT PANEL, ILLUMINATED, DOUBLE SIDED. NORTH SIGN #2 ULTA, 14"H, 116"W, 11.28 SQ FT. SIGN #4 PARTIES INVOLVED: GEN CONTRA CHICAGO SIGN GROUP PROPOWNER SHERRY DEVOGE CHICAGO SIGN GROUP SIGN 180.00 180.00 APPLICATION TOTALS 66001 500 1900 SOUTH RANDALL ROAD 03-06-226-005 SHERRY DEVOGE PERMITS YEAR TO DATE PERMITS 05/01/25 - 05/31/25 EST VALUE EST COST ISSUED EXPIRES PERMIT NUMBER STATUS EST VALUE FEES FEES

500 05/14/25 11/10/25

Report generated: 06/04/2025 11:50 User: hlee Program ID: pipiarpt

SIGN GRND ISSUED

S20224618

DESC OF WORK:

151.00

151.00



#### **PERMITS ISSUED ANALYSIS**

MONUMENT PANEL, ILLUMINATED, DOUBLE SIDED. NORTH SIGN #2
J. CREW, 10"H, 57"W, 3.94 SQ FT. SIGN #5

MAY 2025

DEPARTMENT: COMMUNITY DEVELOPMEN

PROJECT : SIGN/ BANNER DETAIL

APPLICATION REF ES	ST COST LOCAT OWNER			PARCEL CODE			
PARTIES INVOLVED: GEN CONTRA CHICAGO S PROPOWNER SHERRY DE SIGN CHICAGO S	SIGN GROUP	`					
APPLICATION TOTALS					151.00		151.00
66002		SOUTH RANDALL ROA	D	03-06-226-005			
	SHERR	RY DEVOGE					
				PERMITS 05/01/25 -	05/31/25	PERMITS YEAR	TO DATE
	PE STAT			EST VALUE	FEES	EST VALUE	FEES
S20224621 SI DESC OF WORK:	IGN GRND ISSU	JED 200 03	/14/25 11/10/25	0	151.00	0	151.00
MONUMENT PANEL, ILLU ZUMIEZ, 10"H, 57"W,			IGN #2				
PARTIES INVOLVED: GEN CONTRA CHICAGO S	TCN CROUP						
PROPOWNER SHERRY DE							
SIGN CHICAGO S	SIGN GROUP						
APPLICATION TOTALS					151.00		151.00
66003	500 1900	SOUTH RANDALL ROA	D	03-06-226-005	131100		131100
	SHERR	RY DEVOGE					
				PERMITS 05/01/25 -	05/31/25	PERMITS YEAR	TO DATE
	PE STAT			EST VALUE	FEES	EST VALUE	FEES
S20224623 SI DESC OF WORK:	GN GRND ISSU	JED 500 05	/14/25 11/10/25	0	151.00	0	151.00
MONUMENT PANEL, ILLU	JMINATED, DOUB	BLE SIDED. NORTH S	IGN #2				
TAP HOUSE, 10"H, 57"	'w, 3.94 SQ FT	Γ. SIGN #7					
PARTIES INVOLVED: GEN CONTRA CHICAGO S	SIGN GROUP						
PROPOWNER SHERRY DE	VOGE						
SIGN CHICAGO S	SIGN GROUP						
APPLICATION TOTALS					151.00		151.00
66004		SOUTH RANDALL ROA	D	03-06-226-005			
	SHERR	RY DEVOGE					
				PERMITS 05/01/25 -		PERMITS YEAR	
_	PE STAT		SUED EXPIRES /14/25 11/10/25	EST VALUE 0	FEES 151.00	EST VALUE 0	FEES 151.00
DESC OF WORK:	מואט אוטט 1330.	JUU 03	/ T-1/ T) TT/ TO/ 23	U	131.00	U	131.00
MONUMENT PANEL, ILLU			IGN #2				
XFINITY, 10"H, 57"W, PARTIES INVOLVED:	3.94 SQ FT.	SIGN #8					
GEN CONTRA CHICAGO S	SIGN GROUP						



### **PERMITS ISSUED ANALYSIS**


PROPOWNER SHERRY DEVOGE

MAY 2025

DEPARTMENT: COMMUNITY DEVELOPMEN

PROJECT : SIGN/ BANNER DETAIL

PROJECT : SIGN/ BANNER				DETAIL
APPLICATION REF EST COST LOCATION OWNER	PARCEL CODE			
SIGN CHICAGO SIGN GROUP				
APPLICATION TOTALS		151.00		151.00
66005 500 1900 SOUTH RANDALL ROAD SHERRY DEVOGE	03-06-226-005			
	PERMITS 05/01/25	OF /21 /2F	DEDMITS VEAD	TO DATE
PERMIT NUMBER TYPE STATUS EST COST ISSUED EXPIRES	EST VALUE	FEES	PERMITS YEAR EST VALUE	FEES
\$20224628	0	156.00	0	156.00
MONUMENT PANEL, ILLUMINATED, DOUBLE SIDED. NORTH SIGN #2				
BATH AND BODY WORKS, 10"H, 74"W, 5.12 SQ FT. SIGN #9 PARTIES INVOLVED:				
GEN CONTRA CHICAGO SIGN GROUP PROPOWNER SHERRY DEVOGE				
SIGN CHICAGO SIGN GROUP				
APPLICATION TOTALS		156.00		156.00
66006 500 1900 SOUTH RANDALL ROAD	03-06-226-005			
SHERRY DEVOGE				
PERMIT NUMBER TYPE STATUS EST COST ISSUED EXPIRES	PERMITS 05/01/25 EST VALUE	- 05/31/25 FEES	PERMITS YEAR EST VALUE	TO DATE FEES
S20224630 SIGN GRND ISSUED 500 05/14/25 11/10/25	0	156.00	0	156.00
DESC OF WORK: MONUMENT PANEL, ILLUMINATED, DOUBLE SIDED. NORTH SIGN #2				
VICTORIA'S SECRET, 10"H, 74"W, 5.12 SQ FT. SIGN #10 PARTIES INVOLVED:				
GEN CONTRA CHICAGO SIGN GROUP				
PROPOWNER SHERRY DEVOGE SIGN CHICAGO SIGN GROUP				
		156.00		156.00
APPLICATION TOTALS 66007 500 1900 SOUTH RANDALL ROAD	03-06-226-005	136.00		156.00
SHERRY DEVOGE				
	PERMITS 05/01/25	- 05/31/25	PERMITS YEAR	TO DATE
PERMIT NUMBER TYPE STATUS EST COST ISSUED EXPIRES S20224632 SIGN GRND ISSUED 500 05/14/25 11/10/25	EST VALUE 0	FEES 149.00	EST VALUE 0	FEES 149.00
DESC OF WORK:				
MONUMENT PANEL, ILLUMINATED, DOUBLE SIDED. NORTH SIGN #2 LENSCRAFTERS, 8"H, 63"W, 3.52 SQ FT. SIGN #11				
PARTIES INVOLVED: GEN CONTRA CHICAGO SIGN GROUP				
PROPOWNER SHERRY DEVOGE				
SIGN CHICAGO SIGN GROUP				
APPLICATION TOTALS		149.00		149.00




#### PERMITS ISSUED ANALYSIS

66008 500 1900 SOUTH RANDALL ROAD

SHERRY DEVOGE

03-06-226-005

PERMITS 05/01/25 - 05/31/25 PERMITS YEAR TO DATE PERMIT NUMBER TYPE STATUS EST COST ISSUED **EXPIRES** EST VALUE FEES EST VALUE FEES MAY 2025 DEPARTMENT: COMMUNITY DEVELOPMEN PROJECT : SIGN/ BANNER DETAIL APPLICATION REF EST COST LOCATION PARCEL CODE OWNER S20224636 0 SIGN GRND ISSUED 500 05/14/25 11/10/25 149.00 0 149.00 DESC OF WORK: MONUMENT PANEL, ILLUMINATED, DOUBLE SIDED. NORTH SIGN #2 MR. KIMCHI BBQ, 8"H, 63"W, 3.52 SQ FT. SIGN #13 PARTIES INVOLVED: GEN CONTRA CHICAGO SIGN GROUP PROPOWNER SHERRY DEVOGE SIGN CHICAGO SIGN GROUP APPLICATION TOTALS 149.00 149.00 66009 1900 SOUTH RANDALL ROAD 03-06-226-005 SHERRY DEVOGE PERMITS 05/01/25 - 05/31/25 PERMITS YEAR TO DATE EST VALUE EST COST ISSUED EXPIRES EST VALUE FEES 149.00 PERMIT NUMBER **TYPE** STATUS **FEES** 500 05/14/25 11/10/25 S20224638 SIGN GRND ISSUED 149.00 DESC OF WORK: MONUMENT PANEL, ILLUMINATED, DOUBLE SIDED. NORTH SIGN #2 THE TILE SHOP, 8"H, 63"W, 3.52 SQ FT. SIGN #14 PARTIES INVOLVED: GEN CONTRA CHICAGO SIGN GROUP PROPOWNER SHERRY DEVOGE SIGN CHICAGO SIGN GROUP 149.00 149.00 APPLICATION TOTALS 66190 1,000 1806 SOUTH RANDALL ROAD 03-06-226-004 SHERRY DEVOGE PERMITS 05/01/25 - 05/31/25 PERMITS YEAR TO DATE PERMIT NUMBER **TYPE** STATUS EST COST ISSUED EXPIRES EST VALUE FEES **EST VALUE FEES** 1,000 05/22/25 11/18/25 S20224755 SIGN GRND ISSUED 135.00 135.00 DESC OF WORK: REPLACE ILLUMINATED WALL SIGN J CREW FACTORY, 16.04' x 5.39', 86.46 sf PARTIES INVOLVED: PROPOWNER SHERRY DEVOGE SIGN OMEGA SIGN & LIGHTING INC 135.00 APPLICATION TOTALS 135.00 66192 1,000 1806 SOUTH RANDALL ROAD 03-06-226-004 SHERRY DEVOGE PERMITS 05/01/25 - 05/31/25 PERMITS YEAR TO DATE



PERMITS ISSUED ANALYSIS

PERMIT NUMBER TYPE STATUS EST COST ISSUED EXPIRES EST VALUE FEES EST VALUE FEES

MAY 2025

DEPARTMENT: COMMUNITY DEVELOPMEN

PROJECT : SIGN/ BANNER DETAIL

APPLICATION REF EST COST LOCATION PARCEL CODE

OWNER

\$20224756 SIGN GRND ISSUED 1,000 05/22/25 11/18/25 0 75.00 0 75.00

DESC OF WORK:

BLADE SIGN, 18" x 36", NON-ILLUMINATED

J CREW FACTORY PARTIES INVOLVED:

PROPOWNER SHERRY DEVOGE

SIGN OMEGA SIGN & LIGHTING INC

APPLICATION TOTALS 75.00 75.00

66504 2,600 2288 COUNTY LINE ROAD 19-32-351-021

HARRIS TR SVGS BANK TR 11 5374

PERMIT NUMBER TYPE STATUS EST COST ISSUED EXPIRES EST VALUE FEES EST VALUE FEES S20224787 SIGN WALL ISSUED 2,600 05/27/25 08/25/25 0 75.00 0 75.00

DESC OF WORK:
NEW SINGLE FACE, NON-ILLUMINATED WALL SIGN

2'8"X7'W, 18.62 SQ FT-ILLINOIS BONE AND JOINT

PARTIES INVOLVED:

GEN CONTRA EXPRESS SIGNS AND LIGHTING MAINTENANCE PROPOWNER HARRIS TR SVGS BANK TR 11 5374

SIGN EXPRESS SIGNS AND LIGHTING MAINTENANCE

APPLICATION TOTALS 75.00 75.00

66534 0 1700 SOUTH RANDALL ROAD 03-06-226-005 SHERRY DEVOGE

PERMIT NUMBER TYPE STATUS EST COST ISSUED EXPIRES EST VALUE FEES EST VALUE FEES S20224526 SIGN GRND ISSUED 0 05/07/25 05/28/25 0 40.00 0 40.00

DESC OF WORK:

MR KIMCHI GRAND OPENING

TEMP WALL BANNER 3' X 11'. 33SF

PARTIES INVOLVED:

PROPOWNER SHERRY DEVOGE SIGN YOUNGKEE LEE TENANT YOUNGKEE LEE

APPLICATION TOTALS 40.00 40.00

66535 0 1700 SOUTH RANDALL ROAD 03-06-226-005 SHERRY DEVOGE

PERMITS 05/01/25 - 05/31/25 PERMITS YEAR TO DATE
PERMIT NUMBER TYPE STATUS EST COST ISSUED EXPIRES EST VALUE FEES
S20224527 SIGN GRND ISSUED 0 05/07/25 05/28/25 0 40.00 0 40.00

DESC OF WORK:

MR KIMCHI GRAND OPENING

TEMP WALL BANNER 1' X 6', 6SF

# Village of Algonquin

# **PERMITS ISSUED ANALYSIS**

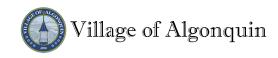
PARTIES INVOLVED:

MAY 2025

DEPARTMENT: COMMUNITY DEVELOPMEN

PROJECT : SIGN/ BANNER DETAIL

APPLICATION REF	EST COST LOCATION OWNER		PARCEL CODE			
PROPOWNER SHERRY SIGN YOUNGKE TENANT YOUNGKE	DEVOGE EE LEE					
APPLICATION TOTALS				40.00		40.00
66552		ΓΗ RANDALL ROAD	03-06-226-005			
	SHERRY DI	EVOGE				
PERMIT NUMBER S20224634	TYPE STATUS SIGN GRND ISSUED	EST COST ISSUED EXPIRE 0 05/14/25 11/10/		- 05/31/25 FEES 149.00	PERMITS YEAR EST VALUE 0	TO DATE FEES 149.00
DESC OF WORK:	SIGN GRND 1330ED	0 03/14/23 11/10/	23	149.00	U	149.00
	LUMINATED, DOUBLE S 3"W, 3.52 SQ FT. S	SIDED. NORTH SIGN #2 IGN #12				
GEN CONTRA CHICAGO PROPOWNER SHERRY	DEVOGE					
SIGN CHICAGO	SIGN GROUP					
APPLICATION TOTALS				149.00		149.00
66553	0 1900 SOUT SHERRY DI	TH RANDALL ROAD	03-06-226-005			
	SHEKKY DI	evoge				
	TVD= 0TATUS	EST COST TOSHED EVETE	PERMITS 05/01/25		PERMITS YEAR	
PERMIT NUMBER S20224613	TYPE STATUS SIGN GRND ISSUED	EST COST ISSUED EXPIRE 0 05/14/25 11/10/		FEES 156.00	EST VALUE 0	FEES 156.00
DESC OF WORK:	LUMINATED DOUBLE	SIDED. SOUTH SIGN #3				
MINISO, 10"H, 74"V PARTIES INVOLVED:	V, 5.12 SQ FT. SIGN	#10				
GEN CONTRA CHICAGO						
PROPOWNER SHERRY SIGN CHICAGO	) SIGN GROUP					
				156.00		156.00
APPLICATION TOTALS 66562	3.100 2286 COU	NTV LINE BOAD	19-32-351-021	156.00		156.00
00302		R SVGS BANK TR 11 5374	19-32-331-021			
			PERMITS 05/01/25	_ 05/31/25	DEBMITS VEAD	TO DATE
PERMIT NUMBER	TYPE STATUS	EST COST ISSUED EXPIRE		FEES	PERMITS YEAR EST VALUE	FEES
S20224788	SIGNNONILL ISSUED	3,100 05/27/25 08/25/	25 0	75.00	0	75.00
DESC OF WORK: SINGLE-FACE. NON 1	LLUMINATED WALL STO	GN. 2'8"X7', 18.62 SQ FT				
OVER THE ENTRANCE	SIGN-HYROX PERFORM					
PARTIES INVOLVED:	S SIGNS AND LIGHTING	MAINTENANCE				
	TR SVGS BANK TR 11					
SIGN EXPRESS	S SIGNS AND LIGHTING	G MAINTENANCE				



### **PERMITS ISSUED ANALYSIS**

APPLICATION TOTALS 75.00 75.00 MAY 2025

DEPARTMENT: COMMUNITY DEVELOPMEN

PROJECT : SIGN/ BANNER DETAIL

APPLICATION REF	EST COST	LOCATION OWNER	PARCEL CODE
66760	0	1491 MERCHANT DRIVE UNIT 6	19-32-352-006
		UNKNOWN	

						1/25 - 05/31/25	PERMITS Y	EAR TO DATE
PERMIT NUMBER	TYPE	STATUS	EST COST ISSUED	EXPIRES	EST VALUE	FEES	EST VALUE	FEES
S20224789	SIGNNONIL	_ ISSUED	0 05/28/2	5 08/26/25	0	75.00	0	75.00
DESC OF WORK:								
NON ILLUMINATE			WALL SIGN					
RELOCATE SIGN		CHANT DR						
PARTIES INVOLVED								
PROPOWNER UNKI	NOWN							
	IVE FAMILY CH							
TENANT ACT:	IVE FAMILY CH	IROPRACTIC						
						== 00		== 00
APPLICATION TOTALS					^	75.00	^	75.00
PROJECT TOTALS					0	7,346.00	0	7,346.00
DEPARTMENT TOTALS					8,101,921	1,102,230.34	8,101,921	1,102,230.34
					-, -,-	, , , , , , ,	-, -,-	, , , , , , ,
REPORT TOTALS					8,101,921	1,102,230.34	8,101,921	1,102,230.34
			PERMITS ISS	HED	383		383	
			PERMITS 133	UED	303		303	

<sup>\*\*</sup> END OF REPORT - Generated by Heena Lee \*\*



# VILLAGE OF ALGONQUIN BUILDING PERMIT ACTIVITY REPORT WITH CONTRACTORS

Report Period: 5/1/2025 - 5/31/2025

Application No: 55443	Project:	NEW DWELLING	(LEGACY)	Location:	2	LIAM	СТ
Permit: CERTIFICATE OF OCC	IFICATE OF OCCUPANCY RES Issue Date: 05/27/2025 Contractor: PULTE GROUP Phone No:					ne No:	
Permit: TEMP CERTIFICATE C	CCUPANCY	Issue Date:	05/29/2025	Contractor: PULTE GROUP		Pho	ne No:
Application No: 63035	Project:	NEW RESIDENTI	AL BUILDIN	NG Location:	123	ELLIS	RD
Permit: CERTIFICATE OF OCC	CUPANCY RES	S Issue Date:	05/01/2025	Contractor: LENNAR		Pho	ne No: 847-652-7233
Application No: 63100	Project:	REMODEL/ REPA	AIR COMME	RCIAL Location:	2216	S RANDALL	RD
Permit: CERTIFICATE OF OCC	CUPANCY RES	S Issue Date:	05/02/2025	Contractor: SIERRA CONTRACT	ING	Pho	ne No: 951-741-0819
Application No: 63202	Project:	NEW RESIDENTI	AL BUILDIN	NG Location:	132	ELLIS	RD
Permit: CERTIFICATE OF OCC	UPANCY RES	S Issue Date:	05/22/2025	Contractor: LENNAR		Pho	ne No: 847-652-7233
Application No: 64723	Project:	DRIVEWAY/ APP	ROACH	Location:	11	SHADE TREE	СТ
Permit: DRIVEWAY/ APPROAC	СН	Issue Date:	05/01/2025	Contractor: PENA GROUP INC		Pho	ne No: 630-229-6924
Application No: 64724	Project:	DRIVEWAY/ APP	ROACH	Location:	13	SHADE TREE	СТ
Permit: DRIVEWAY/ APPROAC	СН	Issue Date:	05/01/2025	Contractor: PENA GROUP INC		Pho	ne No: 630-229-6924
Application No: 64725	Project:	DRIVEWAY/ APP	ROACH	Location:	15	SHADE TREE	СТ
Permit: DRIVEWAY/ APPROAC	CH	Issue Date:	05/01/2025	Contractor: PENA GROUP INC		Pho	ne No: 630-229-6924
Application No: 64726	Project:	DRIVEWAY/ APP	ROACH	Location:	17	SHADE TREE	СТ
Permit: DRIVEWAY/ APPROAC	CH	Issue Date:	05/01/2025	Contractor: PENA GROUP INC		Pho	ne No: 630-229-6924
Application No: 64728	Project:	DRIVEWAY/ APP	ROACH	Location:	19	SHADE TREE	СТ

Report generated: 06/04/2025

Permit: DRIVEWAY/ APPROACH	<b>Issue Date:</b> 05/01/2025	Contractor: PENA GROUP INC		Phone	<b>No</b> : 630-229-6924
Application No: 64777 Project:	DRIVEWAY/ APPROACH	Location:	2312	SANDY CREEK	DR
Permit: DRIVEWAY/ APPROACH	<b>Issue Date</b> : 05/07/2025	Contractor: PENA GROUP INC		Phone	<b>No</b> : 630-229-6924
Application No: 64778 Project:	DRIVEWAY/ APPROACH	Location:	2314	SANDY CREEK	DR
Permit: DRIVEWAY/ APPROACH	<b>Issue Date</b> : 05/07/2025	Contractor: PENA GROUP INC		Phone	<b>No</b> : 630-229-6924
Application No: 64779 Project:	DRIVEWAY/ APPROACH	Location:	2316	SANDY CREEK	DR
Permit: DRIVEWAY/ APPROACH	<b>Issue Date</b> : 05/07/2025	Contractor: PENA GROUP INC		Phone	<b>No</b> : 630-229-6924
Application No: 64780 Project:	DRIVEWAY/ APPROACH	Location:	2322	SANDY CREEK	DR
Permit: DRIVEWAY/ APPROACH	<b>Issue Date:</b> 05/07/2025	Contractor: PENA GROUP INC		Phone	<b>No</b> : 630-229-6924
Application No: 64781 Project:	DRIVEWAY/ APPROACH	Location:	2311	SANDY CREEK	DR
Permit: DRIVEWAY/ APPROACH	<b>Issue Date</b> : 05/07/2025	Contractor: PENA GROUP INC		Phone	<b>No</b> : 630-229-6924
Application No: 64782 Project:	DRIVEWAY/ APPROACH	Location:	2320	SANDY CREEK	DR
Permit: DRIVEWAY/ APPROACH	<b>Issue Date</b> : 05/07/2025	Contractor: PENA GROUP INC		Phone	<b>No</b> : 630-229-6924
Application No: 64783 Project:	DRIVEWAY/ APPROACH	Location:	2315	SANDY CREEK	DR
Permit: DRIVEWAY/ APPROACH	<b>Issue Date</b> : 05/07/2025	Contractor: PENA GROUP INC		Phone	<b>No</b> : 630-229-6924
Application No: 65134 Project:	NEW RESIDENTIAL BUILDIN	NG Location:	2916	HARNISH	DR
Permit: TEMP CERTIFICATE OCCUPANCY	<b>Issue Date:</b> 05/01/2025	Contractor: D R HORTON INC		Phone	<b>No</b> : 847-362-9100
Application No: 65135 Project:	NEW RESIDENTIAL BUILDIN	NG Location:	2910	HARNISH	DR
Permit: TEMP CERTIFICATE OCCUPANCY	Issue Date: 05/01/2025	Contractor: D R HORTON INC		Phone	<b>No</b> : 847-362-9100
Application No: 65324 Project:	DECK	Location:	9	DIVISION	ST

2

Permit: DECK Issue Date: 05/09/2025 Contractor: JAMES DALY Phone No: 708-513-2606

**Application No: 65352 Project: NEW RESIDENTIAL BUILDING** Location: 357 **WEST POINT** CIR Permit: TEMP CERTIFICATE OCCUPANCY Issue Date: 05/08/2025 Contractor: DELTA CARPENTRY CONTRACTORS Phone No: 690-973-7655 **Application No: 65353** Project: NEW RESIDENTIAL BUILDING Location: 359 **WEST POINT** CIR Permit: TEMP CERTIFICATE OCCUPANCY Issue Date: 05/06/2025 Contractor: DELTA CARPENTRY CONTRACTORS Phone No: 690-973-7655 **Application No: 65355 Project: NEW RESIDENTIAL BUILDING** 361 **WEST POINT** CIR Location: Permit: TEMP CERTIFICATE OCCUPANCY Issue Date: 05/06/2025 Contractor: DELTA CARPENTRY CONTRACTORS Phone No: 690-973-7655 Application No: 65358 **Project: NEW RESIDENTIAL BUILDING** Location: 355 **WEST POINT** CIR Permit: TEMP CERTIFICATE OCCUPANCY Issue Date: 05/02/2025 Contractor: DELTA CARPENTRY CONTRACTORS Phone No: 690-973-7655 Application No: 65407 Project: NEW RESIDENTIAL BUILDING Location: 363 **WEST POINT** CIR Permit: TEMP CERTIFICATE OCCUPANCY Issue Date: 05/09/2025 Contractor: DELTA CARPENTRY CONTRACTORS Phone No: 690-973-7655 Permit: WATER METER Issue Date: 05/09/2025 Contractor: S3 PLUMBING AND MECHANICAL Phone No: 847-783-0088 Application No: 65409 **Project: NEW RESIDENTIAL BUILDING** Location: 365 **WEST POINT** CIR Permit: TEMP CERTIFICATE OCCUPANCY Issue Date: 05/09/2025 Contractor: DELTA CARPENTRY CONTRACTORS Phone No: 690-973-7655 Project: NEW RESIDENTIAL BUILDING **WEST POINT Application No: 65411** Location: 367 CIR Permit: TEMP CERTIFICATE OCCUPANCY Issue Date: 05/09/2025 Contractor: DELTA CARPENTRY CONTRACTORS Phone No: 690-973-7655 Permit: WATER METER Issue Date: 05/09/2025 Contractor: S3 PLUMBING AND MECHANICAL Phone No: 847-783-0088 Project: NEW RESIDENTIAL BUILDING **WEST POINT Application No: 65412** Location: 369 CIR Permit: TEMP CERTIFICATE OCCUPANCY Issue Date: 05/22/2025 Contractor: DELTA CARPENTRY CONTRACTORS Phone No: 690-973-7655 HARNISH Application No: 65467 Project: NEW RESIDENTIAL BUILDING Location: 2900 DR

Report generated: 06/04/2025

Permit: TEMP CERTIFICATE OCCUPANCY Issue Date: 05/01/2025 Contractor: D R HORTON INC Phone No: 847-362-9100 Project: NEW RESIDENTIAL BUILDING **Application No: 65534** Location: 371 **WEST POINT** CIR Phone No: 690-973-7655 Permit: TEMP CERTIFICATE OCCUPANCY Issue Date: 05/22/2025 Contractor: DELTA CARPENTRY CONTRACTORS **Application No: 65687** Project: NEW RESIDENTIAL BUILDING Location: 2740 HARNISH DR Permit: TEMP CERTIFICATE OCCUPANCY Issue Date: 05/20/2025 Contractor: DR HORTON INC Phone No: 847-362-9100 **Application No: 65693** Project: NEW RESIDENTIAL BUILDING Location: 4140 **WANDERLUST** DR Permit: WATER METER Issue Date: 05/02/2025 Contractor: HD PLUMBING AND HEATING INC Phone No: 224-535-8443 Permit: TEMP CERTIFICATE OCCUPANCY Issue Date: 05/06/2025 Contractor: ADVANTAGE CONTRACTOR SOLUTINS Phone No: 847-841-8905 **Application No: 65777 Project: FENCE** Location: 303 **WEST POINT** CIR Issue Date: 05/02/2025 Contractor: AMERICAS BACKYARD Phone No: 815-834-1200 Permit: FENCE Project: ROOF Location: 660 **CLAYMONT** CT Application No: 65794 Permit: SIDING Issue Date: 05/15/2025 Contractor: FIRST HOME IMPROVEMENT INC Phone No: 847-496-5530 Application No: 65840 Project: NEW RESIDENTIAL BUILDING Location: 4180 **WANDERLUST** DR Permit: WATER METER Issue Date: 05/29/2025 Contractor: HD PLUMBING AND HEATING INC Phone No: 224-535-8443 **Project: SIGN/ BANNER** 1958 S RANDALL RD **Application No: 65927** Location: Permit: SIGN ILLUMINATED Issue Date: 05/30/2025 Contractor: BRIGHT SIGNS AND AWNINGS Phone No: 630-629-7446 Application No: 65933 **Project: DOORS** Location: 3811 WINTERGREEN TER Issue Date: 05/12/2025 Contractor: HOME DEPOT USA Permit: DOOR Phone No: 847-658-2011 **Application No: 65940** Project: ADDITION/ BUILDOUT COMMERCIAL Location: S RANDALL RD 121

Issue Date: 05/02/2025 Contractor: PAP CONSTRUCTION CO.

Report generated: 06/04/2025

Permit: CERTIFICATE OF OCCUPANCY RES

Phone No:

Application No: 65948	Project: F	REMODEL/ REPA	AIR COMME	RCIAL	Location:	1806	S RANDA	LL	RD
Permit: CERTIFICATE OF OCC	UPANCY RES	Issue Date:	05/20/2025	Contractor: SHERRY	DEVOGE			Phone N	o: 714-245-7400
Application No: 65952	Project: S	SIGN/ BANNER			Location:	1900	S RANDA	LL	RD
Permit: SIGN GROUND OR FR	EESTANDING	Issue Date:	05/14/2025	Contractor: CHICAG	O SIGN GROUP			Phone N	o: 847-899-9021
Application No: 65962	Project: S	SIGN/ BANNER			Location:	1900	S RANDA	LL	RD
Permit: SIGN GROUND OR FR	EESTANDING	Issue Date:	05/14/2025	Contractor: CHICAG	O SIGN GROUP			Phone N	o: 847-899-9021
Application No: 65963	Project: S	SIGN/ BANNER			Location:	1900	S RANDA	LL	RD
Permit: SIGN GROUND OR FR	EESTANDING	Issue Date:	05/14/2025	Contractor: CHICAG	O SIGN GROUP			Phone N	o: 847-899-9021
Application No: 65964	Project: S	SIGN/ BANNER			Location:	1900	S RANDA	LL	RD
Permit: SIGN GROUND OR FR	EESTANDING	Issue Date:	05/14/2025	Contractor: CHICAG	O SIGN GROUP			Phone N	o: 847-899-9021
Application No: 65965	Project: S	SIGN/ BANNER			Location:	1900	S RANDA	LL	RD
Permit: SIGN GROUND OR FR	EESTANDING	Issue Date:	05/14/2025	Contractor: CHICAG	O SIGN GROUP			Phone N	o: 847-899-9021
Application No: 65966	Project: S	SIGN/ BANNER			Location:	1900	S RANDA	LL	RD
Permit: SIGN GROUND OR FR	EESTANDING	Issue Date:	05/14/2025	Contractor: CHICAG	O SIGN GROUP			Phone N	o: 847-899-9021
Application No: 65967	Project: S	SIGN/ BANNER			Location:	1900	S RANDA	LL	RD
Permit: SIGN GROUND OR FR	EESTANDING	Issue Date:	05/14/2025	Contractor: CHICAG	O SIGN GROUP			Phone N	o: 847-899-9021
Application No: 65968	Project: S	SIGN/ BANNER			Location:	1900	S RANDA	LL	RD
Permit: SIGN GROUND OR FR	EESTANDING	Issue Date:	05/14/2025	Contractor: CHICAG	O SIGN GROUP			Phone N	o: 847-899-9021
Application No: 65972	Project: S	SIGN/ BANNER			Location:	1900	S RANDA	LL	RD
Permit: SIGN GROUND OR FR	EESTANDING	Issue Date:	05/14/2025	Contractor: CHICAG	O SIGN GROUP			Phone N	o: 847-899-9021

Report generated: 06/04/2025

Application No: 65974	Project:	SIGN/ BANNER		Location:	1900	S RANDALL	RD
Permit: SIGN GROUND OR FR	REESTANDING	Issue Date:	05/14/2025	Contractor: CHICAGO SIGN GROUP		Phon	e No: 847-899-9021
Application No: 65975	Project:	SIGN/ BANNER		Location:	1900	S RANDALL	RD
Permit: SIGN GROUND OR FR	REESTANDING	Issue Date:	05/14/2025	Contractor: CHICAGO SIGN GROUP		Phon	e No: 847-899-9021
Application No: 65976	Project:	SIGN/ BANNER		Location:	1900	S RANDALL	RD
Permit: SIGN GROUND OR FR	REESTANDING	Issue Date:	05/14/2025	Contractor: CHICAGO SIGN GROUP		Phon	e No: 847-899-9021
Application No: 65977	Project:	SIGN/ BANNER		Location:	1900	S RANDALL	RD
Permit: SIGN GROUND OR FR	REESTANDING	Issue Date:	05/14/2025	Contractor: CHICAGO SIGN GROUP		Phon	e No: 847-899-9021
Application No: 65980	Project:	SIGN/ BANNER		Location:	1900	S RANDALL	RD
Permit: SIGN GROUND OR FR	REESTANDING	Issue Date:	05/14/2025	Contractor: CHICAGO SIGN GROUP		Phon	e No: 847-899-9021
Application No: 65981	Project:	SIGN/ BANNER		Location:	1900	S RANDALL	RD
Permit: SIGN GROUND OR FR	REESTANDING	Issue Date:	05/14/2025	Contractor: CHICAGO SIGN GROUP		Phon	e No: 847-899-9021
Application No: 65983	Project:	SIGN/ BANNER		Location:	1900	S RANDALL	RD
Permit: SIGN GROUND OR FR	REESTANDING	Issue Date:	05/14/2025	Contractor: CHICAGO SIGN GROUP		Phon	e No: 847-899-9021
Application No: 65984	Project:	SIGN/ BANNER		Location:	1900	S RANDALL	RD
Permit: SIGN GROUND OR FR	REESTANDING	Issue Date:	05/14/2025	Contractor: CHICAGO SIGN GROUP		Phon	e No: 847-899-9021
Application No: 65985	Project:	SIGN/ BANNER		Location:	1900	S RANDALL	RD
Permit: SIGN GROUND OR FR	REESTANDING	Issue Date:	05/14/2025	Contractor: CHICAGO SIGN GROUP		Phon	e No: 847-899-9021
Application No: 65986	Project:	SIGN/ BANNER		Location:	1900	S RANDALL	RD
Permit: SIGN GROUND OR FR	REESTANDING	Issue Date:	05/14/2025	Contractor: CHICAGO SIGN GROUP		Phon	e No: 847-899-9021

Report generated: 06/04/2025

Application No: 65987	Project:	SIGN/ BANNER		Location:	1900	S RANDALL	RD
Permit: SIGN GROUND OR FR	REESTANDING	Issue Date:	05/14/2025	Contractor: CHICAGO SIGN GROUP		Phon	e No: 847-899-9021
Application No: 65988	Project:	SIGN/ BANNER		Location:	1900	S RANDALL	RD
Permit: SIGN GROUND OR FR	REESTANDING	Issue Date:	05/14/2025	Contractor: CHICAGO SIGN GROUP		Phon	e No: 847-899-9021
Application No: 65989	Project:	SIGN/ BANNER		Location:	1900	S RANDALL	RD
Permit: SIGN GROUND OR FR	REESTANDING	Issue Date:	05/14/2025	Contractor: CHICAGO SIGN GROUP		Phon	e No: 847-899-9021
Application No: 65990	Project:	SIGN/ BANNER		Location:	1900	S RANDALL	RD
Permit: SIGN GROUND OR FR	REESTANDING	Issue Date:	05/14/2025	Contractor: CHICAGO SIGN GROUP		Phon	e No: 847-899-9021
Application No: 65992	Project:	SIGN/ BANNER		Location:	1900	S RANDALL	RD
Permit: SIGN GROUND OR FR	REESTANDING	Issue Date:	05/14/2025	Contractor: CHICAGO SIGN GROUP		Phon	e No: 847-899-9021
Application No: 65993	Project:	SIGN/ BANNER		Location:	1900	S RANDALL	RD
Permit: SIGN GROUND OR FR	REESTANDING	Issue Date:	05/14/2025	Contractor: CHICAGO SIGN GROUP		Phon	e No: 847-899-9021
Application No: 65994	Project:	SIGN/ BANNER		Location:	1900	S RANDALL	RD
Permit: SIGN GROUND OR FR	REESTANDING	Issue Date:	05/14/2025	Contractor: CHICAGO SIGN GROUP		Phon	e No: 847-899-9021
Application No: 65995	Project:	SIGN/ BANNER		Location:	1900	S RANDALL	RD
Permit: SIGN GROUND OR FR	REESTANDING	Issue Date:	05/14/2025	Contractor: CHICAGO SIGN GROUP		Phon	e No: 847-899-9021
Application No: 65997	Project:	SIGN/ BANNER		Location:	1900	S RANDALL	RD
Permit: SIGN GROUND OR FR	REESTANDING	Issue Date:	05/14/2025	Contractor: CHICAGO SIGN GROUP		Phon	e No: 847-899-9021
Application No: 65998	Project:	SIGN/ BANNER		Location:	1900	S RANDALL	RD
Permit: SIGN GROUND OR FR	REESTANDING	Issue Date:	05/14/2025	Contractor: CHICAGO SIGN GROUP		Phon	e No: 847-899-9021

Application No: 65999	Project:	SIGN/ BANNER		Location:	1900	S RANDALL	RD
Permit: SIGN GROUND OR FR	REESTANDING	Issue Date:	05/14/2025	Contractor: CHICAGO SIGN GROUP		Phon	e No: 847-899-9021
Application No: 66000	Project:	SIGN/ BANNER		Location:	1900	S RANDALL	RD
Permit: SIGN GROUND OR FR	REESTANDING	Issue Date:	05/14/2025	Contractor: CHICAGO SIGN GROUP		Phon	e No: 847-899-9021
Application No: 66001	Project:	SIGN/ BANNER		Location:	1900	S RANDALL	RD
Permit: SIGN GROUND OR FR	REESTANDING	Issue Date:	05/14/2025	Contractor: CHICAGO SIGN GROUP		Phon	e No: 847-899-9021
Application No: 66002	Project:	SIGN/ BANNER		Location:	1900	S RANDALL	RD
Permit: SIGN GROUND OR FR	REESTANDING	Issue Date:	05/14/2025	Contractor: CHICAGO SIGN GROUP		Phon	e No: 847-899-9021
Application No: 66003	Project:	SIGN/ BANNER		Location:	1900	S RANDALL	RD
Permit: SIGN GROUND OR FR	REESTANDING	Issue Date:	05/14/2025	Contractor: CHICAGO SIGN GROUP		Phon	e No: 847-899-9021
Application No: 66004	Project:	SIGN/ BANNER		Location:	1900	S RANDALL	RD
Permit: SIGN GROUND OR FR	REESTANDING	Issue Date:	05/14/2025	Contractor: CHICAGO SIGN GROUP		Phon	e No: 847-899-9021
Application No: 66005	Project:	SIGN/ BANNER		Location:	1900	S RANDALL	RD
Permit: SIGN GROUND OR FR	REESTANDING	Issue Date:	05/14/2025	Contractor: CHICAGO SIGN GROUP		Phon	e No: 847-899-9021
Application No: 66006	Project:	SIGN/ BANNER		Location:	1900	S RANDALL	RD
Permit: SIGN GROUND OR FR	REESTANDING	Issue Date:	05/14/2025	Contractor: CHICAGO SIGN GROUP		Phon	e No: 847-899-9021
Application No: 66007	Project:	SIGN/ BANNER		Location:	1900	S RANDALL	RD
Permit: SIGN GROUND OR FR	REESTANDING	Issue Date:	05/14/2025	Contractor: CHICAGO SIGN GROUP		Phon	e No: 847-899-9021
Application No: 66008	Project:	SIGN/ BANNER		Location:	1900	S RANDALL	RD
Permit: SIGN GROUND OR FR	REESTANDING	Issue Date:	05/14/2025	Contractor: CHICAGO SIGN GROUP		Phon	e No: 847-899-9021

Report generated: 06/04/2025

Application No: 66009 Pr	roject:	SIGN/ BANNER		Location:	1900	S RANDALL	RD
Permit: SIGN GROUND OR FREEST	TANDING	Issue Date:	05/14/2025	Contractor: CHICAGO SIGN GROU	JP	Phon	e No: 847-899-9021
Application No: 66092 P	roject:	POOL/ HOT TUB		Location:	1025	MEGHAN	AVE
Permit: GAS		Issue Date:	05/01/2025	Contractor: MICHAEL ALBERTI		Phon	e No: 847-770-2668
Application No: 66149 Pr	roject:	EVENT SPECIAL	/ PUBLIC	Location:	1501	E ALGONQUIN	RD
Permit: SPECIAL EVENT		Issue Date:	05/02/2025	Contractor: JEWEL C/O NEW ALB	ERTSONS INC	Phon	e No: 847-658-5635
Application No: 66170 Pr	roject:	PATIO		Location:	312	WEST POINT	CIR
Permit: ELECTRIC BASIC		Issue Date:	05/15/2025	Contractor: TRRS LLC		Phon	e No: 262-352-8906
Permit: GAS		Issue Date:	05/15/2025	Contractor: TRRS LLC		Phon	e No: 262-352-8906
Application No: 66181 P	roject:	BUSINESS REGI	STRATION	Location:	1740	TANGLEWOOD	DR DR
Permit: BUSINESS REGISTRATION		Issue Date:	05/09/2025	Contractor: TRACY PHILLIPS		Phon	e No: 630-915-3701
Application No: 66190 P	roject:	SIGN/ BANNER		Location:	1806	S RANDALL	RD
Permit: SIGN GROUND OR FREEST	TANDING	Issue Date:	05/22/2025	Contractor: OMEGA SIGN & LIGHT	TING INC	Phon	e No: 630-237-4397
Application No: 66192 P	roject:	SIGN/ BANNER		Location:	1806	S RANDALL	RD
Permit: SIGN GROUND OR FREEST	TANDING	Issue Date:	05/22/2025	Contractor: OMEGA SIGN & LIGHT	TING INC	Phon	e No: 630-237-4397
Application No: 66231 P	roject:	FIRE ALARM		Location:	175	S RANDALL	RD
Permit: FIRE ALARM		Issue Date:	05/13/2025	Contractor: FOX VALLEY FIRE & S	SAFETY	Phon	e No: 847-695-5990
Application No: 66256 Pr	roject:	WINDOWS		Location:	4	EDGEBROOK	СТ
Permit: WINDOWS		Issue Date:	05/02/2025	Contractor: WARMDREAMS HOME	E REMODELIN	NG Phon	e No: 312-414-9298
Application No: 66308 P	roject:	FENCE		Location:	2191	SCHMITT	CIR

Permit: FENCE Issue Date: 05/29/2025 Contractor: FENCE CONNECTION INC Phone No: 847-622-8860

Application No: 66333 Project: DECK Location: 1538 N HARRISON ST

Permit: DECK Issue Date: 05/08/2025 Contractor: CARDELLI, RUSSELL W/MARY E Phone No:

Application No: 66355 Project: WINDOWS Location: 1630 HIGHMEADOW LN

Project: POOL/ HOT TUB

**Application No: 66385** 

Permit: WINDOWS Issue Date: 05/09/2025 Contractor: LAKE COOK EXTERIORS Phone No: 847-991-9180

Permit: FENCE Issue Date: 05/09/2025 Contractor: SONCO POOLS AND SPAS Phone No: 815-654-7665 x106

Location:

1631

**KENSINGTON** 

DR

Permit: GAS Issue Date: 05/09/2025 Contractor: SONCO POOLS AND SPAS Phone No: 815-654-7665 x106

Permit: POOL/ HOT TUB Issue Date: 05/09/2025 Contractor: SONCO POOLS AND SPAS Phone No: 815-654-7665 x106

Application No: 66394 Project: WINDOWS Location: 3621 WINTERGREEN TER

Permit: WINDOWS Issue Date: 05/08/2025 Contractor: OLSON WINDOWS DOORS SIDING Phone No: 847-304-8713

Application No: 66407 Project: POOL/ HOT TUB Location: 1022 TWISTED OAK CT

Permit: POOL/ HOT TUB Issue Date: 05/06/2025 Contractor: MMS ELECTRIC Phone No: 847-807-3477

Application No: 66408 Project: NEW RESIDENTIAL BUILDING Location: 2611 HARNISH DR

Permit: NEW RESIDENTIAL BUILDING Issue Date: 05/27/2025 Contractor: ADVANTAGE CONTRACTOR SOLUTINS Phone No: 847-841-8905

Permit: WATER METER Issue Date: 05/27/2025 Contractor: HD PLUMBING AND HEATING INC Phone No: 224-535-8443

Application No: 66415 Project: NEW RESIDENTIAL BUILDING Location: 1269 GLENMONT ST

Permit: NEW RESIDENTIAL BUILDING Issue Date: 05/14/2025 Contractor: LENNAR Phone No: 847-652-7233

Permit: WATER METER Issue Date: 05/14/2025 Contractor: LENNAR Phone No: 847-652-7233

Application No: 66416 Project: NEW RESIDENTIAL BUILDING Location: 1267 GLENMONT ST

Permit: NEW RESIDENTIAL BUILDING Issue Date: 05/14/2025 Contractor: LENNAR Phone No: 847-652-7233

Permit: WATER METER Issue Date: 05/14/2025 Contractor: LENNAR Phone No: 847-652-7233

Application No: 66417 Project: NEW RESIDENTIAL BUILDING Location: 1265 GLENMONT ST

Permit: NEW RESIDENTIAL BUILDING Issue Date: 05/14/2025 Contractor: LENNAR Phone No: 847-652-7233

Permit: WATER METER Issue Date: 05/14/2025 Contractor: LENNAR Phone No: 847-652-7233

Application No: 66418 Project: NEW RESIDENTIAL BUILDING Location: 1263 GLENMONT ST

Permit: NEW RESIDENTIAL BUILDING Issue Date: 05/14/2025 Contractor: LENNAR Phone No: 847-652-7233

Permit: WATER METER Issue Date: 05/14/2025 Contractor: LENNAR Phone No: 847-652-7233

Application No: 66434 Project: DRIVEWAY/ APPROACH Location: 2010 CLEMATIS DR

Permit: DRIVEWAY/ APPROACH Issue Date: 05/27/2025 Contractor: DE LA ROSA PAVING & SEALCOATING Phone No: 630-855-5447

Application No: 66436 Project: PATIO Location: 1911 HIGHMEADOW LN

Permit: PATIO Issue Date: 05/08/2025 Contractor: SOTO CONCRETE INC Phone No: 224-806-6106

Application No: 66437 Project: NEW RESIDENTIAL BUILDING Location: 1261 GLENMONT ST

Permit: NEW RESIDENTIAL BUILDING Issue Date: 05/14/2025 Contractor: LENNAR Phone No: 847-652-7233

Permit: WATER METER Issue Date: 05/14/2025 Contractor: LENNAR Phone No: 847-652-7233

Application No: 66438 Project: NEW RESIDENTIAL BUILDING Location: 2262 STONEGATE RD

Permit: NEW RESIDENTIAL BUILDING Issue Date: 05/07/2025 Contractor: LENNAR Phone No: 847-652-7233

Permit: WATER METER Issue Date: 05/07/2025 Contractor: LENNAR Phone No: 847-652-7233

Application No: 66439 Project: NEW RESIDENTIAL BUILDING Location: 2260 STONEGATE RD

Permit: NEW RESIDENTIAL BUILDING Issue Date: 05/07/2025 Contractor: LENNAR Phone No: 847-652-7233

Permit: WATER METER Issue Date: 05/07/2025 Contractor: LENNAR Phone No: 847-652-7233

Application No: 66441 Project: NEW RESIDENTIAL BUILDING Location: 2258 STONEGATE RD

Permit: NEW RESIDENTIAL BUILDING Issue Date: 05/07/2025 Contractor: LENNAR Phone No: 847-652-7233

Permit: WATER METER Issue Date: 05/07/2025 Contractor: LENNAR Phone No: 847-652-7233

Application No: 66442 Project: NEW RESIDENTIAL BUILDING Location: 2256 STONEGATE RD

Permit: NEW RESIDENTIAL BUILDING Issue Date: 05/07/2025 Contractor: LENNAR Phone No: 847-652-7233

Permit: WATER METER Issue Date: 05/07/2025 Contractor: LENNAR Phone No: 847-652-7233

Application No: 66443 Project: NEW RESIDENTIAL BUILDING Location: 1071 WATERFORD ST

Permit: NEW RESIDENTIAL BUILDING Issue Date: 05/07/2025 Contractor: LENNAR Phone No: 847-652-7233

Permit: WATER METER Issue Date: 05/07/2025 Contractor: LENNAR Phone No: 847-652-7233

Application No: 66458 Project: PATIO Location: 1480 POWDER HORN DR

Permit: PATIO Issue Date: 05/05/2025 Contractor: ENRIQUEZ/SALGADO Phone No:

Application No: 66471 Project: PATIO Location: 1690 CREEKS CROSSINDR

Permit: WALKWAY Issue Date: 05/01/2025 Contractor: TIM BORTH DESIGNS Phone No: 847-347-3500

Application No: 66480 Project: DOORS Location: 3 BENTON CT

Permit: DOOR Issue Date: 05/05/2025 Contractor: RENEWAL BY ANDERSON Phone No: 847-486-4040

Application No: 66481 Project: WATER HEATER/ SOFTENER Location: 671 GOLDENROD DR

Permit: PLUMBING REPLACE Issue Date: 05/07/2025 Contractor: BLACK DIAMOND PLBG & MECH INC Phone No: 815-444-0979

Application No: 66499 Project: EVENT SPECIAL/ PUBLIC Location: 826 S RANDALL RD

Permit: SPECIAL EVENT Issue Date: 05/02/2025 Contractor: FLOOR AND DECOR Phone No:

Application No: 66501	Project:	NEW RESIDENT	IAL BUILDIN	NG	Location:	1120	WATERF	ORD	ST
Permit: NEW RESIDENTIAL BU	JILDING	Issue Date:	05/07/2025	Contractor: LENNAR				Phone N	lo: 847-652-7233
Permit: WATER METER		Issue Date:	05/07/2025	Contractor: LENNAR				Phone N	lo: 847-652-7233
Application No: 66504	Project:	SIGN/ BANNER			Location:	2288	COUNTY	LINE	RD
Permit: SIGN WALL/ PROJECT	ING	Issue Date:	05/27/2025	Contractor: EXPRES	S SIGNS AND L	IGHTING MAIN	TENANCE	Phone N	lo: 815-725-9080
Application No: 66510	Project:	FIRE ALARM			Location:	2288	COUNTY	LINE	RD
Permit: FIRE ALARM		Issue Date:	05/06/2025	Contractor: KAS ELE	CTRIC			Phone N	lo: 847-566-3332
Application No: 66511	Project:	WINDOWS			Location:	1190	STONEG	ATE	RD
Permit: WINDOWS		Issue Date:	05/27/2025	Contractor: JACOBS	1 CONSTRUCT	ION		Phone N	lo: 773-574-4262
Application No: 66512	Project:	PATIO			Location:	342	WEST PO	DINT	CIR
Permit: PATIO		Issue Date:	05/01/2025	Contractor: M1 CON	CRETE			Phone N	<b>lo</b> : 708-712-1194
Application No: 66513	Project:	SIDING			Location:	230	LAKE GII	LILAN	WAY
Permit: SIDING		Issue Date:	05/12/2025	Contractor: MONARO	CH MASONRY S	ERVICES LLC		Phone N	lo:
Application No: 66514	Project:	ROOF			Location:	225 S	RANDAL	L	RD
Permit: ROOF		Issue Date:	05/02/2025	Contractor: CROWTH	HER ROOFING	& SHEET META	L INC	Phone N	<b>lo</b> : 815-726-2400
Application No: 66519	Project:	NEW RESIDENT	IAL BUILDIN	NG	Location:	393	WEST PC	DINT	CIR
Permit: NEW RESIDENTIAL BU	JILDING	Issue Date:	05/07/2025	Contractor: LENNAR				Phone N	lo: 847-652-7233
Permit: WATER METER		Issue Date:	05/07/2025	Contractor: S3 PLUM	IBING AND MEC	CHANICAL		Phone N	lo: 847-783-0088
Application No: 66522	Project:	DRIVEWAY/ APF	PROACH		Location:	4651	WHITEHA	ALL	СТ
Permit: DRIVEWAY/ APPROAC	CH	Issue Date:	05/01/2025	Contractor: PARISI P	AVING & SEALI	NG		Phone N	lo: 847-382-1077

Application No: 66523	Project:	DECK		Location:	132	ELLIS	RD	
Permit: DECK		Issue Date: 05/01/2	025 <b>Contractor</b> : TO	OM SCHULTZ		Phone	<b>No</b> : 847-909-0037	
Application No: 66526	Project:	NEW RESIDENTIAL BU	ILDING	Location:	1041	WATERFORD	ST	
Permit: NEW RESIDENTIAL BUIL	DING	Issue Date: 05/07/2	025 <b>Contractor:</b> LE	ENNAR		Phone No: 847-652-7233		
Permit: WATER METER		Issue Date: 05/07/2	025 <b>Contractor</b> : LE	ENNAR		Phone	No: 847-652-7233	
Application No: 66528	Project:	NEW RESIDENTIAL BU	ILDING	Location:	1100	WATERFORD	ST	
Permit: NEW RESIDENTIAL BUIL	DING	<b>Issue Date:</b> 05/07/2	025 <b>Contractor:</b> LE	ENNAR		Phone	No: 847-652-7233	
Permit: WATER METER		Issue Date: 05/07/2	025 <b>Contractor:</b> LE	ENNAR		Phone	No: 847-652-7233	
Application No: 66532	Project:	NEW RESIDENTIAL BU	ILDING	Location:	1051	WATERFORD	ST	
Permit: NEW RESIDENTIAL BUIL	DING	<b>Issue Date:</b> 05/07/2	025 <b>Contractor:</b> LE	ENNAR		Phone	<b>No</b> : 847-652-7233	
Permit: WATER METER		Issue Date: 05/07/2	025 <b>Contractor:</b> LE	ENNAR		Phone	No: 847-652-7233	
Application No: 66534	Project:	SIGN/ BANNER		Location:	1700	S RANDALL	RD	
Permit: SIGN GROUND OR FREE	ESTANDING	S Issue Date: 05/07/2	025 <b>Contractor:</b> Yo	OUNGKEE LEE		Phone	<b>No</b> : 630-235-2779	
Application No: 66535	Project:	SIGN/ BANNER		Location:	1700	S RANDALL	RD	
Permit: SIGN GROUND OR FREE	ESTANDING	S Issue Date: 05/07/2	025 <b>Contractor</b> : Y	OUNGKEE LEE		Phone	<b>No</b> : 630-235-2779	
Application No: 66536	Project:	NEW RESIDENTIAL BU	ILDING	Location:	1061	WATERFORD	ST	
Permit: NEW RESIDENTIAL BUIL	DING	<b>Issue Date:</b> 05/14/2	025 <b>Contractor:</b> LE	ENNAR		Phone	<b>No</b> : 847-652-7233	
Permit: WATER METER		Issue Date: 05/14/2	025 <b>Contractor</b> : LE	ENNAR		Phone	<b>No</b> : 847-652-7233	
Application No: 66539	Project:	ADDITION/ BUILDOUT	COMMERCIAL	Location:	1716	S RANDALL	RD	

Issue Date: 05/20/2025 Contractor: COLLIN CONSTRUCTION SERVICES

Phone No: 847-462-2180

Permit: ADDITION/ BUILDOUT COMMERCIAL

Application No: 66540	Project:	WATER HEATER	R/ SOFTENE	R Location	on: 2	GILLINGHAM	СТ
Permit: PLUMBING REPLACE		Issue Date:	05/07/2025	Contractor: BLACK DIAMON	D PLBG & MECH IN	NC Phone	e <b>No</b> : 815-444-0979
Application No: 66542	Project:	POOL/ HOT TUE	3	Location	on: 411	OLD OAK	CIR
Permit: POOL/ HOT TUB		Issue Date:	05/20/2025	Contractor: WILLIAM BRINK	MAN	Phone	e <b>No</b> : 815-529-1169
Application No: 66548	Project:	ELECTRIC GEN	ERATOR	Location	on: 2621	LENORE	LN
Permit: GENERATOR		Issue Date:	05/02/2025	Contractor: JRC GENERATO	PRS	Phone	e <b>No</b> : 847-951-3675
Application No: 66550	Project:	REMODEL/ REP	AIR RESIDE	NTIAL Location	on: 1021	GRAYHAWK	DR
Permit: REMODEL/ REPAIR RES	SIDENTIAL	Issue Date:	05/15/2025	Contractor: TAURUS CONST	TRUCTION INC	Phone	e No: 847-462-1533
Application No: 66551	Project:	FENCE		Location	on: 128	ELLIS	RD
Permit: FENCE		Issue Date:	05/02/2025	Contractor: AMERICAS BAC	KYARD	Phone	e <b>No</b> : 815-834-1200
Application No: 66552	Project:	SIGN/ BANNER		Location	on: 1900	S RANDALL	RD
Permit: SIGN GROUND OR FRE	ESTANDING	Issue Date:	05/14/2025	Contractor: CHICAGO SIGN	GROUP	Phone	e <b>No</b> : 847-899-9021
Application No: 66553	Project:	SIGN/ BANNER		Location	on: 1900	S RANDALL	RD
Permit: SIGN GROUND OR FRE	ESTANDING	Issue Date:	05/14/2025	Contractor: CHICAGO SIGN	GROUP	Phone	e No: 847-899-9021
Application No: 66556	Project:	FENCE		Location	on: 1209	N HARRISON	ST
Permit: FENCE		Issue Date:	05/02/2025	Contractor: MAYRA URBIETA	Α	Phone	e No: 847-305-9017
Application No: 66558	Project:	SOLAR PANEL		Location	on: 255	FARMHILL	DR
Permit: SOLAR PANEL		Issue Date:	05/06/2025	Contractor: ALL ABOUT ELE	CTRIC	Phone	e No: 815-557-0792
Application No: 66559	Project:	ROOF		Location	on: 1911	RIDGEFIELD	AVE
Permit: ROOF		Issue Date:	05/02/2025	Contractor: AC HOME CONS	STRUCTION INC	Phone	e No:

Application No: 66561	Project:	FENCE			Location:	900	SUSAN		СТ
Permit: FENCE		Issue Date:	05/22/2025	Contractor: FENCE	E CONNECTION IN	NC		Phone N	<b>lo</b> : 847-622-8860
Application No: 66562	Project:	SIGN/ BANNER			Location:	2286	COUNTY	LINE	RD
Permit: SIGN NON-ILLUMINATED	)	Issue Date:	05/27/2025	Contractor: EXPRE	ESS SIGNS AND L	IGHTING MA	INTENANCE	Phone N	lo: 815-725-9080
Application No: 66564	Project:	ROOF			Location:	710	ASH		ST
Permit: ROOF		Issue Date:	05/01/2025	Contractor: PINK F	ROOFING			Phone N	lo: 815-900-2315
Application No: 66565	Project:	REMODEL/ REP	AIR RESIDE	NTIAL	Location:	1960	WHITE O	AK	DR
Permit: REMODEL/ REPAIR RES	IDENTIAL	Issue Date:	05/02/2025	Contractor: DASC	ANIO CUSTOM IN	С		Phone N	lo:
Application No: 66568	Project:	FIREPIT/ FIREPI	LACE		Location:	1600	TANGLE	WOOD	DR
Permit: FIREPLACE		Issue Date:	05/15/2025	Contractor: KINGD	OM LANDSCAPE	INC		Phone N	lo:
Application No: 66569	Project:	PATIO			Location:	326	WEST PC	DINT	CIR
Permit: PATIO		Issue Date:	05/05/2025	Contractor: PRAIR	IE CONCRETE AN	ID EXCAVATI	NG INC	Phone N	lo: 847-669-1453
Application No: 66571	Project:	FENCE			Location:	326	WEST PC	DINT	CIR
Permit: FENCE		Issue Date:	05/13/2025	Contractor: GOLD	EN FENCE			Phone N	lo: 847-740-9744
Application No: 66572	Project:	DRIVEWAY/ APF	PROACH		Location:	471	DIAMONI	DBACK	WAY
Permit: DRIVEWAY/ APPROACH		Issue Date:	05/02/2025	Contractor: KAPLA	N PAVING, LLC			Phone N	lo: 847-996-3693
Application No: 66575	Project:	WINDOWS			Location:	700	WEBSTE	R	ST
Permit: WINDOWS		Issue Date:	05/01/2025	Contractor: WINDO	OW NATION			Phone N	lo: 860-578-2271 (Worl
Application No: 66576	Project:	FENCE			Location:	1210	LEXINGT	ON	DR
Permit: FENCE		Issue Date:	05/07/2025	Contractor: RAPTO	OR FENCE INC			Phone N	lo: 224-377-6295

Application No: 66577	Project:	PATIO			Location:	318	WEST POIN	IT CIR
Permit: PATIO		Issue Date:	05/06/2025	Contractor:	SEASONAL LANDSCAPE	SOLUTION	IS P	hone No: 847-652-8458
Application No: 66578	Project:	FENCE			Location:	332	WEST POIN	IT CIR
Permit: FENCE		Issue Date:	05/02/2025	Contractor:	AMERICAS BACKYARD		Р	hone No: 815-834-1200
Application No: 66579	Project:	PATIO			Location:	1830	HAVERFOR	D DR
Permit: PATIO		Issue Date:	05/02/2025	Contractor:	EIZA'S CORPORATION		Р	hone No: 224-497-4536
Application No: 66580	Project:	WINDOWS			Location:	2493	STONEGAT	E RD
Permit: WINDOWS		Issue Date:	05/01/2025	Contractor:	INSTALL PARTNERS LLC		Р	hone No: 817-933-4766
Application No: 66581	Project:	FENCE			Location:	1201	LEXINGTO	N DR
Permit: FENCE		Issue Date:	05/05/2025	Contractor:	STANISLAW KOMPERDA		Р	hone No: 708-743-8345
Application No: 66582	Project:	DRIVEWAY/ APF	PROACH		Location:	1326	N HARRISON	ST
Permit: DRIVEWAY/ APPROACH		Issue Date:	05/15/2025	Contractor:	SANDMANS PAVING AND	SEALCOA	TING P	hone No: 847-836-6071
Application No: 66583	Project:	DRIVEWAY/ APF	PROACH		Location:	1265	OLD MILL	LN
Permit: WALKWAY		Issue Date:	05/01/2025	Contractor:	RICHARD WEST RIVER C	ONCRETE	Р	hone No:
Application No: 66584	Project:	DRIVEWAY/ APF	PROACH		Location:	1251	YOSEMITE	PKWY
Permit: DRIVEWAY/ APPROACH		Issue Date:	05/05/2025	Contractor:	SANDMANS PAVING AND	SEALCOA	TING P	hone No: 847-836-6071
Application No: 66585	Project:	ADDITION/ BUIL	DOUT RESI	IDENTIAL	Location:	1001	N RIVER	RD
Permit: ADDITION/ BUILDOUT R	ESIDENTIA	L Issue Date:	05/30/2025	Contractor:	RICKY CONSTRUCTION		Р	hone No: 847-299-2221
Application No: 66587	Project:	PATIO			Location:	370	MAHOGAN	Y DR
Permit: PATIO		Issue Date:	05/05/2025	Contractor:	SEASONAL LANDSCAPE	SOLUTION	IS P	hone No: 847-652-8458

Application No: 66588	Project:	DECK			Location:	1570	WESTBOURNE	PKWY
Permit: DECK		Issue Date:	05/06/2025	Contractor:	GRECO REMODELING S	SERVICES INC	Phon	e No: 847-891-4366
Application No: 66589	Project:	WINDOWS			Location:	2	WILLOUGHBY	СТ
Permit: WINDOWS		Issue Date:	05/12/2025	Contractor:	CLIMATE GUARD		Phon	e No: 773-278-3600
Application No: 66590	Project:	WATER HEATER	R/ SOFTENE	R	Location:	1214	RIVERWOOD	DR
Permit: PLUMBING REPLACE		Issue Date:	05/05/2025	Contractor:	ORF TRUSTED PROPER	TY SOLUTION	NS Phon	e No: 630-615-4580
Application No: 66592	Project:	ROOF			Location:	1220	WHITE CHAPE	L LN
Permit: ROOF		Issue Date:	05/05/2025	Contractor:	RABY ROOFING INC		Phon	e No: 847-428-4820
Application No: 66593	Project:	DECK			Location:	2100	CUMBERLAND	PKWY
Permit: DECK		Issue Date:	05/06/2025	Contractor:	CDC HOME IMPROVEME	ENT	Phon	e No: 847-417-9672
Application No: 66595	Project:	PATIO			Location:	332	WEST POINT	CIR
Permit: PATIO		Issue Date:	05/02/2025	Contractor:	ROCK SPRING LANDSC	APE	Phon	e No: 847-942-9879
Application No: 66596	Project:	PARKING LOT	OMMERCIA	\L	Location:	2284	COUNTY LINE	RD
Permit: PARKING LOT COMMER	RCIAL	Issue Date:	05/08/2025	Contractor:	SAFEGUARD SEALCOAT	ΓING	Phon	e No: 630-345-0044
Application No: 66597	Project:	DOORS			Location:	920	SUSAN	СТ
Permit: DOOR		Issue Date:	05/09/2025	Contractor:	RF INSTALLATIONS LLC		Phon	e No: 312-859-3881
Application No: 66598	Project:	PATIO			Location:	1455	CHARLES	AVE
Permit: PATIO		Issue Date:	05/02/2025	Contractor:	CORRAL CONSTRUCTIO	ON AND REMC	DELING Phon	e No: 630-400-5853
Application No: 66599	Project:	PATIO			Location:	1710	FERNWOOD	LN
Permit: PATIO		Issue Date:	05/05/2025	Contractor:	EUROQUAL GROUP CO		Phon	e No: 708-476-2006

Application No: 66600	Project:	FIREPIT/ FIREPL	ACE		Location:	391	WHITEHA	<b>LL</b>	LN
Permit: FIREPLACE		Issue Date:	05/07/2025	Contractor:	GARRARD, MICHAEL JUI	.IE		Phone N	<b>lo</b> : 847-239-3801
Application No: 66601	Project:	COMMUNICATIO	N ANTENN	A	Location:	1401	MERCHA	NT	DR
Permit: COMMUNICATION ANT	ENNA(S)	Issue Date:	05/07/2025	Contractor:	CEA POWER LLC			Phone N	<b>lo</b> : 984-459-7175
Application No: 66602	Project:	WINDOWS			Location:	681	WOODS	CREEK	LN
Permit: WINDOWS		Issue Date:	05/14/2025	Contractor:	CORRINE GERSTMAYR			Phone N	<b>lo</b> : 847-650-8428
Application No: 66603	Project:	FENCE			Location:	311	GREENS	VIEW	DR
Permit: FENCE		Issue Date:	05/09/2025	Contractor:	PANORAMA FENCE & LA	NDSCAPINO	3 INC	Phone N	<b>lo</b> : 224-575-6438
Application No: 66604	Project:	WALKWAY			Location:	650	CLOVER		DR
Permit: WALKWAY		Issue Date:	05/16/2025	Contractor:	ESPINOZA TWIN BROTH	ERS INC		Phone N	<b>lo</b> : 224-410-8820
Application No: 66605	Project:	NEW RESIDENT	IAL BUILDIN	NG	Location:	3650	WINTERC	REEN	TER
Permit: NEW RESIDENTIAL BU	IILDING	Issue Date:	05/14/2025	Contractor:	H R BRALEY			Phone N	<b>lo</b> : 847-658-8608
Application No: 66606	Project:	FENCE			Location:	2317	POETS		LN
Permit: FENCE		Issue Date:	05/21/2025	Contractor:	FENCE CONNECTION IN	С		Phone N	<b>lo</b> : 847-622-8860
Application No: 66608	Project:	DRIVEWAY/ APP	ROACH		Location:	1500	SEMINOL	.E	RD
Permit: DRIVEWAY/ APPROAC	Н	Issue Date:	05/05/2025	Contractor:	PARISI PAVING & SEALIN	IG		Phone N	<b>lo</b> : 847-382-1077
Application No: 66609	Project:	NEW RESIDENT	IAL BUILDIN	NG	Location:	2631	HARNISH		DR
Permit: NEW RESIDENTIAL BU	IILDING	Issue Date:	05/27/2025	Contractor:	ADVANTAGE CONTRACT	OR SOLUTI	NS	Phone N	<b>lo</b> : 847-841-8905
Permit: WATER METER		Issue Date:	05/27/2025	Contractor:	HD PLUMBING AND HEA	TING INC		Phone N	<b>lo</b> : 224-535-8443
Application No: 66610	Proiect:	POOL/ HOT TUB	3		Location:	1230	TUNBRID	GE	TRL

Permit: GAS Issue Date: 05/09/2025 Contractor: DYNASTY POOLS Phone No: 331-442-2617

Permit: POOL/ HOT TUB Issue Date: 05/09/2025 Contractor: DYNASTY POOLS Phone No: 331-442-2617

**Application No: 66614 Project: NEW RESIDENTIAL BUILDING** Location: 406 **WEST POINT** CIR Permit: NEW RESIDENTIAL BUILDING Issue Date: 05/14/2025 Contractor: LENNAR Phone No: 847-652-7233 **Application No: 66616** Project: ROOF Location: 1010 EINEKE **BLVD** Permit: ROOF Issue Date: 05/16/2025 Contractor: CHARLES COPLEY ROOFING INC **Phone No:** 815-459-5493 **Application No: 66617 Project: SIDING** Location: 1940 **CLOVERDALE** LN Permit: SIDING Issue Date: 05/06/2025 Contractor: STRAFFORD CONSTRUCTION Phone No: 630-855-9297 **Application No: 66619 Project: DECK** Location: 281 **ALPINE** DR Permit: DECK Issue Date: 05/09/2025 Contractor: PAVLO FEDAK Phone No: 860-877-1665 **Application No: 66620 Project: ROOF** Location: 1012 EINEKE BLVD Permit: ROOF Issue Date: 05/16/2025 Contractor: CHARLES COPLEY ROOFING INC Phone No: 815-459-5493 **Application No: 66621** Project: FENCE Location: 1102 SAWMILL LN Permit: FENCE Issue Date: 05/05/2025 Contractor: DIRECT FENCE INC Phone No: 847-636-3494 **Project: ROOF** EINEKE BLVD **Application No: 66622** Location: 1014 Permit: ROOF Issue Date: 05/16/2025 Contractor: CHARLES COPLEY ROOFING INC Phone No: 815-459-5493 Project: ROOF Application No: 66623 Location: 1016 EINEKE **BLVD** Issue Date: 05/16/2025 Contractor: CHARLES COPLEY ROOFING INC Permit: ROOF Phone No: 815-459-5493 **Application No: 66624** DRIVEWAY/ APPROACH Location: 2324 **SANDY CREEK** DR Project:

Issue Date: 05/07/2025 Contractor: PENA GROUP INC

Report generated: 06/04/2025

Permit: DRIVEWAY/ APPROACH

Phone No: 630-229-6924

Application No: 66625	Project:	DRIVEWAY/ APPROACH	Location:	2328	SANDY CREEK	DR
Permit: DRIVEWAY/ APPROACH		<b>Issue Date:</b> 05/07/2025	Contractor: PENA GROUP INC		Phone N	<b>lo</b> : 630-229-6924
Application No: 66626	Project:	DRIVEWAY/ APPROACH	Location:	2330	SANDY CREEK	DR
Permit: DRIVEWAY/ APPROACH		<b>Issue Date:</b> 05/07/2025	Contractor: PENA GROUP INC		Phone N	<b>lo</b> : 630-229-6924
Application No: 66627	Project:	DRIVEWAY/ APPROACH	Location:	2332	SANDY CREEK	DR
Permit: DRIVEWAY/ APPROACH		<b>Issue Date:</b> 05/07/2025	Contractor: PENA GROUP INC		Phone N	<b>lo</b> : 630-229-6924
Application No: 66628	Project:	DRIVEWAY/ APPROACH	Location:	2334	SANDY CREEK	DR
Permit: DRIVEWAY/ APPROACH		Issue Date: 05/07/2025	Contractor: PENA GROUP INC		Phone N	lo: 630-229-6924
Application No: 66629	Project:	BUSINESS REGISTRATION	Location:	121	S RANDALL	RD
Permit: BUSINESS REGISTRATION	ON	<b>Issue Date:</b> 05/02/2025	Contractor: DL ZIMCO INC DBA FLE	EET FEET	Phone N	<b>lo</b> : 312-296-9069
Application No: 66630	Project:	PATIO	Location:	651	BROOKSIDE	AVE
Permit: PATIO		<b>Issue Date:</b> 05/12/2025	Contractor: M LOPEZ CONCRETE I	INC	Phone N	lo: 847-363-2763
Permit: WALKWAY		<b>Issue Date:</b> 05/12/2025	Contractor: M LOPEZ CONCRETE I	INC	Phone N	lo: 847-363-2763
Application No: 66631	Project:	DRIVEWAY/ APPROACH	Location:	2333	SANDY CREEK	DR
Permit: DRIVEWAY/ APPROACH		Issue Date: 05/07/2025	Contractor: PENA GROUP INC		Phone N	lo: 630-229-6924
Application No: 66632	Project:	DRIVEWAY/ APPROACH	Location:	2308	SANDY CREEK	DR
Permit: DRIVEWAY/ APPROACH		Issue Date: 05/07/2025	Contractor: PENA GROUP INC		Phone N	lo: 630-229-6924
Application No: 66633	Project:	DRIVEWAY/ APPROACH	Location:	2310	SANDY CREEK	DR
Borneite DRIVEWAY/ ARRESACI		Issue Date: 05/07/2025	Contractor: PENA GROUP INC		Phone N	lo: 630-229-6924
Permit: DRIVEWAY/ APPROACH						

Permit: PATIO Issue Date: 05/09/2025 Contractor: BMS GROUP Phone No: 847-381-2050

Permit: WALKWAY Issue Date: 05/09/2025 Contractor: BMS GROUP Phone No: 847-381-2050

Application No: 66636 Project: NEW RESIDENTIAL BUILDING Location: 1111 WATERFORD ST

Permit: NEW RESIDENTIAL BUILDING Issue Date: 05/14/2025 Contractor: LENNAR Phone No: 847-652-7233

Permit: WATER METER Issue Date: 05/14/2025 Contractor: LENNAR Phone No: 847-652-7233

Application No: 66639 Project: NEW RESIDENTIAL BUILDING Location: 395 WEST POINT CIR

Permit: NEW RESIDENTIAL BUILDING Issue Date: 05/14/2025 Contractor: LENNAR Phone No: 847-652-7233

Permit: WATER METER Issue Date: 05/14/2025 Contractor: S3 PLUMBING AND MECHANICAL Phone No: 847-783-0088

Application No: 66640 Project: NEW RESIDENTIAL BUILDING Location: 404 WEST POINT CIR

Permit: NEW RESIDENTIAL BUILDING Issue Date: 05/14/2025 Contractor: LENNAR Phone No: 847-652-7233

Permit: WATER METER Issue Date: 05/14/2025 Contractor: S3 PLUMBING AND MECHANICAL Phone No: 847-783-0088

Application No: 66641 Project: FENCE Location: 675 CONCORD CT

Permit: FENCE Issue Date: 05/19/2025 Contractor: R FENCE Phone No: 224-733-4552

Application No: 66642 Project: ROOF Location: 791 FOXGLOVE DR

Permit: ROOF Issue Date: 05/07/2025 Contractor: NEW AMERICAN HOME IMPROVEMENT Phone No: 224-788-9984

Application No: 66643 Project: DRIVEWAY/ APPROACH Location: 9 SHADE TREE CT

Permit: DRIVEWAY/ APPROACH Issue Date: 05/01/2025 Contractor: PENA GROUP INC Phone No: 630-229-6924

Application No: 66644 Project: FENCE Location: 117 ELLIS RD

Permit: FENCE Issue Date: 05/20/2025 Contractor: DIAMOND FENCE CORP Phone No: 847-730-7889

Application No: 66645 Project: PATIO Location: 22 TWICKENHAM CT

Permit: PATIO Issue Date: 05/08/2025 Contractor: CARDENAS CONCRETE AND BRICKWORK Phone No: 847-491-1612

Application No: 66647 Project: NEW RESIDENTIAL BUILDING Location: 110 NEWBURGH LN

Permit: NEW RESIDENTIAL BUILDING Issue Date: 05/21/2025 Contractor: LENNAR Phone No: 847-652-7233

Permit: WATER METER Issue Date: 05/21/2025 Contractor: LENNAR Phone No: 847-652-7233

Application No: 66648 Project: NEW RESIDENTIAL BUILDING Location: 1131 WATERFORD ST

Permit: NEW RESIDENTIAL BUILDING Issue Date: 05/14/2025 Contractor: LENNAR Phone No: 847-652-7233

Permit: WATER METER Issue Date: 05/14/2025 Contractor: LENNAR Phone No: 847-652-7233

Application No: 66649 Project: REMODEL/ REPAIR RESIDENTIAL Location: 1631 CREEKS CROSSINDR

Permit: REMODEL/ REPAIR RESIDENTIAL Issue Date: 05/09/2025 Contractor: GRECO REMODELING SERVICES INC Phone No: 847-891-4366

Application No: 66650 Project: DRIVEWAY/ APPROACH Location: 10 SHADE TREE CT

Permit: DRIVEWAY/ APPROACH Issue Date: 05/01/2025 Contractor: PENA GROUP INC Phone No: 630-229-6924

Application No: 66651 Project: ADDITION/ BUILDOUT COMMERCIAL Location: 2286 COUNTY LINE RD

Permit: ADDITION/ BUILDOUT COMMERCIAL Issue Date: 05/20/2025 Contractor: EXTREME REMODELING Phone No: 847-877-4096

Application No: 66652 Project: SIDING Location: 2660 HARNISH DR

Permit: SIDING Issue Date: 05/07/2025 Contractor: ANDREW BAUER Phone No: 224-522-5602

Application No: 66654 Project: DRIVEWAY/ APPROACH Location: 12 SHADE TREE CT

Permit: DRIVEWAY/ APPROACH Issue Date: 05/01/2025 Contractor: PENA GROUP INC Phone No: 630-229-6924

Application No: 66657 Project: NEW RESIDENTIAL BUILDING Location: 1259 GLENMONT ST

Permit: NEW RESIDENTIAL BUILDING Issue Date: 05/21/2025 Contractor: LENNAR Phone No: 847-652-7233

Permit: WATER METER | Issue Date: 05/21/2025 | Contractor: LENNAR | Phone No: 847-652-7233

Application No: 66658	Project:	DOORS			Location:	300	STONEY E	ROOK CT
Permit: DOOR		Issue Date:	05/07/2025	Contractor: WARMD	REAMS HOME	REMODELING		Phone No: 312-414-9298
Application No: 66659	Project:	NEW RESIDENT	IAL BUILDIN	NG	Location:	1257	GLENMON	т ѕт
Permit: NEW RESIDENTIAL BU	ILDING	Issue Date:	05/21/2025	Contractor: LENNAR	1			Phone No: 847-652-7233
Permit: WATER METER		Issue Date:	05/21/2025	Contractor: LENNAR				Phone No: 847-652-7233
Application No: 66660	Project:	NEW RESIDENT	IAL BUILDIN	NG	Location:	1255	GLENMON	IT ST
Permit: NEW RESIDENTIAL BU	ILDING	Issue Date:	05/21/2025	Contractor: LENNAR	1			Phone No: 847-652-7233
Permit: WATER METER		Issue Date:	05/21/2025	Contractor: LENNAR	t			Phone No: 847-652-7233
Application No: 66661	Project:	NEW RESIDENT	TAL BUILDIN	NG	Location:	1253	GLENMON	IT ST
Permit: NEW RESIDENTIAL BU	ILDING	Issue Date:	05/21/2025	Contractor: LENNAR				Phone No: 847-652-7233
Permit: WATER METER		Issue Date:	05/21/2025	Contractor: LENNAR	1			Phone No: 847-652-7233
Application No: 66662	Project:	NEW RESIDENT	TAL BUILDIN	NG	Location:	1251	GLENMON	IT ST
Permit: NEW RESIDENTIAL BU	ILDING	Issue Date:	05/21/2025	Contractor: LENNAR				Phone No: 847-652-7233
Permit: WATER METER		Issue Date:	05/21/2025	Contractor: LENNAR				Phone No: 847-652-7233
Application No: 66663	Project:	ELECTRIC			Location:	116	ELLIS	RD
Permit: ELECTRIC BASIC		Issue Date:	05/13/2025	Contractor: SIRANT	ELECTRIC			Phone No: 847-650-4910
Application No: 66664	Project:	PATIO			Location:	102	ELLIS	RD
Permit: PATIO		Issue Date:	05/07/2025	Contractor: WHITE L	INE PAVING			Phone No: 224-508-7640
Application No: 66665	Project:	NEW RESIDENT	IAL BUILDIN	NG	Location:	1260	GLENMON	IT ST
Permit: NEW RESIDENTIAL BU	ILDING	Issue Date:	05/21/2025	Contractor: LENNAR	1			Phone No: 847-652-7233

Permit: WATER METER Issue Date: 05/21/2025 Contractor: LENNAR Phone No: 847-652-7233

Application No: 66666 Project: NEW RESIDENTIAL BUILDING Location: 1262 GLENMONT ST

Permit: NEW RESIDENTIAL BUILDING Issue Date: 05/21/2025 Contractor: LENNAR Phone No: 847-652-7233

Permit: WATER METER Issue Date: 05/21/2025 Contractor: LENNAR Phone No: 847-652-7233

Application No: 66667 Project: NEW RESIDENTIAL BUILDING Location: <u>1264 GLENMONT ST</u>

Permit: NEW RESIDENTIAL BUILDING Issue Date: 05/21/2025 Contractor: LENNAR Phone No: 847-652-7233

Permit: WATER METER Issue Date: 05/21/2025 Contractor: LENNAR Phone No: 847-652-7233

Application No: 66668 Project: NEW RESIDENTIAL BUILDING Location: 1266 GLENMONT ST

Permit: NEW RESIDENTIAL BUILDING Issue Date: 05/21/2025 Contractor: LENNAR Phone No: 847-652-7233

Permit: WATER METER Issue Date: 05/21/2025 Contractor: LENNAR Phone No: 847-652-7233

Application No: 66669 Project: PERGOLA/ ARBOR/ GAZEBO Location: 1300 RIVERWOOD DR

Permit: AWNING/ CANOPY Issue Date: 05/13/2025 Contractor: KAMIL PRYSZCZ Phone No: 630-744-9665

Application No: 66670 Project: HVAC Location: 820 HARPER DR

Permit: HVAC (AC+FURNACE) REPLACE RES Issue Date: 05/08/2025 Contractor: ARS OF ILLINOIS Phone No: 630-438-6945

Application No: 66671 Project: DRIVEWAY/ APPROACH Location: 621 SARATOGA CIR

Permit: DRIVEWAY/ APPROACH Issue Date: 05/08/2025 Contractor: DE LA ROSA PAVING & SEALCOATING Phone No: 630-855-5447

Application No: 66672 Project: POOL/ HOT TUB Location: 1540 SOUTHRIDGE TRL

Permit: POOL/ HOT TUB Issue Date: 05/22/2025 Contractor: EWELINA BUCZAKOWSKI Phone No: 708-704-8510

Application No: 66675 Project: DRIVEWAY/ APPROACH Location: 1921 CLOVERDALE LN

Permit: DRIVEWAY/ APPROACH Issue Date: 05/16/2025 Contractor: SANTORE CONSTRUCTION Phone No: 815-546-7580

Application No: 66676	Project:	ROOF	Location:	227	LA FOX RIVER	DR
Permit: ROOF		<b>Issue Date:</b> 05/07/2025	Contractor: BUD IHRKE CO		Phone	<b>No</b> : 847-658-7833
Application No: 66677	Project:	DRIVEWAY/ APPROACH	Location:	7	SHEFFIELD	СТ
Permit: DRIVEWAY/ APPROACH	Н	<b>Issue Date:</b> 05/08/2025	Contractor: PARISI PAVING & SEAL	ING	Phone	<b>No</b> : 847-382-1077
Application No: 66680	Project:	DOORS	Location:	3	COVINGTON	СТ
Permit: DOOR		<b>Issue Date</b> : 05/12/2025	Contractor: DOORS 4 YOU		Phone	<b>No</b> : 708-301-3667
Application No: 66682	Project:	WINDOWS	Location:	1621	YOSEMITE	PKWY
Permit: WINDOWS		<b>Issue Date</b> : 05/09/2025	Contractor: PATRYCJA ZAKRZEWS	KI	Phone	<b>No</b> : 773-679-0687
Application No: 66683	Project:	SHED	Location:	1685	CEDARWOOD	LN
Permit: FENCE		<b>Issue Date</b> : 05/15/2025	Contractor: ROYAL FENCE INC		Phone	<b>No</b> : 847-531-5635
Permit: SHED PIERS		<b>Issue Date:</b> 05/15/2025	Contractor: SHED CRAFTERS		Phone	No:
Application No: 66684	Project:	DECK	Location:	1350	TIMBERLAND	DR
Permit: DECK		<b>Issue Date:</b> 05/15/2025	Contractor: RUSH HOME IMPROVE	MENT	Phone	<b>No</b> : 815-403-7036
Application No: 66685	Project:	DOORS	Location:	201	CLAY	ST
Permit: DOOR		<b>Issue Date</b> : 05/14/2025	Contractor: HOME DEPOT USA		Phone	<b>No</b> : 847-658-2011
Application No: 66686	Project:	IRRIGATION SYSTEM	Location:	2940	HARNISH	DR
Permit: IRRIGATION PERMIT		Issue Date: 05/09/2025	Contractor: ENGLAND PLUMBING I	NC	Phone	<b>No</b> : 847-532-3776
Application No: 66688	Project:	RETAINING WALL	Location:	618	GASLIGHT	DR
Permit: RETAINING WALL		<b>Issue Date</b> : 05/21/2025	Contractor: DAYBREAKER LAWN C	ARE	Phone	<b>No</b> : 815-596-0070
Application No: 66689	Project:	SIDING	Location:	1861	COOPER	LN

Permit: SIDING Issue Date: 05/12/2025 Contractor: FIJI CONSTRUCTION INC Phone No: 847-462-0990

Application No: 66690 Project: FENCE Location: 1640 CUMBERLAND PKWY

Permit: FENCE Issue Date: 05/09/2025 Contractor: PARAMOUNT FENCE Phone No: 847-628-5502

Application No: 66691 Project: FENCE Location: 401 WEBSTER ST

Permit: FENCE Issue Date: 05/13/2025 Contractor: ATHERTON, J JAY/AMY E Phone No: 224-944-7739

Application No: 66692 Project: SHED Location: 1020 PAR DR

Permit: SHED SLAB Issue Date: 05/13/2025 Contractor: JOHN MASSONG Phone No: 847-806-6330

Application No: 66696 Project: DRIVEWAY/ APPROACH Location: 4191 BUNKER HILL DR

Permit: DRIVEWAY/ APPROACH Issue Date: 05/16/2025 Contractor: PARISI PAVING & SEALING Phone No: 847-382-1077

Location:

Contractor: ELEVATION POOL & HARDSCAPES LLC

Contractor: ELEVATION POOL & HARDSCAPES LLC

300

**SUMMERDALE** 

LN

Phone No:

Phone No:

Permit: FENCE Issue Date: 05/19/2025 Contractor: ELEVATION POOL & HARDSCAPES LLC Phone No:

Project: POOL/ HOT TUB

**Application No: 66699** 

Permit: GAS

Permit: PATIO

**Issue Date:** 05/19/2025

**Issue Date:** 05/19/2025

Permit: POOL/ HOT TUB Issue Date: 05/19/2025 Contractor: ELEVATION POOL & HARDSCAPES LLC Phone No:

Application No: 66700 Project: DECK Location: 1900 RIDGEFIELD AVE

Permit: DECK Issue Date: 05/09/2025 Contractor: JASON SCHNUPP Phone No: 779-770-7802

Application No: 66701 Project: BLDG REROOF COM Location: 646 S MAIN ST

Permit: REROOF COM Issue Date: 05/20/2025 Contractor: SINGLES ROOFING AND CONSTRUCTION COMPAIPhone No: 847-695-0250

Application No: 66702 Project: WINDOWS Location: 610 CONCORD CT

Permit: WINDOWS Issue Date: 05/15/2025 Contractor: OLSON WINDOWS DOORS SIDING Phone No: 847-304-8713

Application No: 66705	Project:	DOORS		Location:	1321	SURREY	СТ
Permit: DOOR		Issue Date:	05/22/2025	Contractor: INSTALL PARTNERS L	LC	Phone	<b>No</b> : 817-933-4766
Application No: 66706	Project:	WATER HEATER	/ SOFTENE	R Location:	1010	APPLEWOOD	LN
Permit: PLUMBING REPLACE		Issue Date:	05/09/2025	Contractor: DRF TRUSTED PROP	ERTY SOLUTIO	NS Phone	<b>No</b> : 630-615-4580
Application No: 66707	Project:	DOORS		Location:	1831	WHITE OAK	DR
Permit: DOOR		Issue Date:	05/12/2025	Contractor: RF INSTALLATIONS L	LC	Phone	<b>No</b> : 312-859-3881
Application No: 66708	Project:	FENCE		Location:	511	TUSCANY	DR
Permit: FENCE		Issue Date:	05/12/2025	Contractor: ARTEAGA FENCE		Phone	<b>No</b> : 847-493-9602
Application No: 66709	Project:	ROOF		Location:	930	REDWOOD	DR
Permit: ROOF		Issue Date:	05/13/2025	Contractor: RZG ROOFING SIDING	G GUTTERS INC	C Phone	No:
Application No: 66710	Project:	PATIO		Location:	671	BROOKSIDE	AVE
Permit: PATIO		Issue Date:	05/27/2025	Contractor: A PLUS BRICKPAVER	S LLC	Phone	<b>No</b> : 224-698-0227
Application No: 66711	Project:	WINDOWS		Location:	9	LACROSSE	СТ
Permit: WINDOWS		Issue Date:	05/27/2025	Contractor: RENEWAL BY ANDER	SON	Phone	<b>No</b> : 847-486-4040
Application No: 66712	Project:	HOME OCCUPA	ΓΙΟΝ	Location:	2220	CUMBERLAND	PKWY
Permit: HOME OCCUPATION RE	EGISTRATIO	N Issue Date:	05/14/2025	Contractor: BRIGHT PLAY TURF		Phone	<b>No:</b> 224-535-0828
Application No: 66713	Project:	PATIO		Location:	1830	WAVERLY	LN
Permit: PATIO		Issue Date:	05/14/2025	Contractor: MEDINA, JAVIER & CA	ARMEN	Phone	No:
Application No: 66714	Project:	DRIVEWAY/ APP	ROACH	Location:	3002	WOODS CREEK	LN
Permit: DRIVEWAY/ APPROACH	1	Issue Date:	05/12/2025	Contractor: WOODSTOCK PAVING	G SERVICE	Phone	<b>No</b> : 815-337-7279

Application No: 66715	Project:	WINDOWS			Location:	665	OAKVIEW	V DR	
Permit: WINDOWS		Issue Date:	05/15/2025	Contractor: PHOENIX	CONCRETE S	SAWING INC		Phone No: 708-965-	2551
Application No: 66716	Project:	FENCE			Location:	655	BRAEWO	OD DR	
Permit: FENCE		Issue Date:	05/13/2025	Contractor: REID, MI	CHAEL S			Phone No: 224-277-	1366
Application No: 66717	Project:	DRIVEWAY/ APP	PROACH		Location:	731	TERRACE	E DR	
Permit: DRIVEWAY/ APPROACH	1	Issue Date:	05/12/2025	Contractor: PREMIER	R PAVING OF N	ORTHERN ILL	INOIS INC	Phone No: 847-542-	0055
Application No: 66718	Project:	DECK			Location:	1621 N	RIVER	RD	
Permit: DECK		Issue Date:	05/29/2025	Contractor: CHRISTO	)PHER A DUCZ	AK		Phone No:	
Application No: 66720	Project:	HVAC			Location:	13	CLARA	СТ	
Permit: HVAC (AC+FURNACE) F	REPLACE RE	ES <b>Issue Date</b> :	05/12/2025	Contractor: BRAVO H	IEATING AND A	AIR CONDITION	NING	Phone No: 847-217-	3410
Application No: 66721	Project:	NEW RESIDENT	IAL BUILDI	NG I	Location:	1101	WATERFO	ORD ST	
Permit: NEW RESIDENTIAL BUI	ILDING	Issue Date:	05/21/2025	Contractor: LENNAR				Phone No: 847-652-	7233
Permit: WATER METER		Issue Date:	05/21/2025	Contractor: LENNAR				Phone No: 847-652-	7233
Application No: 66722	Project:	NEW RESIDENT	IAL BUILDI	NG I	Location:	1121	WATERFO	ORD ST	
Permit: NEW RESIDENTIAL BUI	ILDING	Issue Date:	05/21/2025	Contractor: LENNAR				Phone No: 847-652-	7233
Permit: WATER METER		Issue Date:	05/21/2025	Contractor: LENNAR				Phone No: 847-652-	7233
Application No: 66723	Project:	NEW RESIDENT	IAL BUILDI	NG	Location:	120	NEWBUR	GH LN	
Permit: NEW RESIDENTIAL BUI	ILDING	Issue Date:	05/21/2025	Contractor: LENNAR				Phone No: 847-652-	7233
		Janua Data	05/21/2025	Contractor: LENNAR				Phone No: 847-652-	7233
Permit: WATER METER		issue Date:	03/21/2023	Contractor. ELIVIVAIN				1 110116 110: 047-052-	

Permit: REMODEL/ REPAIR RESIDENT	TAL Issu	e Date:	05/15/2025	Contractor: KAEPPL	INGER CONSTRU	JCTION LLC		Phone No: 847-343-8151
Application No: 66726 Proje	ect: DRIVEW	AY/ APPF	ROACH		Location:	370	COUNTRY	LN
Permit: DRIVEWAY/ APPROACH	Issu	e Date:	05/13/2025	Contractor: PARISI F	PAVING & SEALIN	G		Phone No: 847-382-1077
Application No: 66727 Proje	ect: FENCE				Location:	365	CRESTWO	OOD CT
Permit: FENCE	Issu	e Date:	05/20/2025	Contractor: PEERLE	SS FENCE			Phone No: 630-584-7710
Application No: 66728 Proje	ect: WINDOW	/S			Location:	481	CLOVER	DR
Permit: WINDOWS	Issu	e Date:	05/13/2025	Contractor: PELLA V	VINDOWS DOORS	S		Phone No: 779-238-0806
Application No: 66729 Proje	ect: FENCE				Location:	801	TREELINE	DR
Permit: FENCE	Issu	e Date:	05/16/2025	Contractor: PEERLE	SS FENCE			Phone No: 630-584-7710
Application No: 66730 Proje	ect: POOL/ H	OT TUB			Location:	440	SHAGBAR	к ст
Permit: POOL/ HOT TUB	Issu	e Date:	05/30/2025	Contractor: KENNET	H PRIGGE			Phone No: 630-730-2754
Application No: 66732 Proj	ect: HVAC				Location:	1580	HAVERFO	RD DR
Permit: HVAC (AC+FURNACE) REPLAC	CE RES Issu	e Date:	05/09/2025	Contractor: LEGACY	HOME SERVICE	S LLC		Phone No: 818-272-8810
Application No: 66733 Proj	ect: DRIVEW	AY/ APPF	ROACH		Location:	301	CIRCLE	DR
Permit: DRIVEWAY/ APPROACH	Issu	e Date:	05/14/2025	Contractor: VANESS	SA GOMEZ			Phone No: 312-684-7010
Application No: 66735 Proj	ect: WATER I	HEATER/	SOFTENER	₹	Location:	2627	CHRISTIE	DR
Permit: PLUMBING REPLACE	Issu	e Date:	05/21/2025	Contractor: DRF TR	USTED PROPERT	TY SOLUTION	S	Phone No: 630-615-4580
Application No: 66739 Proj	ect: DECK				Location:	4	LIAM	СТ
Permit: DECK	Issu	e Date:	05/16/2025	Contractor: PLATINU	JM DECKING			Phone No: 847-344-6664
Application No: 66740 Proj	ect: DOORS				Location:	345	KIRKLANI	D DR

Permit: DOOR Issue Date: 05/14/2025 Contractor: HOME DEPOT USA Phone No: 847-658-2011

**Project: WINDOWS** Application No: 66743 Location: 1830 LAWNDALE DR Permit: WINDOWS Issue Date: 05/16/2025 Contractor: EWELINA KUBKOWSKI Phone No: 708-567-5365 **Application No: 66744 Project: FIRE SPRINKLER** Location: 2286 **COUNTY LINE** RD Permit: FIRE SPRINKLER Issue Date: 05/15/2025 Contractor: SHAMROCK FIRE PROTECTION LLC **Phone No:** 815-601-1309 **Application No: 66745** Project: POOL/ HOT TUB Location: 2020 **CLOVERDALE** LN Permit: GAS Issue Date: 05/15/2025 Contractor: WOODSTOCK HEATING & COOLING Phone No: 815-338-0282 Permit: POOL/ HOT TUB Issue Date: 05/15/2025 Contractor: WOODSTOCK HEATING & COOLING Phone No: 815-338-0282 **Application No: 66747 Project: FENCE** Location: 1305 SURREY LN Permit: FENCE Issue Date: 05/21/2025 Contractor: NORTHWEST FENCE Phone No: 815-836-8731 **Application No: 66749 Project: FENCE** Location: 1840 **FERNWOOD** LN Permit: FENCE Issue Date: 05/23/2025 Contractor: AZTEC FENCE COMPANY Phone No: 847-740-4655

Application No: 66750 Project: HVAC

Location: 1671 HARTLEY DR

Permit: HVAC (AC+FURNACE) REPLACE RES Issue Date: 05/20/2025 Contractor: GSHA SERVICES

Permit: HVAC (AC+FURNACE) REPLACE RES Issue Date: 05/20/2025 Contractor: GSHA SERVICES

Phone No:

 Application No: 66751
 Project:
 DOORS
 Location:
 812
 OCEOLA
 DR

 Permit: DOOR
 Issue Date:
 05/20/2025
 Contractor:
 GREAT DAY IMPROVEMENTS DBA UNIVERSAL WINPhone No: 440-786-1400

Permit: SIDING Issue Date: 05/20/2025 Contractor: GREAT DAY IMPROVEMENTS DBA UNIVERSAL WIPhone No: 440-786-1400

**Application No: 66753** 

**Project: WINDOWS** 

Permit: WINDOWS Issue Date: 05/21/2025 Contractor: WINDOWS & EXTERIORS BY OLSON INC Phone No: 847-304-8713

Location:

3560

**BUNKER HILL** 

DR

Application No: 66754	Project:	ROOF			Location:	1491	FOSTER	CIR
Permit: ROOF		Issue Date:	05/20/2025	Contractor:	A&D HOME IMPROVEME	ENT		Phone No: 847-264-8210
Permit: WINDOWS		Issue Date:	05/20/2025	Contractor:	A&D HOME IMPROVEME	ENT		Phone No: 847-264-8210
Application No: 66756	Project:	WATER HEATER	/ SOFTENE	R	Location:	3	MADISON	ı ST
Permit: PLUMBING REPLACE		Issue Date:	05/20/2025	Contractor:	BLACK DIAMOND PLBG	& MECH IN	С	Phone No: 815-444-0979
Application No: 66757	Project:	WATER HEATER	/ SOFTENE	R	Location:	211	RIDGE	ST
Permit: PLUMBING REPLACE		Issue Date:	05/20/2025	Contractor:	BLACK DIAMOND PLBG	& MECH IN	С	Phone No: 815-444-0979
Application No: 66759	Project:	ROOF			Location:	715	N HARRISO	N ST
Permit: ROOF		Issue Date:	05/20/2025	Contractor:	SUNRISE EXTERIOR			Phone No: 630-808-1762
Permit: SIDING		Issue Date:	05/20/2025	Contractor:	SUNRISE EXTERIOR			Phone No: 630-808-1762
Application No: 66760	Project:	SIGN/ BANNER			Location:	1491	MERCHA	NT DR
Permit: SIGN NON-ILLUMINATE	D	Issue Date:	05/28/2025	Contractor:	ACTIVE FAMILY CHIROP	RACTIC		Phone No: 847-854-4545
Application No: 66761	Project:	FENCE			Location:	520	JAMES	СТ
Permit: FENCE		Issue Date:	05/20/2025	Contractor:	PARAMOUNT FENCE			Phone No: 847-628-5502
Application No: 66763	Project:	ROOF			Location:	1311	IVY	LN
Permit: ROOF		Issue Date:	05/21/2025	Contractor:	JERRY NEWMAN ROOFI	NG REMOD	DELING INC	Phone No: 815-568-9671
Application No: 66765	Project:	FENCE			Location:	4	QUEENSI	BURY CT
Permit: FENCE		Issue Date:	05/21/2025	Contractor:	CHARLES A HERMAN			Phone No: 312-998-8244
Application No: 66766	Project:	PATIO			Location:	4150	WANDER	LUST DR
Permit: PATIO		Issue Date:	05/29/2025	Contractor:	GREEN FOREST LANSC	APING		Phone No: 815-388-5528

Application No: 66767	Project:	HVAC			Location:	2201	CUMBERLA	AND PKWY
Permit: HVAC (AC+FURNACE) R	REPLACE RE	S Issue Date:	05/23/2025	Contractor:	ARS OF ILLINOIS		F	Phone No: 630-438-6945
Application No: 66769	Project:	WATER HEATER	R/ SOFTENE	R	Location:	1405	BRANDYW	INE CIR
Permit: PLUMBING REPLACE		Issue Date:	05/21/2025	Contractor:	BLACK DIAMOND PLUMB	BING & MEC	CHANICAL INC F	Phone No: 815-444-0979
Application No: 66770	Project:	WATER HEATER	R/ SOFTENE	R	Location:	800	OLD OAK	CIR
Permit: PLUMBING REPLACE		Issue Date:	05/21/2025	Contractor:	BLACK DIAMOND PLBG 8	& MECH INC	С .	Phone No: 815-444-0979
Application No: 66771	Project:	WINDOWS			Location:	301	CIRCLE	DR
Permit: WINDOWS		Issue Date:	05/30/2025	Contractor:	FELDCO FACTORY DIREC	CT LLC	F	Phone No: 708-437-4100
Application No: 66772	Project:	DOORS			Location:	170	ABERDEEN	N DR
Permit: DOOR		Issue Date:	05/22/2025	Contractor:	RF INSTALLATION LLC		F	Phone No: 708-301-3667
Application No: 66773	Project:	DECK			Location:	650	ALPINE	DR
Permit: DECK		Issue Date:	05/30/2025	Contractor:	WOLF SPIRIT LLC		F	Phone No:
Application No: 66774	Project:	ROOF			Location:	1150	GREENRID	GE AVE
Permit: ROOF		Issue Date:	05/21/2025	Contractor:	AMB ROOFING AND SHE	ETMETAL S	SERVICES F	Phone No: 815-385-2621
Application No: 66776	Project:	DRIVEWAY/ APP	PROACH		Location:	615	RED COAC	H LN
Permit: DRIVEWAY/ APPROACH		Issue Date:	05/23/2025	Contractor:	CAVAZOS SEALCOATING		F	Phone No: 847-276-7992
Application No: 66778	Project:	FENCE			Location:	626	CHATHAM	CIR
Permit: FENCE		Issue Date:	05/22/2025	Contractor:	PARAMOUNT FENCE		F	Phone No: 847-628-5502
Application No: 66779	Project:	WINDOWS			Location:	211	PRESTWIC	KE BLVD
Permit: WINDOWS		Issue Date:	05/23/2025	Contractor:	HOME DEPOT USA		F	Phone No: 860-952-4112

Application No: 66784	Project:	DOORS			Location:	10	DORCHE	STER	СТ
Permit: DOOR		Issue Date:	05/27/2025	Contractor:	HOME DEPOT USA			Phone	<b>No</b> : 860-952-4112
Application No: 66785	Project:	EVENT SPECIA	L/ PUBLIC		Location:	2451	S RANDAL	L	RD
Permit: PUBLIC EVENT		Issue Date:	05/27/2025	Contractor:	JULIE COPPEDGE			Phone	<b>No</b> : 224-367-6069
Application No: 66786	Project:	SOLAR PANEL			Location:	445	SOMERS	ET	СТ
Permit: SOLAR PANEL		Issue Date:	05/27/2025	Contractor:	RIGHT PATH SOLAR SO	LUTIONS LL	.C	Phone	<b>No</b> : 708-204-2169
Application No: 66787	Project:	DRIVEWAY/ API	PROACH		Location:	721	ROARING	G BROC	K LN
Permit: DRIVEWAY/ APPROACH	Н	Issue Date:	05/30/2025	Contractor:	PARISI PAVING & SEALII	NG		Phone	<b>No</b> : 847-382-1077
Application No: 66789	Project:	PATIO			Location:	1015	DR. JOH	N BURK	EIDR
Permit: PATIO		Issue Date:	05/27/2025	Contractor:	VIDAL SNOW SYSTEM C	ORP		Phone	No:
Application No: 66791	Project:	WATER HEATER	R/ SOFTENE	R	Location:	1810	RIVERW	OOD	DR
Permit: PLUMBING REPLACE		Issue Date:	05/27/2025	Contractor:	BLACK DIAMOND PLBG	& MECH INC	С	Phone	<b>No</b> : 815-444-0979
Application No: 66794	Project:	PARKING LOT	COMMERCIA	.L	Location:	734	S RANDAL	L	RD
Permit: PARKING LOT COMME	RCIAL	Issue Date:	05/27/2025	Contractor:	PROFESSIONAL PAVING	& CONCRE	TE CO INC	Phone	<b>No</b> : 630-469-8055
Application No: 66797	Project:	WINDOWS			Location:	457	RIDGE		ST
Permit: WINDOWS		Issue Date:	05/27/2025	Contractor:	AMIR AHMED			Phone	<b>No</b> : 630-776-7549
Application No: 66798	Project:	FIRE ALARM			Location:	910	W ALGONO	UIN	RD
Permit: FIRE ALARM		Issue Date:	05/27/2025	Contractor:	FIRST DETECTION SYS	TEMS INC		Phone	<b>No</b> : 847-741-0017
Application No: 66799	Project:	ROOF			Location:	850	PROVIDE	NCE	DR
Permit: ROOF		Issue Date:	05/27/2025	Contractor:	TOTAL MIDWEST CONS	TRUCTION I	NC	Phone	No:

Application No: 66800	Project:	DOORS			Location:	340	GLENWOOD	СТ
Permit: DOOR		Issue Date:	05/29/2025	Contractor: SM	MART FULL		Phone	<b>≥ No</b> : 331-588-5545
Application No: 66801	Project:	HVAC			Location:	11	EDGEBROOK	СТ
Permit: HVAC (AC+FURNACE) i	REPLACE RE	S Issue Date:	05/27/2025	Contractor: AB	C PLUMBING HEATIN	IG COOLING	G ELECTRIC IN(Phone	e No: 847-562-5578
Application No: 66802	Project:	FENCE			Location:	1401	LANCASTER	LN
Permit: FENCE		Issue Date:	05/27/2025	Contractor: FE	LIPE AT HOME READ	Y SERVICE	S <b>Phone</b>	e <b>No</b> : 224-381-0829
Application No: 66803	Project:	PARKING LOT	OMMERCIA	AL .	Location:	2375	S RANDALL	RD
Permit: PARKING LOT COMMER	Issue Date:	05/27/2025	Contractor: MI	DWEST SEALCOAT, I	NC	Phone	e No: 630-406-0667	
Application No: 66808	Project:	SIDING			Location:	1444	SEMINOLE	RD
Permit: SIDING		Issue Date:	05/30/2025	Contractor: ME	EGA PROS		Phone	<b>≥ No</b> : 847-658-8989
Application No: 66809	Project:	DRIVEWAY/ APF	PROACH		Location:	1005	HELEN	DR
Permit: DRIVEWAY/ APPROACH		Issue Date:	05/29/2025	Contractor: BL	ACKSTONE ASPHALT	PAVING	Phone	• <b>No</b> : 224-595-3987
Application No: 66810	Project:	PATIO			Location:	1430	CARLISLE	ST
Permit: PATIO		Issue Date:	05/29/2025	Contractor: ME	EGA PROS		Phone	<b>No</b> : 847-658-8989
Application No: 66812	Project:	FENCE			Location:	1860	CROFTON	DR
Permit: FENCE		Issue Date:	05/30/2025	Contractor: GC	DLDEN FENCE		Phone	<b>≥ No</b> : 847-740-9744
Application No: 66813	Project:	PATIO			Location:	350	WHITEHALL	LN
Permit: PATIO		Issue Date:	05/30/2025	Contractor: BR	RANDON PUMP		Phone	e No: 847-532-3319
Application No: 66815	Project:	REPLACE WATE	ER METER C	DNLY	Location:	910	W ALGONQUIN	RD
Permit: WATER METER		Issue Date:	05/28/2025	Contractor: DA	RREN KOPETSKY		Phone	e <b>No</b> : 847-344-8849

Application No: 66819	Project:	ROOF		Location:	585	TANGLEWOOD	СТ	
Permit: ROOF		Issue Date:	05/30/2025	Contractor: W BROTHERS ROOFING	G INC	Phone No: 847-991-1902		
Application No: 66820	Project:	PATIO		Location:	514	SUMMIT	ST	
Permit: PATIO		Issue Date:	05/29/2025	Contractor: B KEARNS CONCRETE	E INC Phone No:			
Application No: 66821	Project:	SIDING		Location:	611	KIRKLAND	DR	
Permit: SIDING		Issue Date:	05/29/2025	Contractor: JESSICA ARANDA		Phone No: 630-699-2088		
Permit: WINDOWS		Issue Date:	05/29/2025	Contractor: JESSICA ARANDA		Phone No: 630-699-2088		
Application No: 66824	Project:	SEWER SERVICE	REPAIR	Location:	990	PAR	DR	
Permit: SEWER SERVICE REPAIR		Issue Date:	05/30/2025	Contractor: LUDWIG FAMILY PLUMBING		<b>Phone No</b> : 630-486-6879		
Application No: 66827	Project:	WALKWAY		Location:	1181	STONEGATE	RD	
Permit: WALKWAY		Issue Date:	05/30/2025	Contractor: CESAR MAYA		<b>Phone No:</b> 847-489-1529		

**End of Report** 

Report generated: 06/04/2025