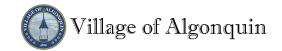


PERMITS ISSUED ANALYSIS

JANUARY 2025

DEPARTMENT: COMMUNITY DEVELOPMEN

PROJECT TYPE		MITS FROM OIDED	01/01/25 TO 02 EST VALUE	1/31/25 FEES	ISSUED	PERMIT VOIDED	S YEAR TO DATE - EST VALUE	FEES
SHED SHED PIERS	1	0	8,000	45.00	1	0	8,000	45.00
PROJECT TOTALS	1	0	8,000	45.00	1	0	8,000	45.00
NEW RESIDENTIAL BUILDING NEW RESIDENTIAL BUILDING WATER METER TEMP CERTIFICATE OCCUPANCY CERTIFICATE OF OCCUPANCY RES	3 14 12 4	0 0 0 0	609,686 0 0 0	42,491.25 8,176.00 1,075.00 250.00	3 14 12 4	0 0 0 0	609,686 0 0 0	42,491.25 8,176.00 1,075.00 250.00
PROJECT TOTALS	33	0	609,686	51,992.25	33	0	609,686	51,992.25
ADDITION/ BUILDOUT COMMERCIAL ADDITION/ BUILDOUT COMMERCIAL CERTIFICATE OF OCCUPANCY RES	1 2	0 0	210,000 0	2,506.00 320.00	1 2	0 0	210,000 0	2,506.00 320.00
PROJECT TOTALS	3	0	210,000	2,826.00	3	0	210,000	2,826.00
DEMOLITION DEMOLITION	1	0	0	85.00	1	0	0	85.00
PROJECT TOTALS	1	0	0	85.00	1	0	0	85.00
DRIVEWAY/ APPROACH DRIVEWAY/ APPROACH	1	0	0	45.00	1	0	0	45.00
PROJECT TOTALS	1	0	0	45.00	1	0	0	45.00
FENCE FENCE	3	0	0	135.00	3	0	0	135.00
PROJECT TOTALS	3	0	0	135.00	3	0	0	135.00
DECK DECK	1	0	0	45.00	1	0	0	45.00
PROJECT TOTALS	1	0	0	45.00	1	0	0	45.00
STORAGE CONTAINER TEMPORARY STRUCTURE	1	0	0	75.00	1	0	0	75.00
PROJECT TOTALS	1	0	0	75.00	1	0	0	75.00
ROOF ROOF	2	0	0	90.00	2	0	0	90.00
PROJECT TOTALS	2	0	0	90.00	2	0	0	90.00
SIDING SIDING	1	0	0	45.00	1	0	0	45.00
PROJECT TOTALS	1	0	0	45.00	1	0	0	45.00

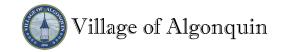


PERMITS ISSUED ANALYSIS

DEPARTMENT: COMMUNITY DEVELOPMEN

JANUARY 2025

PROJECT TYPE	PER ISSUED V		4 01/01/25 TO 01/ EST VALUE	31/25 FEES	ISSUED		YEAR TO DATE EST VALUE	FEES
DOORS DOOR	1	0	0	45.00	1	0	0	45.00
PROJECT TOTALS	1	0	0	45.00	1	0	0	45.00
WINDOWS WINDOWS	9	0	0	1,095.00	9	0	0	1,095.00
PROJECT TOTALS	9	0	0	1,095.00	9	0	0	1,095.00
REMODEL/ REPAIR RESIDENTIAL REMODEL/ REPAIR RESIDENTIAL CERTIFICATE OF OCCUPANCY RES	7 1	0 0	0 0	2,630.49 .00	7 1	0 0	0 0	2,630.49 .00
PROJECT TOTALS	8	0	0	2,630.49	8	0	0	2,630.49
REMODEL/ REPAIR COMMERCIAL REMODEL/ REPAIR COMMERCIAL DEMO LIMITED COM TEMP CERTIFICATE OCCUPANCY CERTIFICATE OF OCCUPANCY RES	2 1 2 3	0 0 0 0	150,900 0 0 0	7,455.00 85.00 200.00 200.00	2 1 2 3	0 0 0 0	150,900 0 0 0	7,455.00 85.00 200.00 200.00
PROJECT TOTALS	8	0	150,900	7,940.00	8	0	150,900	7,940.00
ELECTRIC ELECTRIC BASIC	2	0	0	130.00	2	0	0	130.00
PROJECT TOTALS	2	0	0	130.00	2	0	0	130.00
ELECTRIC GENERATOR GENERATOR	1	0	0	145.00	1	0	0	145.00
PROJECT TOTALS	1	0	0	145.00	1	0	0	145.00
SOLAR PANEL SOLAR PANEL	3	0	0	300.00	3	0	0	300.00
PROJECT TOTALS	3	0	0	300.00	3	0	0	300.00
FIRE SPRINKLER FIRE SPRINKLER	5	0	0	340.00	5	0	0	340.00
PROJECT TOTALS	5	0	0	340.00	5	0	0	340.00
FIRE ALARM ELECTRIC BASIC FIRE ALARM	1 5	0 0	0 0	.00 255.00	1 5	0 0	0 0	.00 255.00
PROJECT TOTALS	6	0	0	255.00	6	0	0	255.00
HVAC HVAC (AC+FURNACE) REPLACE RES	5	0	0	225.00	5	0	0	225.00



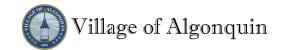
PERMITS ISSUED ANALYSIS

PROJECT TOTALS	5	0	0	225.00	5	0	0	225.00
		JA	NUARY 2025					

DEPARTMENT: COMMUNITY DEVELOPMEN

			4 01/01/25 TO 01/				TS YEAR TO DATE -	
PROJECT TYPE KITCHEN HOOD DUCT COMMERCIAL	ISSUED	VOIDED	EST VALUE	FEES	ISSUED	VOIDED	EST VALUE	FEES
KITCHEN HOOD AND DUCT COM	1	0	0	85.00	1	0	0	85.00
PROJECT TOTALS	1	0	0	85.00	1	0	0	85.00
RADON SYSTEM MECHANICAL PERMIT RES	1	0	0	45.00	1	0	0	45.00
PROJECT TOTALS	1	0	0	45.00	1	0	0	45.00
BUSINESS REGISTRATION BUSINESS REGISTRATION	2	0	0	.00	2	0	0	.00
PROJECT TOTALS	2	0	0	.00	2	0	0	.00
WATER HEATER/ SOFTENER PLUMBING REPLACE	5	0	0	50.00	5	0	0	50.00
PROJECT TOTALS	5	0	0	50.00	5	0	0	50.00
PLUMBING REMODEL/ REPAIR COMMERCIAL PLUMBING	1 1	0 0	6,000 0	340.00 45.00	1 1	0 0	6,000 0	340.00 45.00
PROJECT TOTALS	2	0	6,000	385.00	2	0	6,000	385.00
ELEVATOR/ ESCALATOR ELEVATOR INSTALL PERMIT COM	1	0	0	85.00	1	0	0	85.00
PROJECT TOTALS	1	0	0	85.00	1	0	0	85.00
SIGN/ BANNER SIGN GROUND OR FREESTANDING	15	0	0	1,892.00	15	0	0	1,892.00
PROJECT TOTALS	15	0	0	1,892.00	15	0	0	1,892.00
DEPARTMENT TOTALS	122	0	984,586	71,030.74	122	0	984,586	71,030.74
REPORT TOTALS	122	0	984,586	71,030.74	122	0	984,586	71,030.74

** END OF REPORT - Generated by Heena Lee **



DETAIL

PERMITS ISSUED ANALYSIS

JANUARY 2025

DEPARTMENT: COMMUNITY DEVELOPMEN PROJECT : SHED

APPLICATION REF	EST COST	LOCATION OWNER			PARCEL CODE			
65912	8,000	700 REGAL	LANE		19-32-254-024	4		
	,	MELAND, K	CANE T					
					PERMITS 01/01/2	5 - 01/31/25	PERMITS YEAR	TO DATE
PERMIT NUMBER	TYPE	STATUS	EST COST ISSUED	EXPIRES	EST VALUE	FEES	EST VALUE	FEES
в20223705	SHED PIEF	RS ISSUED	8,000 01/22/2	5 07/21/25	8,000	45.00	8,000	45.00
DESC OF WORK: INSTALL NEW SHE SEE TEXT PARTIES INVOLVED: GEN CONTRA TUFF PROPOWNER MELA	SHED							
APPLICATION TOTALS PROJECT TOTALS					8,000	45.00 45.00	8,000	45.00 45.00



DETAIL

PERMITS ISSUED ANALYSIS

JANUARY 2025

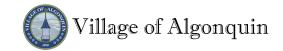
DEPARTMENT: COMMUNITY DEVELOPMEN PROJECT : NEW RESIDENTIAL BUILDING

APPLICATION REF	EST COST	LOCATION OWNER			PARCEL CODE			
62799	226,006	115 ELLIS LENNAR HOM			18-36-328-00			
DEDMIT NUMPER	TVDE	CTATUS		EVDTDES	PERMITS 01/01/25	- 01/31/25 FEES	PERMITS YEAR EST VALUE	
LOT: 86 - PL PARTIES INVOLVED: DEVELOPER LENN ELECTRCIAN INDE GEN CONTRA DELT GEN CONTRA ADVA GEN CONTRA OBSJ PROPOWNER LENN	AN:RAINER / IAR EPENDENT ELEC A CARPENTRY NTAGE CONTR/ DIAN ASPLHA	WATER METER CTRIC CONTRA CONTRACTORS ACTOR SOLUTI	ACTORS		EST VALUE 0	FEES 50.00	est value 0	FEES 50.00
APPLICATION TOTALS						50.00		50.00
62914	228,906				18-36-328-004			
		LENNAR HOM	IES					
					PERMITS 01/01/25		PERMITS YEAR	
	AN:SANTA ROS	SA / WATER M			EST VALUE 0	FEES 50.00	EST VALUE 0	FEES 50.00
GEN CONTRA DELT GEN CONTRA ADVA GEN CONTRA OBSJ PROPOWNER LENN PLUMBING S3 F	A CARPENTRY NTAGE CONTRA DIAN ASPLHA	CONTRACTORS	5					
APPLICATION TOTALS						50.00		50.00
63015	235,561	117 ELLIS LENNAR HOM			18-36-328-008			
PERMIT NUMBER	ТҮРЕ	STATUS	EST COST ISSUED	EXPIRES	PERMITS 01/01/25 EST VALUE	- 01/31/25 FEES	PERMITS YEAR EST VALUE	TO DATE FEES
OR20223709 DESC OF WORK:	CO RES	COMPLT	235,561 01/16/25		O	50.00	O O	50.00
	CROSSING: N	NEW HOME EL	EV F- 3396 SQ FT	HOME				

LENNAR WESTVIEW CROSSING: NEW HOME ELEV F- 3396 SQ FT HOME LOT: 87 - PLAN:SANTA ROSA / WATER METER 1" PARTIES INVOLVED:



DEVELOPER LENNAR					
DEPARTMENT: COMMUNITY DEVELOPMEN PROJECT : NEW RESIDENTIAL BUILDING	JANUARY 2025				DETAIL
APPLICATION REF EST COST LOCATION		PARCEL CODE			
OWNER ELECTRCIAN INDEPENDENT ELECTRIC CONTR GEN CONTRA DELTA CARPENTRY CONTRACTOR GEN CONTRA ADVANTAGE CONTRACTOR SOLUT GEN CONTRA OBSIDIAN ASPLHAT PROPOWNER LENNAR HOMES PLUMBING S3 PLUMBING AND MECHANICAL ROOFING TIM COTE INC	S INS				
APPLICATION TOTALS			50.00		50.00
64016 275,000 4161 WAND PULTE HOM	ERLUST DRIVE E LLC TAX DEPT	18-25-458-001			
		PERMITS 01/01/25		PERMITS YEA	
PERMIT NUMBER TYPE STATUS OR20223625 CO RES COMPLT	EST COST ISSUED EXPIRES 275,000 01/07/25	EST VALUE 0	FEES 100.00	EST VALUE 0	FEES 100.00
DESC OF WORK: PULTE TRAILS OF WOODS CREEK: NEW 378 PLAN: WAVERLY LOT #138 / WATER METER PARTIES INVOLVED: ELECTRCIAN SUPERIOR ELECTRICAL TECHNO GEN CONTRA ADVANTAGE CONTRACTOR SOLUT GEN CONTRA EVANS & SONS OTHER CCA MIDWEST INC PROPOWNER PULTE HOME LLC TAX DEPT PLUMBING HD PLUMBING AND HEATING IN PLUMBING PLUMBING SYSTEMS & REPAIR ROOFING RABY ROOFING INC	1" LOGIES INS C				
APPLICATION TOTALS			100.00		100.00
64564 257,911 218 RHINE LENNAR HO		18-36-380-011			
PERMIT NUMBER TYPE STATUS	EST COST ISSUED EXPIRES	PERMITS 01/01/25 EST VALUE	- 01/31/25 FEES	PERMITS YEA EST VALUE	R TO DATE FEES
WM20223675 WTR METER ISSUED OT20223676 TEMP CO ISSUED	257,911 01/15/25 01/15/26 257,911 01/15/25 04/15/25		584.00 100.00		584.00 100.00
DESC OF WORK: LENNAR WESTVIEW CROSSING: NEW HOME EL LOT: 48 - PLAN: SEQUOIA / WATER METE PARTIES INVOLVED: DEVELOPER LENNAR ELECTRCIAN INDEPENDENT ELECTRIC CONTR GEN CONTRA DELTA CARPENTRY CONTRACTOR GEN CONTRA ADVANTAGE CONTRACTOR SOLUT GEN CONTRA OBSIDIAN ASPLHAT PROPOWNER LENNAR HOMES PLUMBING S3 PLUMBING AND MECHANICAL	EV- G -5154 SQ FT HOME R 1" ACTORS S	U	100.00	0	100.00
APPLICATION TOTALS			684.00		684.00



PERMITS ISSUED ANALYSIS

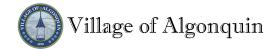
64569

252,600 214 RHINEBECK WAY LENNAR HOMES

18-36-380-013

PERMIT NUMBER DEPARTMENT: COMMUNI PROJECT : NEW RES	TYPE TY DEVELOPME IDENTIAL BUI			EXPIRES ARY 2025	PERMITS 01/01/25 EST VALUE	- 01/31/25 FEES	PERMITS YEAF EST VALUE	R TO DATE FEES DETAIL
APPLICATION REF	EST COST	LOCATION			PARCEL CODE			
LOT: 50 - PLAN PARTIES INVOLVED: DEVELOPER LENN ELECTRCIAN INDE GEN CONTRA DELT GEN CONTRA ADVA GEN CONTRA OBSI PROPOWNER LENN	: SEQUOIA / AR PENDENT ELEC A CARPENTRY NTAGE CONTRA DIAN ASPLHAT	ISSUED EW HOME EL WATER METE TRIC CONTR CONTRACTOR CTOR SOLUT	ACTORS S INS	04/22/25	0 0	584.00 100.00	0 0	584.00 100.00
APPLICATION TOTALS 64572	215,561	208 RHINE LENNAR HC			18-36-380-016	684.00		684.00
LOT: 53 - PLAN: PARTIES INVOLVED: DEVELOPER LENN ELECTRCIAN INDE GEN CONTRA DELT GEN CONTRA ADVA GEN CONTRA OBSI PROPOWNER LENN PLUMBING S3 P	SANTA ROSA / AR PENDENT ELEC A CARPENTRY NTAGE CONTRA DIAN ASPLHAT	ISSUED EW HOME E WATER MET TRIC CONTR CONTRACTOR CTOR SOLUT	215,561 01/02/25 215,561 01/02/25 LEV F- 3396 SQ FT H ER 1" ACTORS S INS	04/02/25	PERMITS 01/01/25 EST VALUE 0 0	- 01/31/25 FEES 584.00 100.00	PERMITS YEAR EST VALUE 0 0	R TO DATE FEES 584.00 100.00
APPLICATION TOTALS						684.00		684.00
64574	198,545	206 RHINE LENNAR HC			18-36-380-017			

					PERMITS 01/01/25	5 - 01/31/25	PERMITS YEAR	R TO DATE
PERMIT NUMBER	TYPE	STATUS	EST COST ISSUED	EXPIRES	EST VALUE	FEES	EST VALUE	FEES
WM20223693	WTR METER	ISSUED	198,545 01/21/25	01/21/26	0	584.00	0	584.00
от20223694	TEMP CO	ISSUED	198,545 01/21/25	04/21/25	0	100.00	0	100.00
DESC OF WORK:								



PERMITS ISSUED ANALYSIS

LENNAR WESTVIEW CROSSING: NEW HOME ELEV G - 3773 SQ FT HOME


LOT:54 -BISCAYNE PLAN / WATER METER 1"

JANUARY 2025

DEPARTMENT: COMMUNITY DEVELOPMEN PROJECT : NEW RESIDENTIAL BUILDING

	-	-		-	
υ	E	ь.	А	т	L

PROJECT : NEW RI	ESIDENTIAL BUILDING					DETAIL
APPLICATION REF	EST COST LOCATION OWNER	N	PARCEL CODE			
GEN CONTRA DEI GEN CONTRA AD GEN CONTRA OB PROPOWNER LEI	D: NNAR DEPENDENT ELECTRIC CONT LTA CARPENTRY CONTRACTO VANTAGE CONTRACTOR SOLU SIDIAN ASPLHAT	DRS JTINS				
APPLICATION TOTALS	S			684.00		684.00
54575		IEBECK WAY IOMES	18-36-380-018			
PERMIT NUMBER DT20223695 DESC OF WORK:	TYPE STATUS TEMP CO ISSUED	EST COST ISSUED EXPIRES 202,401 01/16/25 04/16/25	PERMITS 01/01/25 EST VALUE 0	- 01/31/25 FEES 100.00	PERMITS YEA EST VALUE 0	AR TO DATE FEES 100.00
PARTIES INVOLVED DEVELOPER LED ELECTRCIAN INI GEN CONTRA DEI GEN CONTRA AD GEN CONTRA AD PROPOWNER LED PLUMBING S3	NNAR DEPENDENT ELECTRIC CONT LTA CARPENTRY CONTRACTO VANTAGE CONTRACTOR SOLU SIDIAN ASPLHAT NNAR HOMES PLUMBING AND MECHANICA	TRACTORS DRS JTINS				
PPLICATION TOTALS	-		10 26 200 010	100.00		100.00
54576	205,553 202 RHIN LENNAR H		18-36-380-019			
ERMIT NUMBER	TYPE STATUS	EST COST ISSUED EXPIRES	PERMITS 01/01/25 EST VALUE	- 01/31/25 FEES	PERMITS YEA	AR TO DATE FEES
M20223745 DESC OF WORK: LENNAR WESTVII LOT:56 -BISCA PARTIES INVOLVEI DEVELOPER LEI ELECTRCIAN INI GEN CONTRA DEI GEN CONTRA AD	WTR METER ISSUED EW CROSSING: NEW HOME E YNE PLAN / WATER METER D: NNAR DEPENDENT ELECTRIC CONT LTA CARPENTRY CONTRACTO VANTAGE CONTRACTOR SOLU SIDIAN ASPLHAT	205,553 01/31/25 01/31/26 ELEV G - 3773 SQ FT HOME 1" FRACTORS DRS	0	584.00	0	584.00
	NNAR HOMES PLUMBING AND MECHANICA	AL				



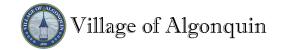
PERMITS ISSUED ANALYSIS

64577

255,434 391 WEST POINT CIRCLE LENNAR HOMES

18-36-380-021

PERMIT NUMBER	TYPE	STATUS	EST COST ISSUE	D EXPIRES	PERMITS 01/01/25 EST VALUE	- 01/31/25 FEES	PERMITS YEAF EST VALUE	R TO DATE FEES
DEPARTMENT: COMMUNIT PROJECT : NEW RESI	Y DEVELOPME DENTIAL BUI							DETAIL
APPLICATION REF	EST COST	LOCATION OWNER			PARCEL CODE			
LOT: 58 - PLAN: PARTIES INVOLVED: DEVELOPER LENNA ELECTRCIAN INDEF	SEQUOIA / R PENDENT ELEC	ISSUED ISSUED EW HOME EL WATER METE	ACTORS	/25 04/13/25	0 0	584.00 100.00	0 0	584.00 100.00
GEN CONTRA DELTA GEN CONTRA ADVAN GEN CONTRA OBSID PROPOWNER LENNA PLUMBING S3 PL	TAGE CONTRA IAN ASPLHAT	CTOR SOLUT						
APPLICATION TOTALS 64639	170.959	2621 LENO			10 21 200 012	684.00		684.00
04039	170,959		(USA) REAL ESTATE	E GROUP INC	19-31-380-012			
					PERMITS 01/01/25	- 01/31/25	PERMITS YEAF	R TO DATE
OTHER VERUN OTHER TEMKC PROPOWNER FORES PLUMBING ACTIC	72 / WATER EER ARCHITEC ORTON INC ITAGE CONTRA D CONCRETE IDDWEST INC M LAND SERI A LLC SIDING	1863 SQ FT METER 1" TURE LLC CTOR SOLUT: CES EAL ESTATE	INS		EST VALUE O	FEES 584.00	EST VALUE O	FEES 584.00
APPLICATION TOTALS	170 120	2040			10 21 201 011	584.00		584.00
64643	172,136		USA) REAL ESTATE	E GROUP INC	19-31-381-011			
PERMIT NUMBER	ТҮРЕ	STATUS	EST COST ISSUE	D EXPIRES	PERMITS 01/01/25 EST VALUE	- 01/31/25 FEES	PERMITS YEAF EST VALUE	R TO DATE FEES



PERMITS	ISSUED	ANALYSIS
---------	--------	----------

	TR METER ISSUED	0 01/28/25 01/28/26	0 584.00 JANUARY 2025	0	584.00			
DEPARTMENT: COMMUN PROJECT : NEW RE	ITY DEVELOPMEN SIDENTIAL BUILDING							DETAIL
APPLICATION REF	EST COST LOCA OWNE			PARC	CEL CODE			
PLAN: F402 LOT PARTIES INVOLVED ARCHITECT PRE ELECTRCIAN FOR GEN CONTRA D R GEN CONTRA ADV GEN CONTRA CCA OTHER CUS OTHER VER OTHER TEM PROPOWNER FOR PLUMBING ACT	TEMP CO ISS ESERVE: NEW 1863 #120 / WATER METE MIER ARCHITECTURE CE ELEC-TECH LLC HORTON INC ANTAGE CONTRACTOR AND CONCRETE	UED 0 01/ SQ FT NEW HOME R 1" SOLUTINS STATE GROUP INC	29/25 04/29/25		0	75.00	0	75.00
APPLICATION TOTALS						659.00		659.00
54661		RHINEBECK WAY		18-3	36-380-020	033.00		055.00
	LENN	AR HOMES						
						- 01/31/25	PERMITS YEAR	
LOT: 57 - PL PARTIES INVOLVED DEVELOPER LEN ELECTRCIAN IND GEN CONTRA DEL GEN CONTRA ADV GEN CONTRA OBS PROPOWNER LEN	WTR METER ISS W CROSSING: NEW 49 AN: ADAMS WATER ME : NAR EPENDENT ELECTRIC TA CARPENTRY CONTR ANTAGE CONTRACTOR IDIAN ASPLHAT	64 ELEV F - S ATER 1" CONTRACTORS ACTORS SOLUTINS	31/25 01/31/26	EST V4	O O	FEES 584.00	EST VALUE O	FEES 584.00
APPLICATION TOTALS				10		584.00		584.00
54683		WEST POINT CIRCLE		18-3	36-377-044			
					01 /01 /25	01/01/05		
ERMIT NUMBER	TYPE STA	TUS EST COST ISS	UED EXPIRES	PERMITS EST VA		- 01/31/25 FEES	PERMITS YEAR EST VALUE	TO DATE FEES
VM20223742 DESC OF WORK: LENNAR WESTVIE	WTR METER ISS W CROSSING: NEW 49 N: ADAMS WATER MET :	UED 227,468 01/ 64 ELEV F - S	31/25 01/31/26		0	584.00	0	584.00

DEVELOPER LENNAR



PERMITS ISSUED ANALYSIS

ELECTRCIAN INDEPENDENT ELECTRIC CONTRACTORS

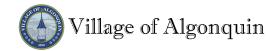
		JANUARY 2025				
DEPARTMENT: COMMUN PROJECT : NEW RES	ITY DEVELOPMEN SIDENTIAL BUILDING					DETAIL
APPLICATION REF	EST COST LOCATION		PARCEL CODE			
GEN CONTRA ADV GEN CONTRA OBS PROPOWNER LEN		INS				
APPLICATION TOTALS				584.00		584.00
64684	249,712 400 WEST	POINT CIRCLE	18-36-377-043			
	LENNAR HO	DMES				
			PERMITS 01/01/25	- 01/31/25	PERMITS YEAR	TO DATE
PERMIT NUMBER	TYPE STATUS	EST COST ISSUED EXPIRES	EST VALUE	FEES	EST VALUE	FEES
WM20223673 0T20223674	WTR METER ISSUED TEMP CO ISSUED	249,712 01/15/25 01/15/26 249,712 01/15/25 04/15/25	0	584.00 100.00	0	584.00 100.00
DESC OF WORK:		245,712 01/15/25 04/15/25	0	100.00	0	100.00
LOT: 4 - PLAN: PARTIES INVOLVED DEVELOPER LENI ELECTRCIAN INDI GEN CONTRA DEL GEN CONTRA ADV/ GEN CONTRA OBS PROPOWNER LENI	SEQUOIA / WATER METER : NAR EPENDENT ELECTRIC CONTF TA CARPENTRY CONTRACTOP ANTAGE CONTRACTOR SOLUT IDIAN ASPLHAT	RACTORS RS TNS				
APPLICATION TOTALS				684.00		684.00
64784	205,553 396 WEST LENNAR HO	POINT CIRCLE	18-36-377-045			
			PERMITS 01/01/25		PERMITS YEAR	
PERMIT NUMBER WM20223743 DESC OF WORK:	TYPE STATUS WTR METER ISSUED	EST COST ISSUED EXPIRES 205,553 01/31/25 01/31/26	EST VALUE 0	FEES 584.00	est value 0	FEES 584.00
		EV G - 3773 SQ FT HOME				
PARTIES INVOLVED	NE PLAN / WATER METER 1 •					
DEVELOPER LEN	NAR					
	EPENDENT ELECTRIC CONTR					
	TA CARPENTRY CONTRACTOR ANTAGE CONTRACTOR SOLUT					
GEN CONTRA OBS		-				

PROPOWNER LENNAR HOMES PLUMBING S3 PLUMBING AND MECHANICAL

 APPLICATION TOTALS
 584.00
 584.00

 64878
 275,000
 8 LIAM COURT
 18-25-401-003

 PULTE HOME LLC TAX DEPT
 18-25-401-003
 18-25-401-003



PERMIT NUMBER	ТҮРЕ	STATUS	EST COST ISSUED EXPIRES	PERMITS 01/01/25 EST VALUE	- 01/31/25 FEES	PERMITS YEAR EST VALUE	TO DATE FEES
DEPARTMENT: COMMUNIT PROJECT : NEW RESI	Y DEVELOPME DENTIAL BUI		JANUART 2023				DETAIL
APPLICATION REF	EST COST	LOCATION OWNER		PARCEL CODE			
WM20223639 OT20223640 DESC OF WORK:	WTR METER TEMP CO	ISSUED ISSUED	275,000 01/07/25 01/07/26 275,000 01/06/25 04/06/25	0 0	584.00 75.00	0 0	584.00 75.00
PLAN: LOT #2 NE PARTIES INVOLVED:	WBERRY / W	ATER METER					
ELECTRCIAN SUPER GEN CONTRA ADVAN GEN CONTRA EVANS OTHER CCA M	ITAGE CONTRA						
PROPOWNER PULTE PLUMBING HD PL PLUMBING PLUME	HOME LLC TA UMBING AND SING SYSTEMS	HEATING IN & REPAIR I					
ROOFING RABY	ROOFING INC				659.00		659.00
64919	275.000	4110 WANDI	ERLUST DRIVE	18-25-478-003	033.00		055.00
0.020	2.0,000		E LLC TAX DEPT	20 20 110 000			
				PERMITS 01/01/25	_ 01/31/25	PERMITS YEAR	TO DATE
PERMIT NUMBER	TYPE	STATUS	EST COST ISSUED EXPIRES	EST VALUE	FEES	EST VALUE	FEES
от20223679	TEMP CO	ISSUED	275,000 01/16/25 04/16/25	0	75.00	0	75.00
DESC OF WORK:	WOODS CREEK	• NEW 230	1 SQ FT NEW HOME				
PLAN: LOT # 164	NEWBERRY	/ WATER ME	TER 1"				
PARTIES INVOLVED:		,					
ELECTRCIAN SUPER							
GEN CONTRA ADVAN GEN CONTRA EVANS		CTOR SOLUT:	INS				
	IDWEST INC						
	HOME LLC TA	AX DEPT					
	UMBING AND						
	ING SYSTEMS ROOFING INC		INC				
KOOFING KABT	KOOFING INC						
APPLICATION TOTALS					75.00		75.00
64920	275,000	4130 WANDI	ERLUST DRIVE	18-25-478-001			
	,	DULL TE LION					
	,	PULTE HOM	E LLC TAX DEPT				
				PERMITS 01/01/25		PERMITS YEAR	
PERMIT NUMBER		STATUS	EST COST ISSUED EXPIRES	EST VALUE	FEES	EST VALUE	FEES
WM20223720	WTR METER	STATUS ISSUED	EST COST ISSUED EXPIRES 275,000 01/27/25 01/27/26	EST VALUE	FEES 584.00	EST VALUE 0	FEES 584.00
		STATUS	EST COST ISSUED EXPIRES	EST VALUE	FEES	EST VALUE	FEES
WM20223720 OT20223721 DESC OF WORK: PULTE TRAILS OF	WTR METER TEMP CO WOODS CREEK	STATUS ISSUED ISSUED : NEW	EST COST ISSUED EXPIRES 275,000 01/27/25 01/27/26 275,000 01/27/25 04/27/25 SQ FT NEW HOME	EST VALUE	FEES 584.00	EST VALUE 0	FEES 584.00
WM20223720 OT20223721 DESC OF WORK:	WTR METER TEMP CO WOODS CREEK	STATUS ISSUED ISSUED : NEW	EST COST ISSUED EXPIRES 275,000 01/27/25 01/27/26 275,000 01/27/25 04/27/25 SQ FT NEW HOME	EST VALUE	FEES 584.00	EST VALUE 0	FEES 584.00



DETAIL

PERMITS ISSUED ANALYSIS

ELECTRCIAN SUPERIOR ELECTRICAL TECHNOLOGIES

DEDARTMENT · COMMUNITY DEVELOPMEN

JANUARY 2025

DEPARIMENT.			-
PROJECT :	NEW RESIDI	ENTIAL BUI	DING
APPI TCATTON	RFF	EST COST	LOCATTON

OWNER GEN CONTRA ADVANTAGE CONTRACTOR SOLUTINS GEN CONTRA EVANS & SONS CCA MIDWEST INC OTHER PROPOWNER PULTE HOME LLC TAX DEPT PLUMBING HD PLUMBING AND HEATING INC PLUMBING SYSTEMS & REPAIR INC PLUMBING ROOFING RABY ROOFING INC

659.00 659.00 APPLICATION TOTALS 64923 170,959 2936 HARNISH DRIVE 19-31-381-010 FORESTAR (USA) REAL ESTATE GROUP INC

PARCEL CODE

275,000

22,767.25

275,000

					PERMITS 01/01/25	- 01/31/25	PERMITS YEAR	TO DATE
PERMIT NUMBER	TYPE	STATUS	EST COST ISSUED	EXPIRES	EST VALUE	FEES	EST VALUE	FEES
от20223732	TEMP CO	ISSUED	170,959 01/28/25	5 04/28/25	0	75.00	0	75.00
DESC OF WORK:								
	ND RESERVE: NEW		NEW HOME					
	LOT #121 / WATER	R METER 1"						
PARTIES INVOL								
	PREMIER ARCHITEC							
	FORCE ELEC-TECH	LLC						
	D R HORTON INC							
	ADVANTAGE CONTRA	ACTOR SOLUT	INS					
	UPLAND CONCRETE							
	CCA MIDWEST INC							
	CUSTOM LAND SERI	ICES						
	VERUNA LLC							
	TEMKO SIDING							
	FORESTAR (USA) F		GROUP INC					
	ACTION PLUMBING	CO INC						
ROOFING	LAZZARELLI INC							
APPLICATION TOT	TALS					75.00		75.00
65840	275,000	4180 WAND	ERLUST DRIVE		18-25-451-029			
05010	,		E LLC TAX DEPT		10 20 102 020			
					PERMITS 01/01/25	<u>- 0</u> 1/31/25	PERMITS YEAR	TO DATE
PERMIT NUMBER	TYPE	STATUS	EST COST ISSUED	EXPIRES	EST VALUE	FEES	EST VALUE	FEES

B20223667 NEWRESBLDG ISSUED 275,000 01/14/25 01/14/26 DESC OF WORK: PULTE TRAILS OF WOODS CREEK: NEW 2391 SQ FT NEW HOME PLAN: LOT #157 NEWBERRY / WATER METER 1" PARTIES INVOLVED: ELECTRCIAN SUPERIOR ELECTRICAL TECHNOLOGIES GEN CONTRA ADVANTAGE CONTRACTOR SOLUTINS GEN CONTRA EVANS & SONS

OTHER CCA MIDWEST INC

PROPOWNER PULTE HOME LLC TAX DEPT

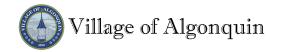
PLUMBING HD PLUMBING AND HEATING INC

22,767.25



PERIVITIS ISSUED ANALISIS PLUMBING PLUMBING SYSTEMS & REPAIR INC JANUARY 2025				
DEPARTMENT: COMMUNITY DEVELOPMEN PROJECT : NEW RESIDENTIAL BUILDING				DETAIL
APPLICATION REF EST COST LOCATION	PARCEL CODE			
OWNER ROOFING RABY ROOFING INC				
APPLICATION TOTALS		22,767.25		22,767.25
65866 172,136 2720 HARNISH DRIVE FORESTAR (USA) REAL ESTATE GROUP INC	19-31-326-02	1		
PERMIT NUMBERTYPESTATUSEST COST ISSUEDEXPIRESB20223739NEWRESBLDG ISSUED172,13601/31/2501/31/26DESC OF WORK:HORTON GRAND RESERVE:NEW 1744 SQ FT NEW HOMEPLAN: F401 LOT #1 / WATER METER 1"PARTIES INVOLVED:ARCHITECT PREMIER ARCHITECTUREELECTRCIAN FORCE ELEC-TECH LLCGEN CONTRA D R HORTON INCGEN CONTRA ADVANTAGE CONTRACTOR SOLUTINSGEN CONTRA UPLAND CONCRETEGEN CONTRA CCA MIDWEST INCOTHERVERUNA LLCOTHERVERUNA LLCOTHERTEMKO SIDINGPROPOWNER FORESTAR (USA) REAL ESTATE GROUP INCPLUMBINGAZZARELLI INC	PERMITS 01/01/2 EST VALUE 172,136	5 - 01/31/25 FEES 9,906.00	PERMITS YE EST VALUE 172,136	EAR TO DATE FEES 9,906.00
APPLICATION TOTALS		9,906.00		9,906.00
65911 162,550 2730 HARNISH DRIVE FORESTAR (USA) REAL ESTATE GROUP INC	19-31-326-02	2		
PERMIT NUMBER TYPE STATUS EST COST ISSUED EXPIRES	PERMITS 01/01/2 EST VALUE	5 - 01/31/25 FEES	PERMITS YE EST VALUE	EAR TO DATE FEES
B20223738 NEWRESBLDG ISSUED 162,550 01/31/25 01/31/26 DESC OF WORK: HORTON GRAND RESERVE: NEW 1660 SQ FT NEW HOME PLAN: F400 LOT #002 LOOKOUT / WATER METER 1" PARTIES INVOLVED: ARCHITECT PREMIER ARCHITECTURE ELECTRCIAN FORCE ELEC-TECH LLC GEN CONTRA D R HORTON INC GEN CONTRA ADVANTAGE CONTRACTOR SOLUTINS GEN CONTRA VPLAND CONCRETE GEN CONTRA CCA MIDWEST INC OTHER CUSTOM LAND SERICES OTHER VERUNA LLC OTHER TEMKO SIDING PROPOWNER FORESTAR (USA) REAL ESTATE GROUP INC PLUMBING ACTION PLUMBING CO INC	162,550	9,818.00	162,550	9,818.00





APPLICATION TOTALS			JANUARY 2025		9,818.00		9,818.00
DEPARTMENT: COMMUNIT PROJECT : NEW RESI	Y DEVELOPME DENTIAL BUI		SANGART 2025		DETAIL		
APPLICATION REF	EST COST	LOCATION OWNER		PARCEL CODE			
PROJECT TOTALS				609,686	51,992.25	609,686	51,992.25



DETAIL

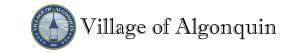
PERMITS ISSUED ANALYSIS

JANUARY 2025

DEPARTMENT: COMMUNITY DEVELOPMEN PROJECT : ADDITION/ BUILDOUT COMMERCIAL

	,							
APPLICATION REF	EST COST	LOCATION OWNER			PARCEL CODE			
62823	4,200,000	115 EASTG	ATE DRIVE AREA PUBLIC LIBRA	RY DISTRICT	19-34-252-019)		
PERMIT NUMBER OR20223621 DESC OF WORK:	TYPE CO RES	STATUS COMPLT	EST COST ISSUED 4,200,000 01/02/2 H FLOORS; 2 STORY	EXPIRES 5	PERMITS 01/01/25 EST VALUE 0	5 - 01/31/25 FEES 320.00	PERMITS YEA EST VALUE 0	R TO DATE FEES 320.00
ADDING SUNKEN E PARTIES INVOLVED: ARCHITECT PROE GEN CONTRA SMC PROPOWNER ALGO	EXTERIOR PATI	O TURE & DES SERVICES UBLIC LIBR/	IGN ARY DISTRICT					
APPLICATION TOTALS						320.00		320.00
65499	40,000		TY LINE ROAD		19-32-351-021			
		HARRIS TR	SVGS BANK TR 11 5	374				
PERMIT NUMBER OR20223661	TYPE CO RES	STATUS COMPLT	EST COST ISSUED 40,000 01/13/2	EXPIRES	PERMITS 01/01/25 EST VALUE 0	5 - 01/31/25 FEES .00	PERMITS YEA EST VALUE 0	R TO DATE FEES .00
ELECTRICAL WITH PARTIES INVOLVED: ELECTRCIAN VIPE GEN CONTRA NHI OTHER PHOE PROPOWNER HARF	I LED UPGRADE ER ELECTRIC CONSTRUCTION ENIX MECHANIC	S	DCATE 3 WALLS MINI 5374	MAL				
APPLICATION TOTALS						.00		.00
65815	210,000		H RANDALL ROAD		03-06-226-006	5		
		SHERRY DE	VOGE					
PERMIT NUMBER	TYPE	STATUS	EST COST ISSUED	EXPIRES	PERMITS 01/01/25 EST VALUE	5 - 01/31/25 FEES	PERMITS YEA EST VALUE	R TO DATE FEES
B20223647 DESC OF WORK: RETAIL STORE BU GOOD FEET	ADDBULD C		210,000 01/09/2		210,000	2,506.00	210,000	2,506.00
PARTIES INVOLVED: ELECTRCIAN KAS FIRE PROTE FIRE GEN CONTRA MCNE OTHER PRIC	ELECTRIC CONTROL INC	INC						
	JRANCE HEATIN		CONDITIONING I					

PERMITS ISSUED ANALYSIS PLUMBING MCNELLY SERVICES INC



DEPARTMENT: COMMUNITY DEVELOPMEN PROJECT : ADDITION/ BUILDOUT COMMERCIAL	JANUARY 2025	DETAIL
APPLICATION REF EST COST LOCATION OWNER	PARCEL CODE	
APPLICATION TOTALS PROJECT TOTALS	2,506.00 210,000 2,826.00 210,000	2,506.00 2,826.00



DETAIL

PERMITS ISSUED ANALYSIS

JANUARY 2025

DEPARTMENT: COMMUNITY DEVELOPMEN PROJECT : DEMOLITION

APPLICATION REF	EST COST	LOCATION OWNER			PARCEL CODE			
65884	0	910 WEST LION TOOL	ALGONQUIN ROAD /DIE CO		19-28-402-015			
PERMIT NUMBER	TYPE	STATUS	EST COST ISSUED	EXPIRES	PERMITS 01/01/25 EST VALUE	5 - 01/31/25 FEES	PERMITS YEAR EST VALUE	TO DATE FEES
D20223713 DESC OF WORK: DEMO EXISTING PARTIES INVOLVED GEN CONTRA KOP	OFFICE WALLS		0 01/24/2	5 07/23/25	0	85.00	0	85.00
PROPOWNER LIO	N TOOL/DIE C N BEHNKE							
APPLICATION TOTALS PROJECT TOTALS					0	85.00 85.00	0	85.00 85.00



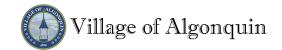
DETAIL

PERMITS ISSUED ANALYSIS

JANUARY 2025

DEPARTMENT: COMMUNITY DEVELOPMEN PROJECT : DRIVEWAY/ APPROACH

APPLICATION REF	EST COST LOCA OWNE	ATION ER		PARCEL CODE			
65791		2 HOLLY LANE		19-28-451-015			
	WADD	DELL ROBERT R E	T AL				
				PERMITS 01/01/25	- 01/31/25	PERMITS YEAR	TO DATE
PERMIT NUMBER	TYPE STA	ATUS EST COST		EST VALUE	FEES	EST VALUE	FEES
A20223726	DRIVE/ APP ISS	SUED 3,016	01/28/25 07/27/25	0	45.00	0	45.00
DESC_OF WORK:							
2.5" REMOVAL AN	ND REPLACEMENT OF	ASPHALT DRIVEWA	Y				
PARTIES INVOLVED:							
GEN CONTRA KAPI							
PROPOWNER WADE		AL					
					15 00		45 00
APPLICATION TOTALS				0	45.00	0	45.00
PROJECT TOTALS				0	45.00	0	45.00




DETAIL

PERMITS ISSUED ANALYSIS

JANUARY 2025

DEPARTMENT: COMMUNITY DEVELOPMEN PROJECT : FENCE

TROJECT : TENCE							DETAIL
APPLICATION REF	EST COST	LOCATION OWNER		PARCEL CODE			
65858	6,400		ERLUST DRIVE MORALES COTTO	18-25-451-032			
PERMIT NUMBER AF20223618 DESC OF WORK: BACKYARD ALUMINU	TYPE FENCE M FENCE, 3	STATUS ISSUED GATES	EST COST ISSUED EXPIRES 6,400 01/06/25 07/05/25	PERMITS 01/01/25 EST VALUE 0	- 01/31/25 FEES 45.00	PERMITS YEAR EST VALUE 0	TO DATE FEES 45.00
PARTIES INVOLVED: GEN CONTRA FENCE PROPOWNER REINA							
APPLICATION TOTALS 65892	5,000	1750 CHAR BAILEY BU		03-03-235-012	45.00		45.00
PERMIT NUMBER AF20223719 DESC OF WORK: 5FT TALL BLACK C	TYPE FENCE HAIN LINK F	STATUS ISSUED ENCE	EST COST ISSUED EXPIRES 5,000 01/23/25 07/22/25	PERMITS 01/01/25 EST VALUE 0	- 01/31/25 FEES 45.00	PERMITS YEAR EST VALUE 0	TO DATE FEES 45.00
PARTIES INVOLVED: GEN CONTRA PANOR PROPOWNER BAILE		LANDSCAPI	NG INC				
APPLICATION TOTALS 65935	10,590	216 RHINE KEVIN GRA		18-36-380-012	45.00		45.00
PERMIT NUMBER AF20223730 DESC OF WORK: INSTALLATION OF 6" BOARDS, 5 1/2 PARTIES INVOLVED: GEN CONTRA PARAM PROPOWNER KEVIN	" AND 3 1/2 OUNT FENCE		EST COST ISSUED EXPIRES 10,590 01/29/25 07/28/25 PVC FENCE, 54"GATE	PERMITS 01/01/25 EST VALUE 0	- 01/31/25 FEES 45.00	PERMITS YEAR EST VALUE 0	TO DATE FEES 45.00
APPLICATION TOTALS PROJECT TOTALS				0	45.00 135.00	0	45.00 135.00



DETAIL

PERMITS ISSUED ANALYSIS

JANUARY 2025

DEPARTMENT: COMMUNITY DEVELOPMEN PROJECT : DECK

APPLICATION REF	EST COST	LOCATION OWNER		PARCEL CODE			
65897	2,000	102 NORTH MANUEL TO	HUBBARD STREET RRES	19-34-131-010)		
				PERMITS 01/01/25	5 - 01/31/25	PERMITS YEAR	TO DATE
PERMIT NUMBER	TYPE	STATUS	EST COST ISSUED EXPIRES	EST VALUE	FEES	EST VALUE	FEES
A20223672 DESC OF WORK: REMOVE EXISTING	DECK G RAILING, RE	ISSUED	2,000 01/15/25 07/14/25 TREATED WOOD	0	45.00	0	45.00
PARTIES INVOLVED: GEN CONTRA O G PROPOWNER MANU	RENOVATIONS						
APPLICATION TOTALS PROJECT TOTALS				0	45.00 45.00	0	45.00 45.00



DETAIL

PERMITS ISSUED ANALYSIS

JANUARY 2025

DEPARTMENT: COMMUNITY DEVELOPMEN PROJECT : STORAGE CONTAINER

APPLICATION REF	EST COST	LOCATION OWNER			PARCEL CODE			
65895	0	1180 MILL SUSAN YAT	CREEK LANE		19-32-177-018			
					PERMITS 01/01/25	- 01/31/25	PERMITS YEAR	TO DATE
PERMIT NUMBER	TYPE	STATUS	EST COST ISSUED	EXPIRES	EST VALUE	FEES	EST VALUE	FEES
A20223701 DESC OF WORK: POD IN DRIVEWAY	TMP STRUC	T ISSUED	0 01/21/25	5 03/21/25	0	75.00	0	75.00
	N YATES GUZII N YATES GUZII REY JASCOR							
APPLICATION TOTALS PROJECT TOTALS					0	75.00 75.00	0	75.00 75.00



DETAIL

PERMITS ISSUED ANALYSIS

JANUARY 2025

DEPARTMENT: COMMUNITY DEVELOPMEN PROJECT : ROOF

APPLICATION REF	EST COST	LOCATION OWNER				PARCEL CODE			
65646	16,658	1300 MEGH	AN AVENUE			03-03-230-018			
		REESE, TH	IOMAS W & LI	SA J					
						PERMITS 01/01/25	- 01/31/25	PERMITS YEAR	TO DATE
PERMIT NUMBER	TYPE	STATUS	EST COST I	SSUED	EXPIRES	EST VALUE	FEES	EST VALUE	FEES
						<u>^</u>		0	45 00
BR20223646	ROOF	ISSUED	16,658 0	1/09/25	07/08/25	0	45.00	0	45.00
DESC OF WORK:			,	1/09/25	07/08/25	0	45.00	0	45.00
			,	1/09/25	07/08/25	0	45.00	U	45.00

- PARTIES INVOLVED:
- GEN CONTRA STRATFORD CONSTRUCTION INC
- PROPOWNER REESE, THIOMAS W & LISA J
- STRATFORD CONSTRUCTION INC ROOFING

ΔΡΡΙ	ICATION	TOTAL S

APPLICATION TOTALS			45.00	45.00
65939	9,000	71 NORTH RIVER ROAD	19-34-131-017	
		JASON BROOKS		

DEDMIT NUMBED	TVDE	CTATUC		PERMITS 01/01/25		PERMITS YEAR	-
PERMIT NUMBER BR20223741	TYPE ROOF	STATUS ISSUED	EST COST ISSUED EXPIRES 9,000 01/31/25 07/30/25	EST VALUE 0	FEES 45.00	EST VALUE 0	FEES 45.00
DESC OF WORK: REPLACE ROOF-LI	IKE FOR LIKE						
APPLICATION TOTALS PROJECT TOTALS				0	45.00 90.00	0	45.00 90.00




DETAIL

PERMITS ISSUED ANALYSIS

JANUARY 2025

DEPARTMENT: COMMUNITY DEVELOPMEN PROJECT : SIDING

APPLICATION REF	EST COST	LOCATION OWNER			PARCEL CODE			
65915	12,864		DRIVE SOUTH		19-29-402-010			
		RUMA MAJU	MDER					
					PERMITS 01/01/25	- 01/31/25	PERMITS YEAR	TO DATE
PERMIT NUMBER	TYPE	STATUS	EST COST ISSUED E	EXPIRES	EST VALUE	FEES	EST VALUE	FEES
BR20223706	SIDING	ISSUED	12,864 01/22/25 0	7/21/25	0	45.00	0	45.00
DESC OF WORK:								
REPLACE SIDING	ON REAR OF H	HOUSE ONLY,	HOUSE WRAP					
FAN FOLD INSULA	TION AND VIN	NYL SIDING						
PARTIES INVOLVED:								
GEN CONTRA ROBI		. STANLEY R	OOFING CO					
PROPOWNER RUMA	MAJUMDER							
APPLICATION TOTALS						45.00		45.00
PROJECT TOTALS					0	45.00	0	45.00



DETAIL

PERMITS ISSUED ANALYSIS

JANUARY 2025

DEPARTMENT: COMMUNITY DEVELOPMEN PROJECT : DOORS

APPLICATION REF	EST COST	LOCATION OWNER		PARCEL CODE				
65936	5,141	7 KENSING WAY KENNE	TON COURT TH E	03-05-278-001				
	TYPE	CTATUC		PERMITS 01/01/25		PERMITS YEAR		
PERMIT NUMBER BR20223735 DESC OF WORK: REMOVE AND REPI	TYPE DOOR LACE 1 FRONT	STATUS ISSUED DOOR, SAME	EST COST ISSUED EXPIRES 5,141 01/30/25 07/29/25 FOR SAME	EST VALUE 0	FEES 45.00	EST VALUE 0	FEES 45.00	
PARTIES INVOLVED GEN CONTRA HOMI PROPOWNER WAY								
APPLICATION TOTALS PROJECT TOTALS				0	45.00 45.00	0	45.00 45.00	



DETAIL

PERMITS ISSUED ANALYSIS

JANUARY 2025

DEPARTMENT: COMMUNITY DEVELOPMEN PROJECT : WINDOWS

PROJECT . WINDOWS							DETAIL
APPLICATION REF	EST COST	LOCATION OWNER		PARCEL CODE			
65739	47,187	19 SHADE	TREE COURT	03-08-102-011	1		
		BALE MICH					
				PERMITS 01/01/25	5 _ 01/21/25	PERMITS YEA	
PERMIT NUMBER	TYPE	STATUS	EST COST ISSUED EXPIR		FEES	EST VALUE	FEES
BR20223613	WINDOWS	ISSUED	47,187 01/06/25 07/05		160.00	0	160.00
DESC OF WORK:							
REPLACE 15 WINDO	WS AND ONE	PATIO DOOR	-NU SIZE CHANGE				
PARTIES INVOLVED: GEN CONTRA RENEW PROPOWNER BALE		SON					
APPLICATION TOTALS					160.00		160.00
65770	1.000	9 NORTH H	JBBARD STREET	19-34-203-011			100100
	_,	CONSTANCE			_		
				PERMITS 01/01/25		PERMITS YEA	
PERMIT NUMBER	TYPE	STATUS	EST COST ISSUED EXPIR		FEES	EST VALUE	FEES
BR20223605	WINDOWS	ISSUED	1,000 01/02/25 07/01		120.00	0	120.00
DESC OF WORK:		6 A.M.F.					
REPLACE 6 WINDOW	S SAME FOR	SAME					
PARTIES INVOLVED: GEN CONTRA CONST PROPOWNER CONST							
APPLICATION TOTALS					120.00		120.00
65785	23.974	350 COUNT	RY LANF	19-28-377-052			120100
	20,01		E A SCHNEIDER	20 20 51. 001	-		
				PERMITS 01/01/25		PERMITS YEA	
PERMIT NUMBER	ТҮРЕ	STATUS	EST COST ISSUED EXPIR		FEES	EST VALUE	FEES
BR20223612	WINDOWS	ISSUED	23,974 01/06/25 07/05		110.00	0	110.00
DESC OF WORK:		DIFICATION	_				
REPLACING 11 WIN	DOWS, NO MC	DIFICATION	5				
PARTIES INVOLVED: GEN CONTRA RENEW PROPOWNER RILEY							
APPLICATION TOTALS					110.00		110.00
65848	2 714	534 SKYLI	NE DRTVE	19-33-226-002			110.00
			ARY G SHEILA				
PERMIT NUMBER	ТҮРЕ	STATUS	EST COST ISSUED EXPIR	PERMITS 01/01/25 ES EST VALUE	5 - 01/31/25 FEES	PERMITS YEA EST VALUE	R TO DATE FEES
BR20223668	WINDOWS	ISSUED	2,714 01/14/25 07/13		45.00	0	45.00
			· · · · ·				




PERMITS ISSUED ANALYSIS

DESC OF WORK:

REPLACE 1 WINDOW, SIZE FOR SIZE

REPLACE I WINDOW	, SIZE FUR SI	LZE					
DEPARTMENT: COMMUNIT	Y DEVELOPMEN		JANUARY 2025				
PROJECT : WINDOWS							DETAIL
APPLICATION REF	EST COST L	LOCATION DWNER		PARCEL CODE			
PARTIES INVOLVED: GEN CONTRA RENEW PROPOWNER SCHOO	AL BY ANDERSC	ON					
APPLICATION TOTALS					45.00		45.00
65867			MITE PARKWAY	19-35-429-020			
	Ņ	MICHAEL F	ORNACIARI				
PERMIT NUMBER	ТҮРЕ	STATUS	EST COST ISSUED EXPIRES	PERMITS 01/01/25 EST VALUE	- 01/31/25 FEES	PERMITS YEA EST VALUE	R TO DATE FEES
BR20223614	WINDOWS	ISSUED	19,878 01/06/25 07/05/25	0	180.00	0	180.00
DESC OF WORK: REMOVE AND REPLA CHANGES PARTIES INVOLVED: GEN CONTRA WINDC PROPOWNER MICHA	W NATION		OR LIKE, NO STRUCTURAL				
APPLICATION TOTALS					180.00		180.00
65869		533 SURRE		19-33-152-003			
	k	KURT J BE	YER				
				PERMITS 01/01/25	- 01/31/25	PERMITS YEA	R TO DATE
PERMIT NUMBER BR20223638	TYPE WINDOWS	STATUS ISSUED	EST COST ISSUED EXPIRES 16,602 01/08/25 07/07/25	EST VALUE	FEES 130.00	EST VALUE	FEES 130.00
DESC OF WORK:				Ū	190.00	0	150.00
REMOVE AND REPLA	CE 13 WINDOWS	S, LIKE F	OR LIKE				
PARTIES INVOLVED: GEN CONTRA INSTA PROPOWNER KURT		LC					
APPLICATION TOTALS					130.00		130.00
65870			TIC DRIVE	19-32-255-006			
	5	SINGH, BH	OPAL				
				PERMITS 01/01/25		PERMITS YEA	
PERMIT NUMBER BR20223608	TYPE WINDOWS	STATUS ISSUED	EST COST ISSUED EXPIRES 32.924 01/03/25 07/02/25	EST VALUE	FEES 260.00	EST VALUE	FEES 260.00
DESC OF WORK: REMOVE AND REPLA			- , , - , - , - , - , -	° °	200100	C C	200100
PARTIES INVOLVED: GEN CONTRA POWER PROPOWNER SINGH		ING GROU	P LLC				



APPLICATION TOTALS		010	260.00	260.00			
DEPARTMENT: COMMUNI PROJECT : WINDOWS		EN	JANUARY 2025				DETAIL
APPLICATION REF	EST COST	LOCATION OWNER		PARCEL COL	DE		
65890	6,000	-		18-25-379-	-017		
PERMIT NUMBER	ТҮРЕ	STATUS	EST COST ISSUED EXPIRES	PERMITS 01/01 EST VALUE	L/25 - 01/31/25 FEES	PERMITS YEA EST VALUE	R TO DATE FEES
BR20223671 DESC OF WORK:	WINDOWS	ISSUED	6,000 01/15/25 07/14/25		45.00	0	45.00
PARTIES INVOLVED: GEN CONTRA FELD PROPOWNER JULI	CO FACTORY D	DIRECT LLC			45.00		45.00
55894	1,710	450 ALPIN SHYAM P S		18-25-401-			
PERMIT NUMBER	ТҮРЕ	STATUS	EST COST ISSUED EXPIRES	PERMITS 01/01 EST VALUE	L/25 - 01/31/25 FEES	PERMITS YEA EST VALUE	R TO DATE FEES
R20223690 DESC OF WORK: REMOVE AND REPL	WINDOWS	ISSUED	1,710 01/16/25 07/15/25		45.00	0	45.00
PARTIES INVOLVED: GEN CONTRA HOME PROPOWNER SHYA							
APPLICATION TOTALS PROJECT TOTALS				0	45.00 1,095.00	0	45.00 1,095.00



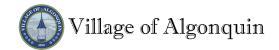
DETAIL

PERMITS ISSUED ANALYSIS


JANUARY 2025

DEPARTMENT: COMMUNITY DEVELOPMEN PROJECT : REMODEL/ REPAIR RESIDENTIAL

i kenobee,								BEIME
APPLICATION REF	EST COST	LOCATION OWNER			PARCEL CODE			
65470	450	530 OLD 0/			19-34-227-012	1		
		KIAN GOOD	AKZI					
PERMIT NUMBER	TYPE	STATUS	EST COST ISSUED	EXPIRES	PERMITS 01/01/2 EST VALUE	5 - 01/31/25 FEES	PERMITS YEA	AR TO DATE FEES
B20223654 OR20223670	RMDL RPR CO RES	R COMPLT COMPLT	450 01/09/25 450 01/10/25	01/09/26	0 0	770.00 .00	0 0	770.00 .00
DESC OF WORK: INSTALL LED MIRR INSALL NEW SINK PARTIES INVOLVED: GEN CONTRA KIAN PROPOWNER KIAN	AND FOOD DI GOODARZI	W/ SOME ELI SPOSER W/ S	ECTRIC WORK SOME PLUMBING					
APPLICATION TOTALS						770.00		770.00
65666	16,500	1226 PIONI WROGA ROB			19-27-281-01	7		
		WROOA ROBI			DEDMITE 01/01/2			
PERMIT NUMBER	TYPE	STATUS	EST COST ISSUED		PERMITS 01/01/2 EST VALUE	FEES	PERMITS YEA	FEES
B20223734 DESC OF WORK: REPAIR GARAGE AN	RMDL RPR D STAIRS	R ISSUED	0 01/29/25	01/29/26	0	169.00	0	169.00
PARTIES INVOLVED: GEN CONTRA LITTL PROPOWNER WROGA		RUCTION LLO	c					
APPLICATION TOTALS						169.00		169.00
65747	34,752	11 WALBRI			18-25-326-012	2		
					PERMITS 01/01/2		PERMITS YEA	
PERMIT NUMBER B20223710	TYPE RMDL RPR	STATUS R ISSUED	EST COST ISSUED 34,752 01/23/25		EST VALUE	FEES 561.00	EST VALUE	FEES 561.00
DESC OF WORK: BASEMENT INTERIO			, , , , ,	,,				
PROPOWNER SAMUE	X HOME SOLU ND SERVICE L FOX	CENTER	G SERVICES LLC					
APPLICATION TOTALS						561.00		561.00
65776	38,000	ANDREWS,			19-29-430-004	4		
		, , , , , , , , , , , , , , , , , , , ,						



PERMIT NUMBER	ТҮРЕ	STATUS	EST COST		XPIRES	PERMITS 01/01/25 EST VALUE	- 01/31/25 FEES	PERMITS YEA EST VALUE	AR TO DATE FEES
DEPARTMENT: COMMUNITY PROJECT : REMODEL/				JANUA	NRY 2025				DETAIL
APPLICATION REF	EST COST	LOCATION				PARCEL CODE			
B20223624 DESC OF WORK: MASTER BATHROOM F	RMDL RPR	OWNER R ISSUED	38,000	01/02/25 0	01/02/26	0	335.00	0	335.00
PARTIES INVOLVED: ELECTRCIAN ALTERE GEN CONTRA INCREL PROPOWNER ANDREV PLUMBING BESTLE	IBLE BUILD	ERS INC							
APPLICATION TOTALS							335.00		335.00
65837	40,500		ERDALE LANE UL AND JESS			03-05-128-011			
		DRAII05 TA	OE AND JESS	104			01/01/05		
PERMIT NUMBER	ТҮРЕ	STATUS	EST COST		XPIRES	PERMITS 01/01/25 EST VALUE	FEES	PERMITS YEA	FEES
B20223607 DESC OF WORK: COMPLETE MASTER E	RMDL RPR BATHROOM RE		40,500	01/02/25 0	01/02/26	0	525.49	0	525.49
PARTIES INVOLVED: ELECTRCIAN T&R CC GEN CONTRA SCHAFE PROPOWNER DRAHOS PLUMBING YETTI	R BROTHERS	REMODELIN	G INC						
APPLICATION TOTALS							525.49		525.49
65871	12,000	327 CIRCL	E DRIVE AUXER MOYTA	7		19-33-226-001			
		MOTTA, J	AUXER MUTTA	J			04 (04 (05		
PERMIT NUMBER	ТҮРЕ	STATUS	EST COST	ISSUED E	XPIRES	PERMITS 01/01/25 EST VALUE	- 01/31/25 FEES	PERMITS YEA	AR TO DATE FEES
B20223702 DESC OF WORK: BATHROOM REMODEL	RMDL RPR		,	01/21/25 0	01/21/26	0	180.00	0	180.00
PARTIES INVOLVED: ELECTRCIAN VOLTAC GEN CONTRA SCHAFE PROPOWNER MOYTA, PLUMBING LEVELE	R BROTHERS	IOYTA J	G INC						
APPLICATION TOTALS							180.00		180.00
65904	0	808 OCEOL				19-34-357-004			



PERMITS 01/01/25 - 01/31	/25 PERM	ITS YEAR TO	DATE					
PERMIT NUMBER	TYPE	STATUS	EST COST ISSUED	EXPIRES	EST VALUE	FEES	EST VALUE	FEES
			AL	NUARY 2025				
DEPARTMENT: COMMUNIT								S = T + T +
PROJECT : REMODEL/	' REPAIR RES	IDENTIAL						DETAIL
APPLICATION REF	EST COST	LOCATION			PARCEL CODE			
		OWNER						
320223689	RMDL RPR	R ISSUED	0 01/16/25	5 01/16/26	0	90.00	0	90.00
DESC OF WORK:								
	OD STOVE RE	MOVAL. REPA	AIRS TO STRUCTURES	AS				
RESULT.								
PARTIES INVOLVED:								
GEN CONTRA PGC C								
	DAVIS							
						90,00		90.00

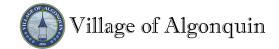


PERMITS ISSUED ANALYSIS

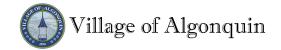
JANUARY 2025

DEPARTMENT: COMMUNITY DEVELOPMEN PROJECT : REMODEL/ REPAIR COMMERCIAL

PROJECT : REMODEL	/ REPAIR COM						DETAIL
APPLICATION REF	EST COST	LOCATION OWNER		PARCEL CODE			
53267	165,000	501 EAST ZURICH PA	ALGONQUIN ROAD RTNERS	19-34-252-008			
PERMIT NUMBER	ТҮРЕ	STATUS	EST COST ISSUED EXPIRES	PERMITS 01/01/25 EST VALUE	- 01/31/25 FEES	PERMITS YEA EST VALUE	AR TO DATE FEES
т20223681	TEMP CO	ISSUED	165,000 01/16/25 04/16/25	0	100.00	0	100.00
DESC OF WORK: RENOVATE SPACE	INTO DOS BRO	S FRESH ME	XICAN GRILL RESTURANT				
PROPOWNER ZUR PLUMBING KOD PLUMBING BT4	E VOLT ELECTR	INC					
PPLICATION TOTALS					100.00		100.00
4677	50,000		H RANDALL ROAD	03-08-103-003			
		MICROMONT	HOLDINGS 8				
PERMIT NUMBER	ТҮРЕ	STATUS	EST COST ISSUED EXPIRES	PERMITS 01/01/25 EST VALUE	- 01/31/25 FEES	PERMITS YEA	AR TO DATE FEES
R20223659	CO RES	COMPLT	50,000 01/13/25	0	100.00	0	100.00
	GROUND PLUMBI	NG, MINOR C	E AND REAR CORRIDOR ELEC - COREY'S BAGELS				
PPLICATION TOTALS					100.00		100.00
4844	1,000,000	1944 SOUT SUSAN MAN	H RANDALL ROAD N	03-06-226-006			
PERMIT NUMBER	ТҮРЕ	STATUS	EST COST ISSUED EXPIRES	PERMITS 01/01/25 EST VALUE	FEES	PERMITS YEA EST VALUE	FEES
EXISTING RETAIL PARTIES INVOLVED	_ TENANT SPAC	E INCLUDIN	1,000,000 01/16/25 ORD IMPROVEMENTS TO G-SEE TEXT	0	100.00	0	100.00
ARCHITECT ETH ELECTRCIAN NDP GEN CONTRA MID PROPOWNER SUSA	ELECTRIC INC		ERS				



APPLICATION TOTALS			100.00	UARY 2025	100.00				
DEPARTMENT: COMMUNIT PROJECT : REMODEL/			JAN	WART 2023					DETAIL
APPLICATION REF	EST COST	LOCATION OWNER			PA	ARCEL CODE			
65295	150,000		RANDALL ROAD OGE		03	8-06-226-006			
PERMIT NUMBER	ТҮРЕ	STATUS	EST COST ISSUED	EXPIRES		TS 01/01/25 VALUE	FEES	PERMITS Y EST VALUE	EAR TO DATE FEES
PROPOWNER SHERRY	DOLELEC D BOTTOM IN	O ISSUED STALLATION INC	150,000 01/06/25 150,000 01/06/25		15	50,000 0	7,270.00 85.00	150,000 0	7,270.00 85.00
APPLICATION TOTALS							7,355.00		7,355.00
65617	900	1505 SOUTH ALAN SHER	RANDALL ROAD		19	9-32-351-025			
					PERMI	ITS 01/01/25	- 01/31/25	PERMITS Y	EAR TO DATE
PERMIT NUMBER B20223723 DESC OF WORK: INSTALL NEW 20 FT	TYPE REMODEL C F WIDE AND		EST COST ISSUED 900 01/27/25 ALL; NO ELECTRIC	EXPIRES 5 01/27/26		VALUE 900	FEES 185.00	EST VALUE 900	FEES 185.00
	SHER	T GROUP INC T GROUP INC							
APPLICATION TOTALS	1 1 0 0 0					22.254.004	185.00		185.00
65793	14,000		RANDALL ROAD	_C	19	9-32-351-024			
PERMIT NUMBER OR20223680 DESC OF WORK: REMOVE 3 FLOATING	TYPE CO RES G WALLS. IN	STATUS COMPLT STALL 6 OUT	EST COST ISSUED 14,000 01/16/25	ISTAL		TS 01/01/25 VALUE 0	- 01/31/25 FEES .00	PERMITS Y EST VALUE 0	EAR TO DATE FEES .00
VINYL PLANK,CAB. PARTIES INVOLVED: GEN CONTRA J&J'S PROPOWNER BRIARV	, PAINTING- REMODELING	NOT REMOVIN & DECOR IN	G WATER METER-PAYN C	10RE					



APPLICATION TOTALS			.00	ANUARY 2025	.00			
DEPARTMENT: COMMUNIT PROJECT : REMODEL/	Y DEVELOPME REPAIR COM		J <i>F</i>	ANUARY 2025				DETAIL
APPLICATION REF	EST COST	LOCATION OWNER			PARCEL CC	DE		
65826	200,000	2204 LAKE	COOK ROAD		19-35-477	-056		
	,	ALGONQUIN	COUNTY LINE LLC					
					PERMITS 01/0	1/25 - 01/31/25	PERMITS YEA	R TO DATE
PERMIT NUMBER	TYPE	STATUS	EST COST ISSUED	EXPIRES	EST VALUE	FEES	EST VALUE	FEES
от20223747	TEMP CO	ISSUED	200,000 01/30/2	25 04/30/25	0	100.00	0	100.00
DESC OF WORK:								
			PACE-PHYSICAL THEF	RAPY				
NO CHANGE IN WAT	ER METER***	2204-2210	_AKE COOK RD					
PARTIES INVOLVED:		-						
ELECTRCIAN SPECI								
GEN CONTRA L & L								
	IQUIN COUNTY SERVICE	LINE LLC						
APPLICATION TOTALS						100.00		100.00
PROJECT TOTALS					150,900	7,940.00	150,900	7,940.00



DETAIL

PERMITS ISSUED ANALYSIS

JANUARY 2025

DEPARTMENT: COMMUNITY DEVELOPMEN PROJECT : ELECTRIC

APPLICATION REF	EST COST LOCATION OWNER		PARCEL CODE			
65872	950 3 CARDIF	- COURT	19-29-376-012			
	ALYNE HOW	VARD D				
			PERMITS 01/01/25		PERMITS YEAR	
PERMIT NUMBER	TYPE STATUS	EST COST ISSUED EXPIRES	EST VALUE	FEES	EST VALUE	FEES
E20223642	ELEC BASIC ISSUED	950 01/08/25 07/07/25	0	45.00	0	45.00
DESC OF WORK:	EN 3 EV CHARGER ON OR	POSITE WALL. USING SAME				
	GERS WILL AUTO SHARE (
PARTIES INVOLVED:						
ELECTRCIAN REIN	N ELECTRIC INC					
GEN CONTRA REIN						
PROPOWNER ALYN	NE HOWARD D					
				45 00		45.00
APPLICATION TOTALS	1 000 115 0000		10 24 107 004	45.00		45.00
65873		I MAIN STREET GUTIERREZ	19-34-107-004			
	GABRIELE	GUTTERREZ				
			PERMITS 01/01/25	- 01/31/25	PERMITS YEAR	TO DATE
PERMIT NUMBER	TYPE STATUS	EST COST ISSUED EXPIRES	EST VALUE	FEES	EST VALUE	FEES
E20223616	ELEC BASIC ISSUED	1,000 01/06/25 07/05/25	0	85.00	0	85.00
DESC OF WORK:						
	ING FOR THE STORE ARE	A AND FIXING LIGHTING				
FIXTURES IN MID						
PARTIES INVOLVED:						
	TAL ELECTRIC COMPANY					
PROPOWNER GAB						
APPLICATION TOTALS			0	85.00 130.00	0	85.00 130.00



DETAIL

PERMITS ISSUED ANALYSIS

JANUARY 2025

DEPARTMENT: COMMUNITY DEVELOPMEN PROJECT : ELECTRIC GENERATOR

APPLICATION REF	EST COST	LOCATION OWNER		PARCEL CODE				
65832	14,390	790 CIRCL RAIMONDI,	E DRIVE DONALD MIRIAM	19-33-279-007				
PERMIT NUMBER EG20223634 DESC OF WORK:		STATUS ISSUED	EST COST ISSUED EXPIRES 14,390 01/06/25 07/05/25	PERMITS 01/01/25 EST VALUE 0	- 01/31/25 FEES 145.00	PERMITS YEAR EST VALUE 0	TO DATE FEES 145.00	
INSTALL NEW 14KW GENERATOR PARTIES INVOLVED: ELECTRCIAN TSWT ACQUISITION INC GEN CONTRA TSWT ACQUISITION INC PROPOWNER RAIMONDI, DONALD MIRIAM								
APPLICATION TOTALS PROJECT TOTALS				0	145.00 145.00	0	145.00 145.00	



DETAIL

PERMITS ISSUED ANALYSIS

JANUARY 2025

DEPARTMENT: COMMUNITY DEVELOPMEN PROJECT : SOLAR PANEL

TROJECT : SOEAR TA							DETAIL
APPLICATION REF	EST COST	LOCATION OWNER		PARCEL CODE			
65882	6,090	1009 DR.	JOHN BURKEY DRIVE	18-36-380-00	5		
		MAXIM BUZ	INSKY				
				PERMITS 01/01/2	5 - 01/31/25	PERMITS YEA	R TO DATE
PERMIT NUMBER	TYPE	STATUS	EST COST ISSUED EXPIRE		FEES	EST VALUE	FEES
E20223653 DESC OF WORK:	SOLAR PNL	ISSUED	6,090 01/09/25 07/08/	25 0	100.00	0	100.00
	R PANEL INST	ALLATION O	N ROOF-15 PANELS				
PARTIES INVOLVED: ELECTRCIAN BRS GEN CONTRA BRS PROPOWNER MAXI	FIELD OPS, L						
APPLICATION TOTALS					100.00		100.00
65916	18,525	1 COMPTON		03-02-128-02	6		
		FAHMY, IH	AB W				
				PERMITS 01/01/2		PERMITS YEA	
PERMIT NUMBER E20223714	TYPE SOLAR PNL	STATUS	EST COST ISSUED EXPIRE 18,525 01/24/25 07/23/		FEES 100.00	EST VALUE	FEES 100.00
DESC OF WORK: INSTALLATION OF BATTERY STORAGE PARTIES INVOLVED: ELECTRCIAN SUNR GEN CONTRA SUNR PROPOWNER FAHM	SYSTEM UN INSTALLAT UN INSTALLAT	ION SERVIC	ES				
APPLICATION TOTALS					100.00		100.00
65917	62,058		HILL COURT	18-36-126-00	7		
		SPENCE, J	AMES W/SUSAN A				
				PERMITS 01/01/2		PERMITS YEA	
PERMIT NUMBER E20223737	TYPE SOLAR PNL	STATUS TSSUED	EST COST ISSUED EXPIRE 62,058 01/30/25 07/29/		FEES 100.00	EST VALUE	FEES 100.00
DESC OF WORK:			BATTERY, FIXED MOUNTS			· ·	
PARTIES INVOLVED: ELECTRCIAN CANN GEN CONTRA CANN PROPOWNER SPEN	ON SOLAR	SUSAN A					
APPLICATION TOTALS					100.00		100.00
PROJECT TOTALS				0	300.00	0	300.00



DETAIL

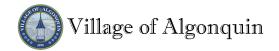
PERMITS ISSUED ANALYSIS

JANUARY 2025

DEPARTMENT: COMMUNITY DEVELOPMEN PROJECT : FIRE SPRINKLER

APPLICATION REF	EST COST	LOCATION OWNER			PARCEL CODE			
65494	8,000		ALGONQUIN ROAD		19-30-426-020			
		SAHARA HOL	DINGS LLC					
PERMIT NUMBER FS20223697 DESC OF WORK: ADD/RELOCATE FIR TENANT LAYOUT PARTIES INVOLVED:	TYPE FIRESPRIN E SPRINKLER		EST COST ISSUED 8,000 01/21/25 CCOMODATE NEW	EXPIRES 01/21/26	PERMITS 01/01/25 - EST VALUE 0	- 01/31/25 FEES 85.00	PERMITS YEAR EST VALUE 0	E TO DATE FEES 85.00
FIRE PROTE JBC F PROPOWNER SAHAR TENANT SUBUR	A HOLDINGS	LLC	ENTER - ALGON					
APPLICATION TOTALS						85.00		85.00
65627	30,000	501 EAST A	LGONQUIN ROAD		19-34-252-008			
		ZUKICH PAK	INERS			04 (04 (05		
PERMIT NUMBER FS20223688 DESC OF WORK:	TYPE FIRESPRIN		EST COST ISSUED 0 01/16/25	EXPIRES 01/16/26	PERMITS 01/01/25 - EST VALUE 0	- 01/31/25 FEES 85.00	PERMITS YEAR EST VALUE 0	TO DATE FEES 85.00
INSTALL NEW FIRE DOS BROS PARTIES INVOLVED: FIRE PROTE USMAN GEN CONTRA USMAN PROPOWNER ZURIC	BUILDERS BUILDERS	SYSTEM						
APPLICATION TOTALS						85.00		85.00
65847	2,300		RANDALL ROAD CENTER LLC		03-08-103-003			
PERMIT NUMBER FS20223606 DESC OF WORK: ADD DRY SPRINKLE CORYS BAGELS*** PARTIES INVOLVED: FIRE PROTE FIRE	SEE TEXT	IN FREEZER	EST COST ISSUED 2,300 01/02/25	EXPIRES 01/02/26	PERMITS 01/01/25 - EST VALUE 0	- 01/31/25 FEES .00	PERMITS YEAR EST VALUE 0	to date Fees .00
GEN CONTRA CBOA PROPOWNER BROAD	SMORE CENTE	R LLC						
APPLICATION TOTALS		4 7 9 9				.00		. 00
65879	8,354		RANDALL ROAD	RS TNC	03-05-151-005			

KENSINGTON DEVELOPMENT PARTNERS INC



PERMITS 01/01/25 - 01		DATE				
PERMITS 01/01/25 - 01 PERMIT NUMBER	TYPE STATUS	EST COST ISSUED EXPIRES	EST VALUE	FEES	EST VALUE	FEES
DEPARTMENT: COMMUN PROJECT : FIRE S	NITY DEVELOPMEN SPRINKLER	JANUARY 2025				DETAIL
APPLICATION REF	EST COST LOCATION OWNER		PARCEL CODE			
FS20223644 DESC OF WORK: RELOCATING SPR	FIRESPRINK ISSUED	8,354 01/09/25 01/09/26 D CEILING LAYOUT	0	85.00	0	85.00
GEN CONTRA ABS	D: SOLUTE FIRE PROTECTION SOLUTE FIRE PROTECTION NSINGTON DEVELOPMENT PAR	TNERS INC				
APPLICATION TOTALS	5			85.00		85.00
65900	2,500 2204 LAKE ALGONQUIN	COOK ROAD COUNTY LINE LLC	19-35-477-056	5		
PERMIT NUMBER	TYPE STATUS	EST COST ISSUED EXPIRES	PERMITS 01/01/25 EST VALUE	5 - 01/31/25 FEES	PERMITS YEAR EST VALUE	R TO DATE FEES
FOR LOCATIONS PARTIES INVOLVED FIRE PROTE AUT GEN CONTRA AUT	FIRESPRINK ISSUED HEADS FOR BUILDOUT 2204-2210 LAKE COOK RD): FOMATIC FIRE SYSTEMS INC FOMATIC FIRE SYSTEMS INC GONQUIN COUNTY LINE LLC	2,500 01/21/25 01/21/26	0	85.00	0	85.00
APPLICATION TOTALS PROJECT TOTALS	5		0	85.00 340.00	0	85.00 340.00




DETAIL

PERMITS ISSUED ANALYSIS


JANUARY 2025

DEPARTMENT: COMMUNITY DEVELOPMEN PROJECT : FIRE ALARM

APPLICATION REF	EST COST	LOCATION OWNER		PARCEL CODE			
65683	20,000		ALGONQUIN ROAD DINGS LLC	19-30-426-020			
PERMIT NUMBER FA20223699 DESC OF WORK: INSTALLATION OF	TYPE FIRE ALARM NEW FIRE ALA		EST COST ISSUED EXPIRE 20,000 01/21/25 01/21/2 JLLY SPRINKLERED BUILD.		- 01/31/25 FEES 85.00	PERMITS YEAR EST VALUE 0	TO DATE FEES 85.00
PARTIES INVOLVED: FIRE PROTE ALI H FIRE PROTE AMER GEN CONTRA AMER PROPOWNER SAHAI TENANT SUBU	ICAN LOW VOLT ICAN LOW VOLT RA HOLDINGS L	AGE SOLUTI LC					
APPLICATION TOTALS					85.00		85.00
65749		2511 COUNT TUCKER DEV	Y LINE ROAD	03-06-206-002			
				PERMITS 01/01/25	01/21/25	PERMITS YEAR	
PERMIT NUMBER E20223611 DESC OF WORK: INSTALLATION OF	TYPE ELEC BASIC AES FIRE RAD		EST COST ISSUED EXPIRE: 600 01/02/25 07/01/2 RE MONITORING	S EST VALUE	FEES .00	EST VALUE 0	FEES .00
PARTIES INVOLVED: ELECTRCIAN ALARM PROPOWNER TUCK			2				
APPLICATION TOTALS					.00		.00
65751			Y LINE ROAD	03-06-206-001			
PERMIT NUMBER FA20223610 DESC OF WORK: INSTALLATION OF	TYPE FIRE ALARM AES FIRE RAD		EST COST ISSUED EXPIRE 600 01/02/25 01/02/2 RE MONITORING		- 01/31/25 FEES .00	PERMITS YEAR EST VALUE 0	TO DATE FEES .00
PARTIES INVOLVED: FIRE PROTE ALARM PROPOWNER WESTV			2				
APPLICATION TOTALS					.00		.00
65833			Y LINE ROAD SVGS BANK TR 11 5374	19-32-351-021			



PERMITS ISSUE		DATE				
PERMIT NUMBER	TYPE STATUS	EST COST ISSUED EXPIRES JANUARY 2025	EST VALUE	FEES	EST VALUE	FEES
DEPARTMENT: COMMUNIT PROJECT : FIRE ALA		JANUART 2023				DETAIL
APPLICATION REF	EST COST LOCATION OWNER		PARCEL CODE			
FOR TENANT REMOD PARTIES INVOLVED: FIRE PROTE SUPER	FIRE ALARM COMPLT IG MOUNT HORN STROBES,		0	. 00	0	. 00
APPLICATION TOTALS 65856	7,500 1721 SOUT KENSINGTO	H RANDALL ROAD N DEVELOPMENT PARTNERS INC	03-05-151-005	.00		.00
PERMIT NUMBER FA20223632 DESC OF WORK: NEW FIRE ALARM I	TYPE STATUS FIRE ALARM ISSUED NSTALL - CHIPOTLE BUI	EST COST ISSUED EXPIRES 7,500 01/06/25 01/06/26 LD OUT	PERMITS 01/01/25 EST VALUE 0	- 01/31/25 FEES 85.00	PERMITS YEAF EST VALUE 0	TO DATE FEES 85.00
	MIZED PROTECTION SERV NGTON DEVELOPMENT PAR					
APPLICATION TOTALS 65907		RANDALL ROAD T MARKETING SERVICES	19-29-301-019	85.00		85.00
121-123 S RANDAL PARTIES INVOLVED: FIRE PROTE NITEC GEN CONTRA NITEC	TYPE STATUS FIRE ALARM ISSUED ALARM FOR NEW TENANA L RD H FIRE AND SECURITY I H FIRE AND SECURITY I EMENT MARKETING SERVI	NDUSTRIES INC NDUSTRIES INC	PERMITS 01/01/25 EST VALUE 0	- 01/31/25 FEES 85.00	PERMITS YEAF EST VALUE 0	R TO DATE FEES 85.00
APPLICATION TOTALS PROJECT TOTALS			0	85.00 255.00	0	85.00 255.00




DETAIL

PERMITS ISSUED ANALYSIS

JANUARY 2025

DEPARTMENT:	COMMUNITY	DEVELOPMEN
PROJECT :	HVAC	

APPLICATION REF	EST COST LOCATION OWNER	N		PARCEL CODE			
65816	8,620 4280 WHI GRAETZ,	ITEHALL LANE DENNIS M JOYCE M TR		18-25-351-095			
PERMIT NUMBER	TYPE STATUS	EST COST ISSUED	EXPIRES	PERMITS 01/01/25 EST VALUE	- 01/31/25 FEES	PERMITS YEA EST VALUE	R TO DATE FEES
M20223609 DESC OF WORK: REPLACEMENT OF F	HVACREPLAC ISSUED	8,620 01/03/25		0	45.00	0	45.00
	RY HEATING AND AIR Z, DENNIS M JOYCE M	TR					
APPLICATION TOTALS					45.00		45.00
65874	4,500 1670 PRI ANZAK TA			19-29-403-002			
				PERMITS 01/01/25	- 01/31/25	PERMITS YEA	R TO DATE
PERMIT NUMBER M20223655	TYPE STATUS HVACREPLAC ISSUED	EST COST ISSUED 4.500 01/10/25	EXPIRES	EST VALUE	FEES 45.00	EST VALUE	FEES 45.00
DESC OF WORK:	E WITH ENERGY EFFIC	, , . , . , .	, , , , , , , , , , , , , , , , , , , ,	Ŭ	19100	Ŭ	15100
PARTIES INVOLVED: GEN CONTRA AIR E PROPOWNER ANZAK	LUE HEATING AND COOL TAHIR	ING INC					
APPLICATION TOTALS					45.00		45.00
65880		LBROOK DRIVE		03-06-202-056			
	JEANETTI	L TOMASIK			01/01/05		
PERMIT NUMBER	TYPE STATUS	EST COST ISSUED		PERMITS 01/01/25 EST VALUE	FEES	PERMITS YEA	FEES
M20223650 M20223651	HVACREPLAC ISSUED HVACREPLAC ISSUED	12,149 01/09/25 12,149 01/09/25		0 0	45.00 45.00	0 0	45.00 45.00
DESC OF WORK: REPLACE FURNACE	AND AC						
PARTIES INVOLVED: GEN CONTRA ARS C PROPOWNER JEANE							
APPLICATION TOTALS					90.00		90.00
65893	16,500 1321 LEX MEGHAN N			19-33-152-014			
		··		PERMITS 01/01/25	- 01/31/25	PERMITS YEA	R TO DATE
PERMIT NUMBER	TYPE STATUS	EST COST ISSUED	EXPIRES	EST VALUE	FEES	EST VALUE	FEES



M20223669 HVACREPLAC ISS		0 45.00 JANUARY 2025	0	45.00			
DEPARTMENT: COMMUNITY DEVELOPM PROJECT : HVAC	/EN						DETAIL
APPLICATION REF EST COST	LOCATION OWNER		PARCEL	CODE			
DESC OF WORK: REPLACE FURNACE AND HEAT F CAPACITY AS THE EXISTING E PARTIES INVOLVED: GEN CONTRA COMPASS HEATING PROPOWNER MEGHAN MILLER	EQUIPMENT	IΕ					
APPLICATION TOTALS PROJECT TOTALS				0	45.00 225.00	0	45.00 225.00



DETAIL

PERMITS ISSUED ANALYSIS

JANUARY 2025

DEPARTMENT: COMMUNITY DEVELOPMEN PROJECT : KITCHEN HOOD DUCT COMMERCIAL

APPLICATION REF	EST COST	LOCATION OWNER			PARCEL CODE			
65706	4,800		H RANDALL ROAD		03-05-151-005			
		KENSINGTO	IN DEVELOPMENT PART	NERS INC				
					PERMITS 01/01/25		PERMITS YEAR	TO DATE
PERMIT NUMBER	TYPE	STATUS	EST COST ISSUED	EXPIRES	EST VALUE	FEES	EST VALUE	FEES
к20223725	KITCHEN	HO ISSUED	4,800 01/27/2	5 07/26/25	0	85.00	0	85.00
DESC OF WORK:								
INSTALLATION OF	ANSUL R-10	2 RESTAURAN	IT HOOD FIRE SUPPRE	SSION				
FIRST WATCH								
PARTIES INVOLVED:								
FIRE PROTE FOX	VALLEY FIRE	& SAFETY						
GEN CONTRA FOX	VALLEY FIRE	& SAFETY						
PROPOWNER KENS	SINGTON DEVE	LOPMENT PAR	TNERS INC					
APPLICATION TOTALS						85.00		85.00
PROJECT TOTALS					0	85.00	0	85.00



DETAIL

PERMITS ISSUED ANALYSIS

JANUARY 2025

DEPARTMENT: COMMUNITY DEVELOPMEN PROJECT : RADON SYSTEM

APPLICATION REF	EST COST	LOCATION OWNER		PARCEL CO	DDE		
65903	1,900	1415 SPRI DOMINIKA	NG HILL DRIVE DANIEL	03-04-102	1-045		
				PERMITS 01/0	01/25 - 01/31/25	PERMITS YEAR	TO DATE
PERMIT NUMBER	TYPE	STATUS	EST COST ISSUED EXP	IRES EST VALUE	FEES	EST VALUE	FEES
M20223684 DESC OF WORK: INSTALL NEW RADO	M PRMT R ON MITIGATIO	ISSUED ON SYSTEM	1,900 01/16/25 01/	16/26 0	45.00	0	45.00
PARTIES INVOLVED: GEN CONTRA CLAR PROPOWNER DOMIN	ITY RADON SO NIKA DANIEL	DLUTIONS					
APPLICATION TOTALS PROJECT TOTALS				0	45.00 45.00	0	45.00 45.00



PERMITS ISSUED ANALYSIS

JANUARY 2025

DEPARTMENT: COMMUNITY DEVELOPMEN PROJECT : BUSINESS REGISTRATION

APPLICATION REF	EST COST	LOCATION OWNER			PARCEL CODE			
63281	0		ALGONQUIN ROAD D HOMETOWN LTD		19-35-451-009			
PERMIT NUMBER OB20223744 DESC OF WORK:	TYPE BIZ REG	STATUS ISSUED	EST COST ISSUED 0 01/30/2	EXPIRES 5	PERMITS 01/01/25 - EST VALUE 0	01/31/25 FEES .00	PERMITS YEAR EST VALUE 0	TO DATE FEES .00
BUSINESS REGIST "SUGAR AND SPIC PARTIES INVOLVED: PROPOWNER PATI TENANT SUGA	E CUSTOM CRE	FOWN LTD	ATIONS					
APPLICATION TOTALS						.00		. 00
65902	0		H RANDALL ROAD E CENTER LLC		03-08-103-003			
PERMIT NUMBER	ТҮРЕ	STATUS	EST COST ISSUED	EXPIRES	PERMITS 01/01/25 - EST VALUE	· 01/31/25 FEES	PERMITS YEAR EST VALUE	TO DATE FEES
OB20223677 DESC OF WORK: COREY'S BAGELS BUSINESS REGIST PARTIES INVOLVED:	BIZ REG	ISSUED	0 01/10/2		O O	.00	O	.00
PROPOWNER BROA	DSMORE CENTE IE KAPLAN	ER LLC						
APPLICATION TOTALS PROJECT TOTALS					0	.00 .00	0	. 00 . 00

DETAIL



DETAIL


PERMITS ISSUED ANALYSIS

JANUARY 2025

DEPARTMENT: COMMUNITY DEVELOPMEN PROJECT : WATER HEATER/ SOFTENER

APPLICATION REF	EST COST				PARCEL CODE			
65740	2,599	OWNER 511 SKYLII BERRY ELLI			19-33-276-010			
PERMIT NUMBER	ТҮРЕ	STATUS	EST COST ISSUED	EXPIRES	PERMITS 01/01/25 EST VALUE	- 01/31/25 FEES	PERMITS YEAR	R TO DATE FEES
P20223649 DESC OF WORK: PROVIDE AND INST NECESSARY PARTS PARTIES INVOLVED: GEN CONTRA BLACK PROPOWNER BERRY	P PERM R ALL A NEW 5 AND FITTING DIAMOND PL	ISSUED O-GALLON G/ S BG & MECH :	2,599 01/09/25 AS WATER HEATER WIT	07/08/25	0	10.00	0	10.00
APPLICATION TOTALS						10.00		10.00
65877	2,136	12 ROSE H ROSS, BAR	ILL COURT RY J & NANCY L		03-08-152-015			
PERMIT NUMBER P20223636 DESC OF WORK: PROVIDE AND INST	TYPE P PERM R ALL 50 GALL	STATUS ISSUED ON WATER HI	EST COST ISSUED 2,136 01/08/25 EATER	EXPIRES 07/07/25	PERMITS 01/01/25 EST VALUE 0	- 01/31/25 FEES 10.00	PERMITS YEAH EST VALUE 0	R TO DATE FEES 10.00
PARTIES INVOLVED: GEN CONTRA BLACK PROPOWNER ROSS, PLUMBING BLACK		NANCY L						
APPLICATION TOTALS 65891	2,258	1521 GLAC	ER PARKWAY DONALD B CHERYL		19-35-479-003	10.00		10.00
PERMIT NUMBER P20223686 DESC OF WORK: WATER HEATER REP	TYPE P PERM R PLACEMENT	STATUS ISSUED	EST COST ISSUED 2,258 01/16/25	EXPIRES 07/15/25	PERMITS 01/01/25 EST VALUE 0	- 01/31/25 FEES 10.00	PERMITS YEAH EST VALUE O	R TO DATE FEES 10.00
PARTIES INVOLVED: GEN CONTRA DRF T PROPOWNER RICHA PLUMBING DRF T		LD B CHERY	-					
APPLICATION TOTALS						10.00		10.00
65918	3,000	1 GRAYHAWI			18-36-426-006			

KATOR, JOHN E/CINDY A LOKKEN



PERMITS 01/01/25 - 01/3		EAR TO DAT	·E					
PERMITS 01/01/23 - 01/3 PERMIT NUMBER			T COST ISSUED	EXPIRES	EST VALUE	FEES	EST VALUE	FEES
DEPARTMENT: COMMUNI	TY DEVELOPMEN		JA	NUARY 2025				
	EATER/ SOFTENER							DETAIL
APPLICATION REF	EST COST LOC OWN	ATION IER			PARCEL CODE			
P20223712 DESC OF WORK:	P PERM R IS	SUED	3,000 01/23/2	5 07/22/25	0	10.00	0	10.00
	ACE EXISTING 40	GAL WATER	HEATER					
PROPOWNER KATO	ER GUARD PLUMBIN R, JOHN E/CINDY ER GUARD PLUMBIN	A LOKKEN						
APPLICATION TOTALS						10 00		10 00
APPLICATION TOTALS	1.078 18	STEVEN COU	IRT		19-28-302-053	10.00		10.00
APPLICATION TOTALS 65929	1,078 18 DOD		RT R BONNIE J		19-28-302-053	10.00		10.00
					19-28-302-053 PERMITS 01/01/25		PERMITS YEAF	
65929 PERMIT NUMBER	DOD TYPE ST	GE, DAVID	R BONNIE J ST COST ISSUED	EXPIRES	PERMITS 01/01/25 EST VALUE	- 01/31/25 FEES	EST VALUE	R TO DATE FEES
65929 PERMIT NUMBER P20223727 DESC OF WORK:	DOD TYPE ST	GE, DAVID ATUS ES SUED	R BONNIE J		PERMITS 01/01/25	- 01/31/25		R TO DATE
65929 PERMIT NUMBER P20223727 DESC OF WORK: INSTALL NEW 40 PARTIES INVOLVED: PROPOWNER DODG	DOD TYPE ST P PERM R IS	GE, DAVID ATUS ES SSUED	R BONNIE J ST COST ISSUED		PERMITS 01/01/25 EST VALUE	- 01/31/25 FEES	EST VALUE	R TO DATE FEES
65929 PERMIT NUMBER P20223727 DESC OF WORK: INSTALL NEW 40 PARTIES INVOLVED: PROPOWNER DODG	DOD TYPE ST P PERM R IS GAL WATER HEATER E, DAVID R BONNI	GE, DAVID ATUS ES SSUED	R BONNIE J ST COST ISSUED		PERMITS 01/01/25 EST VALUE	- 01/31/25 FEES	EST VALUE	R TO DATE FEES



DETAIL

PERMITS ISSUED ANALYSIS

JANUARY 2025

DEPARTMENT: COMMUNITY DEVELOPMEN PROJECT : PLUMBING

APPLICATION REF	EST COST	LOCATION OWNER		PARCEL CODE			
65868	12,333	3601 BUNK ROBERT RO	ER HILL DRIVE BOTHAM	18-36-227-017	,		
	TVDE	CTATUC		PERMITS 01/01/25		PERMITS YEAR	-
PERMIT NUMBER P20223683 DESC OF WORK:	TYPE PLUMBING	STATUS COMPLT	EST COST ISSUED EXPIRES 12,333 01/16/25 07/15/2		FEES 45.00	EST VALUE 0	FEES 45.00
EXISTING SHOWER TRIM KIT AND VA		NDING SHOW	ER BASE				
PARTIES INVOLVED: GEN CONTRA CHIC/		TEMS LLC D	BA BATH FITTER				
PROPOWNER ROBE PLUMBING CHIC		TEMS LLC D	BA BATH FITTER				
APPLICATION TOTALS					45.00		45.00
65881	6,000		ALGONQUIN ROAD	19-30-426-020			
		SAHARA HO	LDINGS LLC				
				PERMITS 01/01/25	- 01/31/25	PERMITS YEAR	TO DATE
PERMIT NUMBER	TYPE	STATUS	EST COST ISSUED EXPIRES	EST VALUE	FEES	EST VALUE	FEES
B20223696 DESC OF WORK:	REMODEL C	ISSUED	6,000 01/21/25 01/21/2	6,000	340.00	6,000	340.00
ADD HALF BATHROO BATHROOM-7'x8"	OM,ONE TOILE	T, ONE HAN	D SINK AND ONE MOP SINK				
PARTIES INVOLVED: GEN CONTRA ARMAI	ND'S PLUMBTN		ΔΤΤΟΝ ΗΕΔΤΤΝΟ				
PROPOWNER SAHAI TENANT TEJ	RA HOLDINGS		ATION, HEATING				
APPLICATION TOTALS					340.00		340.00
PROJECT TOTALS				6,000	385.00	6,000	385.00




DETAIL

PERMITS ISSUED ANALYSIS

JANUARY 2025

DEPARTMENT: COMMUNITY DEVELOPMEN PROJECT : ELEVATOR/ ESCALATOR

APPLICATION REF	EST COST	LOCATION OWNER		P	ARCEL CODE			
65807	4,755		MAIN STREET	1	9-34-126-006	5		
		MAIN 115	INC					
				PERM	ITS 01/01/25	5 - 01/31/25	PERMITS YEAR	TO DATE
PERMIT NUMBER	TYPE	STATUS	EST COST ISSUED EXPI		VALUE	FEES	EST VALUE	FEES
v20223716	ELEVATOR	C ISSUED	4,755 01/24/25 01/2	24/26	0	85.00	0	85.00
DESC OF WORK:								
			CATE PIT STOP SWITCH					
AND PIPING, REL		GHT SWITCH	AND PIPING					
PARTIES INVOLVED:								
GEN CONTRA CARL		SERVICES						
PROPOWNER MAIN	I IIS INC							
APPLICATION TOTALS						85.00		85.00
PROJECT TOTALS					0	85.00	0	85.00



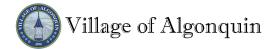
DETAIL

PERMITS ISSUED ANALYSIS

JANUARY 2025

DEPARTMENT: COMMUNITY DEVELOPMEN PROJECT : SIGN/ BANNER

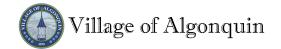
DAININER							DETAIL
EST COST	LOCATION OWNER			PARCEL CODE			
1,200				03-05-151-005			
	KENSINGTON	DEVELOPMENT PART	NERS INC				
						PERMITS YEAR	
						EST VALUE	FEES 135.00
		, , ,	,,	Ū	200100	Ū	200100
:							
		NERS INC					
	1110						
					135.00		135.00
1,000				03-05-151-005			
	KENSINGTON	DEVELOPMENT PART	NERS INC				
						PERMITS YEAF	
						EST VALUE	FEES 75.00
		, , ,	,,	·		Ũ	
	GN NON ILLU	MINATED					
•							
		NERS INC					
					75 00		75.00
500	1721 SOUTH	RANDALL ROAD		03-05-151-005	75.00		75.00
	KENSINGTON	DEVELOPMENT PART	NERS INC				
				PERMITS 01/01/25	- 01/31/25	PERMITS YEAR	R TO DATE
TYPE	STATUS	EST COST ISSUED	EXPIRES	EST VALUE	FEES	EST VALUE	FEES 203.00
SIGN GRINL	1330ED	500 01/15/2	5 07/12/25	0	203.00	0	203.00
		ING MONUMENT SIDE	A				
:							
		NERS INC					
					202 00		203.00
1.200	1721 SOUTH	RANDALL ROAD		03-05-151-005	203.00		203.00
<u> </u>			NERS INC	000 000 101 000			
				PERMITS 01/01/25	- 01/31/25	PERMITS_YEAR	R TO DATE
TYPE	STATUS	EST COST ISSUED	EXPIRES	EST VALUE	FEES	EST VALUE	FEES
	EST COST 1,200 TYPE SIGN GRNE FIRST WATCH WER TO THESE SINGTON DEVEL FORD AND SIGN 1,000 TYPE SIGN GRNE SUSPENDED SI SIGN C SUSPENDED SI SIGN C SIGN C SIGN DEVEL FORD AND SIGN TYPE SIGN GRNE C TENAT FACES READ FIRST WA SINGTON DEVEL FORD AND SIGN 1,200	EST COST LOCATION OWNER 1,200 1721 SOUTH KENSINGTON TYPE STATUS SIGN GRND ISSUED FIRST WATCH BREAKFAST B WER TO THESE SIGNS TO CO SINGTON DEVELOPMENT PART FORD AND SIGN INC 1,000 1721 SOUTH KENSINGTON TYPE STATUS SIGN GRND ISSUED SUSPENDED SIGN NON ILLU SIGN C SIGN GRND ISSUED SUSPENDED SIGN NON ILLU SIGN C SIGN DEVELOPMENT PART FORD AND SIGN INC 500 1721 SOUTH KENSINGTON TYPE STATUS SIGN GRND ISSUED C TENAT FACES INTO EXIST READ FIRST WATCH SIGTON DEVELOPMENT PART FORD AND SIGN INC 1,200 1721 SOUTH KENSINGTON	EST COST LOCATION OWNER 1,200 1721 SOUTH RANDALL ROAD KENSINGTON DEVELOPMENT PART TYPE STATUS EST COST ISSUED SIGN GRND ISSUED 1,200 01/09/2 FIRST WATCH BREAKFAST BRUNCH LUNCH WER TO THESE SIGNS TO CONNECTIONS : SINGTON DEVELOPMENT PARTNERS INC FORD AND SIGN INC 1,000 1721 SOUTH RANDALL ROAD KENSINGTON DEVELOPMENT PART TYPE STATUS EST COST ISSUED SIGN GRND ISSUED 1,000 01/13/2 SUSPENDED SIGN NON ILLUMINATED SIGN C : SINGTON DEVELOPMENT PARTNERS INC FORD AND SIGN INC 500 1721 SOUTH RANDALL ROAD KENSINGTON DEVELOPMENT PARTNERS INC FORD AND SIGN INC TYPE STATUS EST COST ISSUED SIGN GRND ISSUED 500 01/13/2 C TENAT FACES INTO EXISTING MONUMENT SIDE READ FIRST WATCH : SINGTON DEVELOPMENT PARTNERS INC FORD AND SIGN INC 1,200 1721 SOUTH RANDALL ROAD KENSINGTON DEVELOPMENT PARTNERS INC FORD AND SIGN INC	EST COST LOCATION OWNER 1,200 1721 SOUTH RANDALL ROAD KENSINGTON DEVELOPMENT PARTNERS INC TYPE STATUS EST COST ISSUED EXPIRES SIGN GRND ISSUED 1,200 01/09/25 07/08/25 FIRST WATCH BREAKFAST BRUNCH LUNCH WER TO THESE SIGNS TO CONNECTIONS SINGTON DEVELOPMENT PARTNERS INC FORD AND SIGN INC 1,000 1721 SOUTH RANDALL ROAD KENSINGTON DEVELOPMENT PARTNERS INC TYPE STATUS EST COST ISSUED EXPIRES SIGN GRND ISSUED 1,000 01/13/25 07/12/25 SUSPENDED SIGN NON ILLUMINATED SIGN C SINGTON DEVELOPMENT PARTNERS INC 500 1721 SOUTH RANDALL ROAD KENSINGTON DEVELOPMENT PARTNERS INC TYPE STATUS EST COST ISSUED EXPIRES SIGN GRND ISSUED 500 01/13/25 07/12/25 C TENAT FACES INTO EXISTING MONUMENT SIDE A READ FIRST WATCH SINGTON DEVELOPMENT PARTNERS INC 1,200 1721 SOUTH RANDALL ROAD KENSINGTON DEVELOPMENT SINC 1,200 1721 SOUTH RANDALL ROAD KENSINGTON DEVELOPMENT PARTNERS INC 1,200 1721 SOUTH RANDALL ROAD KENSINGTON DEVELOPMENT PARTNERS INC	EST COST LOCATION OWNER PARCEL CODE 1,200 1/21 SOUTH RANDALL ROAD KENSINGTON DEVELOPMENT PARTNERS INC 03-05-151-005 TYPE STATUS EST COST ISSUED EXPIRES SIGN GRND ISSUED 1,200 01/09/25 07/08/25 0 FIRST WATCH BREAKFAST BRUNCH LUNCH WER TO THESE SIGNS TO CONNECTIONS PERMITS 01/01/25 SINGTON DEVELOPMENT PARTNERS INC 03-05-151-005 FORD AND SIGN INC 03-05-151-005 SISINGTON DEVELOPMENT PARTNERS INC 03-05-151-005 SUSPENDED SIGN NON ILLUMINATED 03-05-151-005 SUSPENDED SIGN NON ILLUMINATED SINGTON DEVELOPMENT PARTNERS INC 500 1721 SOUTH RANDALL ROAD KENSINGTON DEVELOPMENT PARTNERS INC 03-05-151-005 SUSPENDED SIGN NON ILLUMINATED SIGN GRND ISSUED 1,000 01/13/25 07/12/25 0 SUNGTON DEVELOPMENT PARTNERS INC 03-05-151-005 EST VALUE SINGTON DEVELOPMENT PARTNERS INC 03-05-151-005 EST VALUE SIGN GRND ISSUED 500 01/13/25 07/12/25 0 0 C TENAT FACES INTO EXISTING MONUMENT SIDE A READ FIRST WATCH EST COST ISSUED EXPIRES PERMITS 01/01/25 SINGTON DEVELOPMENT PARTNERS INC 03-05-151-005 0 C TENAT FACES INTO EXISTING MONUMENT SIDE A READ FIRST WATCH 03-05-151-005 SINGTON DEVELOPMENT PARTNERS INC <	EST COST LOCATION OWNER PARCEL CODE 1,200 1,200 12001 03-05-151-005 KENSINGTON DEVELOPMENT PARTNERS INC 03-05-151-005 EST VALUE TYPE STATUS EST COST ISSUED EXPIRES SIGN GRND ISSUED 1,200 01/09/25 07/08/25 0 135.00 FIRST WATCH BREAKFAST BRUNCH LUNCH	EST COST LOCATION OWNER PARCEL CODE 1,200 1721 SOUTH RANDALL ROAD KENSINGTON DEVELOPMENT PARTNERS INC 03-05-151-005 TYPE STATUS EST COST ISSUED EXPIRES STGN GRND ISSUED PERMITS 01/01/25 - 01/31/25 PERMITS YEAR FIRST WATCH BREAKFAST BRUNCH LUNCH WER TO THESE SIGNS TO CONNECTIONS 0 135.00 0 0 SINGTON DEVELOPMENT PARTNERS INC FORD AND SIGN INC 03-05-151-005 135.00 0 1,000 1721 SOUTH RANDALL ROAD KENSINGTON DEVELOPMENT PARTNERS INC 03-05-151-005 135.00 SUSPENDED SIGN NON ILLUMINATED SIGN CON DEVELOPMENT PARTNERS INC FORD AND SIGN INC PERMITS 01/01/25 - 01/31/25 PERMITS YEAR SUSPENDED SIGN NON ILLUMINATED SIGN CON DEVELOPMENT PARTNERS INC FORD AND SIGN INC 75.00 75.00 0 SUSPENDED SIGN NON ILLUMINATED SIGN GRND ISSUED 500 01/13/25 07/12/25 0 75.00 0 SUSPENDED SIGN NON ILLUMINATED SIGN GRND ISSUED 500 01/13/25 07/12/25 0 203.00 0 TYPE STATUS EST COST ISSUED EXPIRES SIGN GRND ISSUED SUSPENDED SIGN INC 75.00 75.00 SUSPENDED SIGN NON ILLUMINATED SIGN GRND ISSUED 500 01/13/25 07/12/25 0 203.00 0 SUSPENDED SIGN TON DEVELOPMENT PARTNERS INC FORD AND SIGN INC 75.00 203.00 0 C TENAT FACES IN



PERMITS ISSUED ANALYSIS S20223663 SIGN GRND ISSUED 1,200 01/13/25 07/12/25 0 135.00 JANUARY 2025 0 135.00 1,200 01/13/25 07/12/25 0 135.00	0 135.00	
DEPARTMENT: COMMUNITY DEVELOPMEN PROJECT : SIGN/ BANNER		DETAIL
APPLICATION REF EST COST LOCATION OWNER	PARCEL CODE	
DESC OF WORK: INSTALL SIGN B FIRST WATCH BREAKFAST BRUNCH LUNCH		
PARTIES INVOLVED: PROPOWNER KENSINGTON DEVELOPMENT PARTNERS INC SIGN SANFORD AND SIGN INC		
APPLICATION TOTALS	135.00	135.00
65185 1,720 1430 EAST ALGONQUIN ROAD RMS PROPERTIES	19-35-161-021	
PERMIT NUMBER TYPE STATUS EST COST ISSUED EXPIRES	PERMITS 01/01/25 - 01/31/25 EST VALUE FEES E	PERMITS YEAR TO DATE ST VALUE FEES
S20223637 SIGN GRND ISSUED 1,720 01/08/25 07/07/25	0 269.00	0 269.00
DESC OF WORK: INSTALLATION OF 2 REPLACEMENT TENANT PANELS ON THE EXIST MONUMENT SIGN- GOODWILL PARTIES INVOLVED: GEN CONTRA DOYLE SIGNS INC PROPOWNER RMS PROPERTIES SIGN DOYLE SIGNS INC		
APPLICATION TOTALS	269.00	269.00
65702 8,260 3000 BROADSMORE DRIVE	03-07-226-001	
NORTHPOINT DEVELOPMENT LLC		
PERMIT NUMBER TYPE STATUS EST COST ISSUED EXPIRES S20223731 SIGN GRND ISSUED 8,260 01/29/25 07/28/25 DESC OF WORK:	PERMITS 01/01/25 - 01/31/25 EST VALUE FEES E 0 75.00	PERMITS YEAR TO DATE ST VALUE FEES 0 75.00
NEW WALL SIGN, SINGLE-FACE, NON-ILLUMINATED 70"H, 338"W, 162.98 SQ FT-WERNER CO PARTIES INVOLVED:		
PROPOWNER NORTHPOINT DEVELOPMENT LLC SIGN SIGNARAMA CARPENTERSVILLE		
APPLICATION TOTALS	75.00	75.00
65705 5,426 1640 SOUTH RANDALL ROAD	03-06-226-006	
SHERRY DEVOGE		
PERMIT NUMBER TYPE STATUS EST COST ISSUED EXPIRES	PERMITS 01/01/25 - 01/31/25 EST VALUE FEES E	PERMITS YEAR TO DATE ST VALUE FEES
S20223691 SIGN GRND ISSUED 5,426 01/21/25 07/20/25	0 135.00	0 135.00
DESC OF WORK: NEW WALL SIGN, ILLUMINATED. 4.46' X 15', 66.90 SQ FT PRIME IV HYDRATION & WELLNESS PARTIES INVOLVED:		
PROPOWNER SHERRY DEVOGE		




SIGN BRIGHT LIGHT SIGN CO				
DEPARTMENT: COMMUNITY DEVELOPMEN PROJECT : SIGN/ BANNER				DETAIL
APPLICATION REF EST COST LOCATION	PARCEL CODE			
OWNER TENANT PRIME IV HYDRATION AND WELLNESS				
APPLICATION TOTALS		135.00		135.00
65711 800 2281 STONEGATE ROAD CALATLANTIC GROUP, INC. (A LENNAR CORP)	03-05-300-010T			
PERMIT NUMBER TYPE STATUS EST COST ISSUED EXPIRES	PERMITS 01/01/25 - EST VALUE	FEES	PERMITS YEA EST VALUE	FEES
S20223631 SIGN GRND ISSUED 800 01/06/25 07/05/25 DESC OF WORK: NON-ILLUMINTED DOUBLE FACE SIGN - ALGONQUIN MEADOWS	0	40.00	0	40.00
PARTIES INVOLVED: PROPOWNER CALATLANTIC GROUP, INC. (A LENNAR CORP) SIGN THE SHOP BB				
APPLICATION TOTALS		40.00		40.00
65744 5,810 2208 LAKE COOK ROAD ALGONQUIN COUNTY LINE LLC	19-35-477-056			
	PERMITS 01/01/25 -	01/31/25	PERMITS YEA	R TO DATE
PERMIT NUMBER TYPE STATUS EST COST ISSUED EXPIRES	EST VALUE	FEES	EST VALUE	FEES
S20223627 SIGN GRND ISSUED 5,810 01/06/25 07/05/25 DESC OF WORK: NEW WALL SIGN, SINGLE FACE, ILLUMINATED 15.8"H X 186"W, 20.4083 SQ FT-ORTHOILLINOIS REHAB PARTIES INVOLVED: GEN CONTRA SIGNS NOW PROPOWNER ALGONQUIN COUNTY LINE LLC	U	135.00	0	135.00
SIGN SIGNS NOW				
APPLICATION TOTALS 65745 1,050 2208 LAKE COOK ROAD	19-35-477-056	135.00		135.00
ALGONQUIN COUNTY LINE LLC	15 55 477 050			
PERMIT NUMBER TYPE STATUS EST COST ISSUED EXPIRES	PERMITS 01/01/25 - EST VALUE	FEES	PERMITS YEA	FEES
S20223630 SIGN GRND ISSUED 1,050 01/06/25 07/05/25 DESC OF WORK: MONUMENT SIGN, DOUBLE FACE, ILLUMINATED 15.8"H X 186"W, 20.4083 SQ FT-ORTHOILLINOIS REHAB PARTIES INVOLVED: GEN CONTRA SIGNS NOW PROPOWNER ALGONQUIN COUNTY LINE LLC SIGN SIGNS NOW	0	135.00	0	135.00
APPLICATION TOTALS		135.00		135.00



PERMITS ISSUED ANALYSIS

65824 3,000 2298 COUNTY LINE ROAD 19-32-351-021 HARRIS TR SVGS BANK TR 11 5374

PERMIT NUMBER	ТҮРЕ	STATUS	EST COST		EXPIRES	PERMITS 01/01/25 EST VALUE	- 01/31/25 FEES	PERMITS YE	AR TO DATE FEES
DEPARTMENT: COMMUNI PROJECT : SIGN/ E		N		54	10ART 2023				DETAIL
APPLICATION REF	EST COST	LOCATION				PARCEL CODE			
S20223617 DESC OF WORK: NON-ILLUMINATED MEDI-WEIGHT LOS PARTIES INVOLVED: GEN CONTRA RAIN PROPOWNER HARR SIGN RAIN	S BOW SIGNS	TH RAISED	LETTERING	01/06/2	5 07/05/25	0	75.00	0	75.00
APPLICATION TOTALS							75.00		75.00
65865	1,600		TY LINE ROA			19-32-351-021			
		HARRIS TR	SVGS BANK	TR 11 5	374				
						PERMITS 01/01/25		PERMITS YE	AR TO DATE
PERMIT NUMBER S20223615	TYPE SIGN GRND	STATUS ISSUED	EST_COST		EXPIRES 5 07/05/25	EST VALUE	FEES 75.00	EST VALUE	FEES 75.00
DESC OF WORK: NON-ILLUMINATED LETTERS & LOGO, PARTIES INVOLVED: GEN CONTRA RAIN PROPOWNER HARF	PAN SIGN WI WEST ELEVAT BOW SIGNS	TH RAISED ION. MEDI-	LAZER CUT A WEIGHT LOSS	ACRYLIC		, , , , , , , , , , , , , , , , , , ,	15100	Ū	1,5100
APPLICATION TOTALS							75.00		75.00
65875	8,000	1520 SOUT SHERRY DE	H RANDALL F VOGE	ROAD		03-06-226-006			
	TVDE	CTATUC		TCCUED	EVETEC	PERMITS 01/01/25		PERMITS YE	
PERMIT NUMBER S20223657 DESC OF WORK:	TYPE SIGN GRND	STATUS ISSUED	EST COST 8,000		EXPIRES 5 07/08/25	EST VALUE 0	FEES 135.00	EST VALUE 0	FEES 135.00
SINGLE-FACE, IL 5.5'H X 11.6, 6 PARTIES INVOLVED: GEN CONTRA ASSO PROPOWNER SHER	5.1 SQ FT-SI CIATED ELECT	GN A - TWI RICAL CONT	N PEAKS						
APPLICATION TOTALS							135.00		135.00
65876	9,000		H RANDALL F	ROAD		03-06-226-006			
		SHERRY DE	VUGE						
						PERMITS 01/01/25	- 01/31/25	PERMITS YE	AR TO DATE



PERMITS ISSUED ANALYSIS

PERMITS ISSUED		T ISSUED EXPIRES EST VALUE JANUARY 2025	FEES EST V	ALUE FEES		
DEPARTMENT: COMMUNITY PROJECT : SIGN/ BANN						DETAIL
APPLICATION REF	EST COST LOCATION OWNER		PARCEL CODE			
5.1 X 10.9, 57.31 PARTIES INVOLVED: GEN CONTRA ASSOCIA PROPOWNER SHERRY	SIGN GRND ISSUED INATED WALL SIGN-LE SQ FT-TWIN PEAKS, S TED ELECTRICAL CONT	IGN B	0	135.00	0	135.00
APPLICATION TOTALS				135.00		135.00
65889		H RANDALL ROAD E CENTER LLC	03-08-103-0	03		
	DRUADSMUR	E CENTER LLC				
PERMIT NUMBER	TYPE STATUS	EST COST ISSUED EXPIRES	PERMITS 01/01/ EST VALUE		PERMITS YEA	
S20223715 DESC OF WORK: SINGLE-FACE, ILLUM AVANT GARDE- 24X10 PARTIES INVOLVED: ELECTRCIAN CENTRAL GEN CONTRA FASTSIG	SIGN GRND ISSUED IINATED WALL SIGN 18, 18 SQ FT STATES SIGNS NS IORE CENTER LLC	2,315 01/24/25 07/23/25	O O	FEES 135.00	UNDER CONTRACTOR OF CONTRACTON	FEES 135.00
APPLICATION TOTALS PROJECT TOTALS			0	135.00 1,892.00	0	135.00 1,892.00
DEPARTMENT TOTALS			984,586	71,030.74	984,586	71,030.74
REPORT TOTALS			984,586	71,030.74	984,586	71,030.74
		PERMITS ISSUED	122		122	

** END OF REPORT - Generated by Heena Lee **



VILLAGE OF ALGONQUIN BUILDING PERMIT ACTIVITY REPORT WITH CONTRACTORS

Report Period: 1/1/2025 - 1/31/2025

Application No: 62799	Project:	NEW RESIDENT		NG	Location:	115	ELLIS	RD
Permit: CERTIFICATE OF OCC	UPANCY RES	Issue Date:	01/16/2025	Contractor:	LENNAR		Ph	one No: 847-652-7233
Application No: 62823	Project:	ADDITION/ BUIL	ропт сом	MERCIAL	Location:	115	EASTGATE	DR
Permit: CERTIFICATE OF OCC	UPANCY RES	Issue Date:	01/02/2025	Contractor:	SMC CONSTRUCTION SE	RVICES	Ph	one No: 630-488-7310
Application No: 62914	Project:	NEW RESIDENT		NG	Location:	109	ELLIS	RD
Permit: CERTIFICATE OF OCC	UPANCY RES	Issue Date:	01/16/2025	Contractor:	LENNAR		Ph	one No: 847-652-7233
Application No: 63015	Project:	NEW RESIDENT	IAL BUILDI	NG	Location:	117	ELLIS	RD
Permit: CERTIFICATE OF OCC	UPANCY RES	Issue Date:	01/16/2025	Contractor:	LENNAR		Ph	one No: 847-652-7233
Application No: 63267	Project:	REMODEL/ REP.	AIR COMME	RCIAL	Location:	501	E ALGONQUIN	I RD
Permit: TEMP CERTIFICATE O	CCUPANCY	Issue Date:	01/16/2025	Contractor:	USMAN BUILDERS		Ph	one No: 847-845-8745
Application No: 63281	Project:	BUSINESS REG	ISTRATION		Location:	2029	E ALGONQUIN	I RD
Permit: BUSINESS REGISTRAT	ΓΙΟΝ	Issue Date:	01/30/2025	Contractor:	SUGAR AND SPICE CUST	OM CRE	ATIONS Ph	one No: 815-575-7524
Application No: 63301	Project:	SIGN/ BANNER			Location:	1721	S RANDALL	RD
Permit: SIGN GROUND OR FR	EESTANDING	Issue Date:	01/09/2025	Contractor:	SANFORD AND SIGN INC		Ph	one No: 262-448-1448
Application No: 63304	Project:	SIGN/ BANNER			Location:	1721	S RANDALL	RD
Permit: SIGN GROUND OR FR	EESTANDING	Issue Date:	01/13/2025	Contractor:	SANFORD AND SIGN INC		Ph	one No: 262-448-1448
Application No: 63305	Project:	SIGN/ BANNER			Location:	1721	S RANDALL	RD
Permit: SIGN GROUND OR FR	EESTANDING	Issue Date:	01/13/2025	Contractor:	SANFORD AND SIGN INC		Ph	one No: 262-448-1448

1

Application No: 63313	Project:	SIGN/ BANNER			Location:	1721 S	RANDALL	RD
Permit: SIGN GROUND OR FRE	EESTANDING	Issue Date:	01/13/2025	Contractor:	SANFORD AND SIGN INC		Phone	No: 262-448-1448
Application No: 64016	Project:	NEW RESIDENT	IAL BUILDIN	NG	Location:	4161	WANDERLUST	DR
Permit: CERTIFICATE OF OCCU	UPANCY RES	Issue Date:	01/07/2025	Contractor:	ADVANTAGE CONTRACT	OR SOLUTIN	IS Phone	No: 847-841-8905
Application No: 64564	Project:	NEW RESIDENT	IAL BUILDIN	NG	Location:	218	RHINEBECK	WAY
Permit: TEMP CERTIFICATE O	CCUPANCY	Issue Date:	01/15/2025	Contractor:	DELTA CARPENTRY CON	TRACTORS	Phone	No : 690-973-7655
Permit: WATER METER		Issue Date:	01/15/2025	Contractor:	S3 PLUMBING AND MECH	IANICAL	Phone	• No: 847-783-0088
Application No: 64569	Project:	NEW RESIDENT	IAL BUILDIN	NG	Location:	214	RHINEBECK	WAY
Permit: TEMP CERTIFICATE O	CCUPANCY	Issue Date:	01/22/2025	Contractor:	DELTA CARPENTRY CON	TRACTORS	Phone	No: 690-973-7655
Permit: WATER METER		Issue Date:	01/22/2025	Contractor:	S3 PLUMBING AND MECH	IANICAL	Phone	• No: 847-783-0088
Application No: 64572	Project:	NEW RESIDENT	IAL BUILDIN	NG	Location:	208	RHINEBECK	WAY
		NEW RESIDENT Issue Date:			Location: DELTA CARPENTRY CON			WAY No: 690-973-7655
Application No: 64572 Permit: TEMP CERTIFICATE OC Permit: WATER METER			01/02/2025	Contractor:		TRACTORS	Phone	
Permit: TEMP CERTIFICATE O	CCUPANCY	Issue Date: Issue Date:	01/02/2025 01/02/2025	Contractor: Contractor:	DELTA CARPENTRY CON	TRACTORS	Phone	• No : 690-973-7655
Permit: TEMP CERTIFICATE OG Permit: WATER METER	CCUPANCY Project:	Issue Date: Issue Date:	01/02/2025 01/02/2025 IAL BUILDIN	Contractor: Contractor: NG	DELTA CARPENTRY CON S3 PLUMBING AND MECH	TRACTORS IANICAL 206	Phone Phone RHINEBECK	• No: 690-973-7655 • No: 847-783-0088
Permit: TEMP CERTIFICATE OG Permit: WATER METER Application No: 64574	CCUPANCY Project:	Issue Date: Issue Date: NEW RESIDENT	01/02/2025 01/02/2025 IAL BUILDIN 01/21/2025	Contractor: Contractor: NG Contractor:	DELTA CARPENTRY CON S3 PLUMBING AND MECH	TRACTORS IANICAL 206 TRACTORS	Phone Phone RHINEBECK Phone	• No: 690-973-7655 • No: 847-783-0088 WAY
Permit: TEMP CERTIFICATE OG Permit: WATER METER Application No: 64574 Permit: TEMP CERTIFICATE OG	CCUPANCY Project:	Issue Date: Issue Date: NEW RESIDENT Issue Date:	01/02/2025 01/02/2025 IAL BUILDIN 01/21/2025 01/21/2025	Contractor: Contractor: NG Contractor: Contractor:	DELTA CARPENTRY CON S3 PLUMBING AND MECH Location: DELTA CARPENTRY CON	TRACTORS IANICAL 206 TRACTORS	Phone Phone RHINEBECK Phone	• No: 690-973-7655 • No: 847-783-0088 • WAY • No: 690-973-7655
Permit: TEMP CERTIFICATE OG Permit: WATER METER Application No: 64574 Permit: TEMP CERTIFICATE OG Permit: WATER METER Application No: 64575	CCUPANCY Project: CCUPANCY Project:	Issue Date: Issue Date: NEW RESIDENT Issue Date: Issue Date: NEW RESIDENT	01/02/2025 01/02/2025 IAL BUILDIN 01/21/2025 01/21/2025 IAL BUILDIN	Contractor: Contractor: NG Contractor: Contractor: NG	DELTA CARPENTRY CON S3 PLUMBING AND MECH Location: DELTA CARPENTRY CON S3 PLUMBING AND MECH	TRACTORS IANICAL 206 TRACTORS IANICAL 204	Phone Phone RHINEBECK Phone Phone RHINEBECK	• No: 690-973-7655 • No: 847-783-0088 WAY • No: 690-973-7655 • No: 847-783-0088
Permit: TEMP CERTIFICATE OG Permit: WATER METER Application No: 64574 Permit: TEMP CERTIFICATE OG Permit: WATER METER	CCUPANCY Project: CCUPANCY Project:	Issue Date: Issue Date: NEW RESIDENT Issue Date: Issue Date: NEW RESIDENT	01/02/2025 01/02/2025 IAL BUILDIN 01/21/2025 01/21/2025 IAL BUILDIN 01/16/2025	Contractor: Contractor: Contractor: Contractor: NG Contractor:	DELTA CARPENTRY CON S3 PLUMBING AND MECH Location: DELTA CARPENTRY CON S3 PLUMBING AND MECH Location:	TRACTORS IANICAL 206 TRACTORS IANICAL 204	Phone Phone RHINEBECK Phone Phone RHINEBECK	• No: 690-973-7655 • No: 847-783-0088 WAY • No: 690-973-7655 • No: 847-783-0088 • No: 847-783-0088 WAY

Application No: 64577 Proje	ct: NEW RESIDENTIAL BUIL	DING	Location:	391	WEST POINT	CIR
Permit: TEMP CERTIFICATE OCCUPAN	CY Issue Date: 01/13/202	5 Contractor:	DELTA CARPENTRY CO	NTRACTORS	Phone	≥ No: 690-973-7655
Permit: WATER METER	Issue Date: 01/13/202	5 Contractor:	S3 PLUMBING AND MEC	HANICAL	Phone	• No: 847-783-0088
Application No: 64639 Proje	ct: NEW RESIDENTIAL BUIL	DING	Location:	2621	LENORE	LN
Permit: WATER METER	Issue Date: 01/28/202	5 Contractor:	HD PLUMBING AND HEA	TING INC	Phone	e No: 224-535-8443
Application No: 64643 Proje	ct: NEW RESIDENTIAL BUIL	DING	Location:	2940	HARNISH	DR
Permit: WATER METER	Issue Date: 01/28/202	5 Contractor:	HD PLUMBING AND HEA	TING INC	Phone	No: 224-535-8443
Permit: TEMP CERTIFICATE OCCUPAN	CY Issue Date: 01/29/202	5 Contractor :	D R HORTON INC		Phone	• No: 847-362-9100
Application No: 64661 Proje	ct: NEW RESIDENTIAL BUIL	DING	Location:	200	RHINEBECK	WAY
Permit: WATER METER	Issue Date: 01/31/202	5 Contractor:	S3 PLUMBING AND MEC	HANICAL	Phone	≥ No: 847-783-0088
Application No: 64677 Proje	ct: REMODEL/ REPAIR COM	MERCIAL	Location:	2375	S RANDALL	RD
Permit: CERTIFICATE OF OCCUPANCY	RES Issue Date: 01/13/202	5 Contractor:	KINDRED HOMES INC		Phone	• No: 855-928-7281
Application No: 64683 Proje	ct: NEW RESIDENTIAL BUIL	DING	Location:	398	WEST POINT	CIR
Permit: WATER METER	Issue Date: 01/31/202	5 Contractor:	S3 PLUMBING AND MEC	HANICAL	Phone	• No: 847-783-0088
Application No: 64684 Proje	ct: NEW RESIDENTIAL BUIL	DING	Location:	400	WEST POINT	CIR
Permit: TEMP CERTIFICATE OCCUPAN	CY Issue Date: 01/15/202	5 Contractor :	DELTA CARPENTRY COM	NTRACTORS	Phone	No: 690-973-7655
Permit: WATER METER	Issue Date: 01/15/202	5 Contractor :	S3 PLUMBING AND MEC	HANICAL	Phone	• No: 847-783-0088
Application No: 64784 Proje	ct: NEW RESIDENTIAL BUIL	DING	Location:	396	WEST POINT	CIR
Permit: WATER METER	Issue Date: 01/31/202	5 Contractor :	S3 PLUMBING AND MEC	HANICAL	Phone	e No: 847-783-0088
Application No: 64844 Proje	ct: REMODEL/ REPAIR COM	MERCIAL	Location:	1944 \$	S RANDALL	RD

Permit: CERTIFICATE OF OCCUPANCY RES Issue Date: 01/16/2025 Contractor: MIDWEST CONSTRUCTION PARTNERS

Phone No: 630-956-1482

Application No: 64878	Project:	NEW RESIDENT		IG	Location:	8	LIAM	СТ
Permit: TEMP CERTIFICATE OCC	UPANCY	Issue Date:	01/06/2025	Contractor:	ADVANTAGE CONTRACT	OR SOLUT	INS	Phone No: 847-841-8905
Permit: WATER METER		Issue Date:	01/07/2025	Contractor:	HD PLUMBING AND HEAT	ING INC		Phone No: 224-535-8443
Application No: 64919	Project:	NEW RESIDENT		IG	Location:	4110	WANDER	RLUST DR
Permit: TEMP CERTIFICATE OCC	UPANCY	Issue Date:	01/16/2025	Contractor:	ADVANTAGE CONTRACT	OR SOLUT	INS	Phone No: 847-841-8905
Application No: 64920	Project:	NEW RESIDENT	IAL BUILDIN	IG	Location:	4130	WANDER	RLUST DR
Permit: TEMP CERTIFICATE OCC	UPANCY	Issue Date:	01/27/2025	Contractor:	ADVANTAGE CONTRACT	OR SOLUT	INS	Phone No: 847-841-8905
Permit: WATER METER		Issue Date:	01/27/2025	Contractor:	HD PLUMBING AND HEAT	ING INC		Phone No: 224-535-8443
Application No: 64923	Project:	NEW RESIDENT		IG	Location:	2936	HARNISH	I DR
Permit: TEMP CERTIFICATE OCC	UPANCY	Issue Date:	01/28/2025	Contractor:	D R HORTON INC			Phone No: 847-362-9100
Application No: 65185	Project:	SIGN/ BANNER			Location:	1430	E ALGONO	UIN RD
Permit: SIGN GROUND OR FREE	STANDING	Issue Date:	01/08/2025	Contractor:	DOYLE SIGNS INC			Phone No: 630-543-9490
Application No: 65295	Project:	REMODEL/ REP	AIR COMME	RCIAL	Location:	1700	S RANDAL	L RD
Permit: DEMO LIMITED COM		Issue Date:	01/06/2025	Contractor:	SNK CONSTRUCTION INC	C		Phone No: 224-529-2979
Permit: REMODEL/ REPAIR COM	MERCIAL	Issue Date:	01/06/2025	Contractor:	SNK CONSTRUCTION INC	C		Phone No: 224-529-2979
Application No: 65470	Project:	REMODEL/ REP	AIR RESIDE	NTIAL	Location:	530		K CIR
Permit: REMODEL/ REPAIR RESI	DENTIAL	Issue Date:	01/09/2025	Contractor:	KIAN GOODARZI			Phone No: 773-751-8192
Permit: CERTIFICATE OF OCCUP	PANCY RES	Issue Date:	01/10/2025	Contractor:	KIAN GOODARZI			Phone No: 773-751-8192
Application No: 65494	Project:	FIRE SPRINKLE	R		Location:	2575	W ALGONG	UIN RD

Permit: FIRE SPRINKLER	Issue Date: 01/21/2025	Contractor: JBC FIRE PROTECTION		Phone N	lo: 815-546-1441
Application No: 65499 Project:	ADDITION/ BUILDOUT COM	IMERCIAL Location:	2298	COUNTY LINE	RD
Permit: CERTIFICATE OF OCCUPANCY RE	S Issue Date: 01/13/2025	Contractor: NHI CONSTRUCTION		Phone N	lo : 630-302-1086
Application No: 65617 Project:	REMODEL/ REPAIR COMM	ERCIAL Location:	1505 S	RANDALL	RD
Permit: REMODEL/ REPAIR COMMERCIAL	Issue Date: 01/27/2025	Contractor: PETRA DEVELOPMENT	GROUP INC	Phone N	lo : 847-742-0541
Application No: 65627 Project:	FIRE SPRINKLER	Location:	501 E	ALGONQUIN	RD
Permit: FIRE SPRINKLER	Issue Date: 01/16/2025	Contractor: USMAN BUILDERS		Phone N	lo : 847-845-8745
Application No: 65646 Project:	ROOF	Location:	1300	MEGHAN	AVE
Permit: ROOF	Issue Date: 01/09/2025	Contractor: STRATFORD CONSTRUC	CTION INC	Phone N	lo : 630-855-9297
Application No: 65666 Project:	REMODEL/ REPAIR RESIDE	ENTIAL Location:	1226	PIONEER	RD
Permit: REMODEL/ REPAIR RESIDENTIAL	Issue Date: 01/29/2025	Contractor: LITTLE MAX CONSTRUC	TION LLC	Phone N	lo : 773-226-1071
Application No: 65683 Project:	FIRE ALARM	Location:	2575 W	ALGONQUIN	RD
Permit: FIRE ALARM	Issue Date: 01/21/2025	Contractor: AMERICAN LOW VOLTAG	GE SOLUTION	NS, LLC Phone N	lo : 779-233-7918
Application No: 65702 Project:	SIGN/ BANNER	Location:	3000	BROADSMORE	DR
Permit: SIGN GROUND OR FREESTANDIN	G Issue Date: 01/29/2025	Contractor: SIGNARAMA CARPENTE	RSVILLE	Phone N	lo : 847-783-4870
Application No: 65705 Project:	SIGN/ BANNER	Location:	1640 S	RANDALL	RD
Permit: SIGN GROUND OR FREESTANDIN	G Issue Date: 01/21/2025	Contractor: BRIGHT LIGHT SIGN CO		Phone N	lo : 847-550-8902
Application No: 65706 Project:	KITCHEN HOOD DUCT COM	MMERCIAL Location:	1723 S	RANDALL	RD
Permit: KITCHEN HOOD AND DUCT COM	Issue Date: 01/27/2025	Contractor: FOX VALLEY FIRE & SAF	ETY	Phone N	lo : 847-695-5990
Application No: 65711 Project:	SIGN/ BANNER	Location:	2281	STONEGATE	RD

Permit: SIGN GROUND OR FREESTAN	DING Issue Date:	01/06/2025	Contractor: ⊤	HE SHOP BB		Phor	ne No: 312-285-5061
Application No: 65739 Proje	ect: WINDOWS			Location:	19	SHADE TREE	СТ
Permit: WINDOWS	Issue Date:	01/06/2025	Contractor: R	ENEWAL BY ANDERSO	N	Phor	ne No: 847-486-4040
Application No: 65740 Proje	ect: WATER HEATER	R/ SOFTENE	R	Location:	511	SKYLINE	DR
Permit: PLUMBING REPLACE	Issue Date:	01/09/2025	Contractor: B	LACK DIAMOND PLBG	& MECH INC	Phor	ne No: 815-444-0979
Application No: 65744 Proje	ect: SIGN/ BANNER			Location:	2208	LAKE COOK	RD
Permit: SIGN GROUND OR FREESTAN	DING Issue Date:	01/06/2025	Contractor: S	IGNS NOW		Phor	ne No: 815-398-8371
Application No: 65745 Proje	ect: SIGN/ BANNER			Location:	2208	LAKE COOK	RD
Permit: SIGN GROUND OR FREESTAN	DING Issue Date:	01/06/2025	Contractor: S	IGNS NOW		Phor	ne No: 815-398-8371
Application No: 65747 Proje	ect: REMODEL/ REP	AIR RESIDE	NTIAL	Location:	11	WALBRIDGE	ст
Permit: REMODEL/ REPAIR RESIDENT	IAL Issue Date:	01/23/2025	Contractor: N	IATRIX HOME SOLUTIO	NS	Phor	ne No: 773-678-2004
Application No: 65749 Proje	ect: FIRE ALARM			Location:	2511	COUNTY LINE	RD
Permit: ELECTRIC BASIC	Issue Date:	01/02/2025	Contractor: A	LARM DETECTION SYS	TEMS INC	Phor	ne No: 630-299-1107
Application No: 65751 Proje	ect: FIRE ALARM			Location:	2501	COUNTY LINE	RD
Permit: FIRE ALARM	Issue Date:	01/02/2025	Contractor: A	LARM DETECTION SYS	TEMS INC	Phor	ne No: 630-299-1107
Application No: 65770 Proje	ect: WINDOWS			Location:	9 N	N HUBBARD	ST
Permit: WINDOWS	Issue Date:	01/02/2025	Contractor: C	ONSTANCE KAZUN		Phor	ne No: 847-207-0694
Application No: 65776 Proje	ect: REMODEL/ REP	AIR RESIDE	NTIAL	Location:	110	ARQUILLA	DR
Permit: REMODEL/ REPAIR RESIDENT	IAL Issue Date:	01/02/2025	Contractor: IN	NCREDIBLE BUILDERS	INC	Phor	ne No: 847-980-0442
Application No: 65785 Proje	ect: WINDOWS			Location:	350	COUNTRY	LN

Permit: WINDOWS	Issue Date:	01/06/2025	Contractor:	RENEWAL BY ANDERSON	1	Pho	ne No: 847-486-4040
Application No: 65791 Pr	roject: DRIVEWAY/ API	PROACH		Location:	1192	HOLLY	LN
Permit: DRIVEWAY/ APPROACH	Issue Date:	01/28/2025	Contractor:	KAPLAN PAVING, LLC		Pho	ne No: 847-996-3693
Application No: 65793 Pr	roject: REMODEL/ REF		RCIAL	Location:	1473	S RANDALL	RD
Permit: CERTIFICATE OF OCCUPAN	NCY RES Issue Date:	01/16/2025	Contractor:	J&J'S REMODELING & DE	COR INC	Pho	ne No: 331-588-8585
Application No: 65807 Pr	roject: ELEVATOR/ ES	CALATOR		Location:	115	N MAIN	ST
Permit: ELEVATOR INSTALL PERMIT	T COM Issue Date:	01/24/2025	Contractor:	CARLSEN ELEVATOR SEF	RVICES	Pho	ne No: 630-968-5232
Application No: 65815 Pr	roject: ADDITION/ BUIL		MERCIAL	Location:	2200	S RANDALL	RD
Permit: ADDITION/ BUILDOUT COM	MERCIAL Issue Date:	01/09/2025	Contractor:	MCNELLY SERVICES INC		Pho	ne No: 847-726-9400
Application No: 65816 Pr	roject: HVAC			Location:	4280	WHITEHALL	LN
Permit: HVAC (AC+FURNACE) REPL	LACE RES Issue Date:	01/03/2025	Contractor:	MCHENRY HEATING AND	AIR	Pho	ne No: 815-444-9900
Application No: 65824 Pr	roject: SIGN/ BANNER			Location:	2298	COUNTY LINE	RD
Permit: SIGN GROUND OR FREEST,	TANDING Issue Date:	01/06/2025	Contractor:	RAINBOW SIGNS		Pho	ne No: 815-675-6750
Application No: 65826 Pr	roject: REMODEL/ REF		RCIAL	Location:	2204	LAKE COOK	RD
Permit: TEMP CERTIFICATE OCCUP	PANCY Issue Date:	01/30/2025	Contractor:	L & L BUILDERS INC		Pho	ne No: 815-721-7303
Application No: 65832 Pr	roject: ELECTRIC GEN	ERATOR		Location:	790	CIRCLE	DR
Permit: GENERATOR	Issue Date:	01/06/2025	Contractor:	TSWT ACQUISITION INC		Pho	ne No: 708-349-6090
Application No: 65833 Pr	roject: FIRE ALARM			Location:	2298	COUNTY LINE	RD
Permit: FIRE ALARM	Issue Date:	01/13/2025	Contractor:	SUPERIOR FIRE & SECUR	RITY LLC	Pho	ne No: 815-299-3473
Application No: 65837 Pr	roject: REMODEL/ REP		NTIAL	Location:	2000	CLOVERDALE	E LN

Permit: REMODEL/ REPAIR RESIDE	NTIAL Issue Da	ate: 01/02/2025	Contractor:	SCHAFER BROTHERS	REMODELIN	IG INC	Phone No: 815-893-6201
Application No: 65840 Pr	oject: NEW RESID	ENTIAL BUILDI	NG	Location:	4180	WANDER	LUST DR
Permit: NEW RESIDENTIAL BUILDIN	NG Issue Da	ate: 01/14/2025	Contractor:	ADVANTAGE CONTRAC	CTOR SOLUT	TINS	Phone No: 847-841-8905
Application No: 65847 Pr	oject: FIRE SPRIN	KLER		Location:	2375	S RANDALI	- RD
Permit: FIRE SPRINKLER	Issue Da	nte: 01/02/2025	Contractor:	FIRE GUARD OF ILLING	DIS INC		Phone No: 815-363-5520
Application No: 65848 Pr	oject: WINDOWS			Location:	534	SKYLINE	DR
Permit: WINDOWS	Issue Da	ate: 01/14/2025	Contractor:	RENEWAL BY ANDERS	ON		Phone No: 847-486-4040
Application No: 65856 Pr	oject: FIRE ALARM	1		Location:	1721	S RANDALI	- RD
Permit: FIRE ALARM	Issue Da	nte: 01/06/2025	Contractor:	CUSTOMIZED PROTEC	TION SERVI	ICES INC	Phone No: 630-963-2410
Application No: 65858 Pr	oject: FENCE			Location:	4150	WANDER	LUST DR
Permit: FENCE	Issue Da	ate: 01/06/2025	Contractor:	FENCE CONNECTION I	NC		Phone No: 847-622-8860
Application No: 65865 Pr	oject: SIGN/ BANN	ER		Location:	2298	COUNTY	LINE RD
Permit: SIGN GROUND OR FREEST	ANDING Issue Da	ate: 01/06/2025	Contractor:	RAINBOW SIGNS			Phone No: 815-675-6750
Application No: 65866 Pr	oject: NEW RESID	ENTIAL BUILDI	NG	Location:	2720	HARNISH	DR
Permit: NEW RESIDENTIAL BUILDIN	NG Issue Da	ate: 01/31/2025	Contractor:	ADVANTAGE CONTRAC	CTOR SOLUT	TINS	Phone No: 847-841-8905
Application No: 65867 Pr	oject: WINDOWS			Location:	1411	YOSEMIT	E PKWY
Permit: WINDOWS	Issue Da	nte: 01/06/2025	Contractor:	WINDOW NATION			Phone No: 860-578-2271 (Work)
Application No: 65868 Pr	oject: PLUMBING			Location:	3601	BUNKER	HILL DR
Permit: PLUMBING	Issue Da	ate: 01/16/2025	Contractor:	CHICAGO BATH SYSTE	MS LLC DB	A BATH FITTER	Phone No: 847-770-6719
Application No: 65869 Pr	oject: WINDOWS			Location:	633	SURREY	LN

Permit: WINDOWS		Issue Date:	01/08/2025	Contractor:	INSTALL PARTNERS LLC			Phone No: 817-933-4766
Application No: 65870 F	Project:	WINDOWS			Location:	750	MAJESTI	IC DR
Permit: WINDOWS		Issue Date:	01/03/2025	Contractor:	POWER HOME REMODE	LING GRO	OUP LLC	Phone No: 888-736-6335 X 2391
Application No: 65871 F	Project:	REMODEL/ REP	AIR RESIDE	NTIAL	Location:	327	CIRCLE	DR
Permit: REMODEL/ REPAIR RESID	DENTIAL	Issue Date:	01/21/2025	Contractor:	SCHAFER BROTHERS RE	EMODELII	NG INC	Phone No: 815-893-6201
Application No: 65872 F	Project:	ELECTRIC			Location:	3	CARDIFF	ст
Permit: ELECTRIC BASIC		Issue Date:	01/08/2025	Contractor:	REIN ELECTRIC INC			Phone No: 847-343-8697
Application No: 65873 F	Project:	ELECTRIC			Location:	115	S MAIN	ST
Permit: ELECTRIC BASIC		Issue Date:	01/06/2025	Contractor:	KAPITAL ELECTRIC COM	PANY		Phone No: 630-833-2389
Application No: 65874 F	Project:	HVAC			Location:	1670	PRESTO	N ST
Permit: HVAC (AC+FURNACE) REF	PLACE RES	S Issue Date:	01/10/2025	Contractor:	AIR BLUE HEATING AND	COOLING	G INC	Phone No: 847-947-8331
Application No: 65875 F	Project:	SIGN/ BANNER			Location:	1520	S RANDAL	L RD
Permit: SIGN GROUND OR FREES	STANDING	Issue Date:	01/09/2025	Contractor:	ALTAIR SIGN AND LIGHT			Phone No: 678-539-0443
Application No: 65876 F	Project:	SIGN/ BANNER			Location:	1520	S RANDAL	L RD
Permit: SIGN GROUND OR FREES	STANDING	Issue Date:	01/09/2025	Contractor:	ALTAIR SIGN AND LIGHT			Phone No: 678-539-0443
Application No: 65877 F	Project:	WATER HEATER	/ SOFTENEI	ર	Location:	12	ROSE HI	LL CT
Permit: PLUMBING REPLACE		Issue Date:	01/08/2025	Contractor:	BLACK DIAMOND PLBG 8	& MECH IN	NC	Phone No: 815-444-0979
Application No: 65879 F	Project:	FIRE SPRINKLE	R		Location:	1723	S RANDAL	L RD
Permit: FIRE SPRINKLER		Issue Date:	01/09/2025	Contractor:	ABSOLUTE FIRE PROTEC	CTION		Phone No: 815-877-2410
Application No: 65880 F	Project:	HVAC			Location:	1507	MILLBRC	DOK DR

Permit: HVAC (AC+FURNACE) REPLACE RE	ES Issue Date:	01/09/2025	Contractor:	ARS OF ILLINOIS			Phone No: 630-438-6945
Permit: HVAC (AC+FURNACE) REPLACE RE	ES Issue Date:	01/09/2025	Contractor:	ARS OF ILLINOIS			Phone No: 630-438-6945
Application No: 65881 Project:	PLUMBING			Location:	2575	W ALGONQU	JIN RD
Permit: REMODEL/ REPAIR COMMERCIAL	Issue Date:	01/21/2025	Contractor:	ARMAND'S PLUMBING F	REFRIGERA	TION, HEATING	Phone No: 773-593-0968
Application No: 65882 Project:	SOLAR PANEL			Location:	1009	DR. JOHN	BURKEIDR
Permit: SOLAR PANEL	Issue Date:	01/09/2025	Contractor:	BRS FIELD OPS, LLC			Phone No: 385-482-0045
Application No: 65884 Project:	DEMOLITION			Location:	910	W ALGONQU	JIN RD
Permit: DEMOLITION	Issue Date:	01/24/2025	Contractor:	KOPETSKY BUILDERS			Phone No: 847-344-8849
Application No: 65889 Project:	SIGN/ BANNER			Location:	2385	S RANDALL	RD
Permit: SIGN GROUND OR FREESTANDING	Issue Date :	01/24/2025	Contractor:	FASTSIGNS			Phone No: 847-551-3033
Application No: 65890 Project:	WINDOWS			Location:	560	TENBY	WAY
Application No: 65890Project:Permit: WINDOWS		01/15/2025	Contractor:	Location: FELDCO FACTORY DIRE			WAY Phone No: 708-437-4100
Permit: WINDOWS							
Permit: WINDOWS	Issue Date:	R/ SOFTENE	R	FELDCO FACTORY DIRE	ECT LLC 1521	GLACIER	Phone No: 708-437-4100
Permit: WINDOWS Application No: 65891 Project:	Issue Date: WATER HEATER Issue Date:	R/ SOFTENE	R	FELDCO FACTORY DIRE	ECT LLC 1521	GLACIER	Phone No: 708-437-4100 PKWY Phone No: 630-615-4580
Permit: WINDOWSApplication No: 65891Project:Permit: PLUMBING REPLACE	Issue Date: WATER HEATER Issue Date:	8/ SOFTENE 01/16/2025	R Contractor:	FELDCO FACTORY DIRE	ECT LLC 1521 RTY SOLUTI 1750	GLACIER ONS CHARLES	Phone No: 708-437-4100 PKWY Phone No: 630-615-4580
Permit: WINDOWSApplication No: 65891Project:Permit: PLUMBING REPLACEProject:Application No: 65892Project:	Issue Date: WATER HEATER Issue Date: FENCE Issue Date:	8/ SOFTENE 01/16/2025	R Contractor:	FELDCO FACTORY DIRE	ECT LLC 1521 RTY SOLUTI 1750	GLACIER ONS CHARLES	Phone No: 708-437-4100 PKWY Phone No: 630-615-4580 AVE Phone No: 224-575-6438
Permit: WINDOWSApplication No: 65891Project:Permit: PLUMBING REPLACEProject:Application No: 65892Project:Permit: FENCEProject:	Issue Date: WATER HEATER Issue Date: FENCE Issue Date: HVAC	2/ SOFTENE 01/16/2025 01/23/2025	R Contractor: Contractor:	FELDCO FACTORY DIRE	ECT LLC 1521 RTY SOLUTI 1750 ANDSCAPIN 1321	GLACIER IONS CHARLES IG INC LEXINGTO	Phone No: 708-437-4100 PKWY Phone No: 630-615-4580 AVE Phone No: 224-575-6438
Permit: WINDOWS Application No: 65891 Permit: PLUMBING REPLACE Application No: 65892 Project: Permit: FENCE Application No: 65893 Project: Permit: HVAC (AC+FURNACE) REPLACE REPLACE	Issue Date: WATER HEATER Issue Date: FENCE Issue Date: HVAC	2/ SOFTENE 01/16/2025 01/23/2025	R Contractor: Contractor:	FELDCO FACTORY DIRE Location: DRF TRUSTED PROPER Location: PANORAMA FENCE & LA Location:	ECT LLC 1521 RTY SOLUTI 1750 ANDSCAPIN 1321	GLACIER IONS CHARLES IG INC LEXINGTO	Phone No: 708-437-4100 PKWY Phone No: 630-615-4580 AVE Phone No: 224-575-6438 ON DR

Application No: 65895	Project:	STORAGE CONTAINER	Loc	ation: 1180	MILLCREE	K LN
Permit: TEMPORARY STRUCT	URE	Issue Date: 01/21/2025	Contractor: SUSAN YATE	S GUZIK	I	Phone No: 312-618-8166
Application No: 65897	Project:	DECK	Loc	ation: 102	N HUBBARD	ST
Permit: DECK		Issue Date: 01/15/2025	Contractor: O G RENOVA	TIONS	I	Phone No:
Application No: 65900	Project:	FIRE SPRINKLER	Loc	ation: 2204	LAKE COC	OK RD
Permit: FIRE SPRINKLER		Issue Date: 01/21/2025	Contractor: AUTOMATIC	FIRE SYSTEMS INC	; I	Phone No: 815-654-7449
Application No: 65902	Project:	BUSINESS REGISTRATION	Loc	ation: 2375	S RANDALL	RD
Permit: BUSINESS REGISTRA	ΓΙΟΝ	Issue Date: 01/10/2025	Contractor: LAURIE KAPI	_AN	I	Phone No: 847-489-3401
Application No: 65903	Project:	RADON SYSTEM	Loc	ation: 1415	SPRING HI	LL DR
Permit: MECHANICAL PERMIT	RES	Issue Date: 01/16/2025	Contractor: CLARITY RAI	DON SOLUTIONS	I	Phone No: 847-526-2606
Application No: 65904	Project:	REMODEL/ REPAIR RESIDE	NTIAL Loc	ation: 808	OCEOLA	DR
Permit: REMODEL/ REPAIR RE	SIDENTIAL	Issue Date: 01/16/2025	Contractor: PGC CONST	RUCTION	I	Phone No: 847-622-8085
Application No: 65907	Project:	FIRE ALARM	Loc	ation: 121	S RANDALL	RD
Permit: FIRE ALARM		Issue Date: 01/23/2025	Contractor: NITECH FIRE	AND SECURITY IN		Phone No: 630-307-8805
Application No: 65911	Project:	NEW RESIDENTIAL BUILDI	NG Loc	ation: 2730	HARNISH	DR
Permit: NEW RESIDENTIAL BU	IILDING	Issue Date: 01/31/2025	Contractor: ADVANTAGE	CONTRACTOR SO	LUTINS	Phone No: 847-841-8905
Application No: 65912	Project:	SHED	Loc	ation: 700	REGAL	LN
Permit: SHED PIERS		Issue Date: 01/22/2025	Contractor: TUFF SHED			Phone No: 847-768-1505
Application No: 65915	Project:	SIDING	Loc	ation: 215	LAKE	DR
Permit: SIDING		Issue Date: 01/22/2025	Contractor: ROBINS NES	T INC. STANLEY RC	OOFING CO	Phone No: 847-393-5100

Application No: 65916	Project:	SOLAR PANEL	Location:	1	COMPTON	СТ
Permit: SOLAR PANEL		Issue Date: 01/24/2025	Contractor: SUNRUN INSTALLATION	I SERVICES	Phone	No: 630-943-1083
Application No: 65917	Project:	SOLAR PANEL	Location:	10	BUNKER HILL	СТ
Permit: SOLAR PANEL		Issue Date: 01/30/2025	Contractor: CANNON SOLAR		Phone	No: 713-438-8611
Application No: 65918	Project:	WATER HEATER/ SOFTENE	R Location:	1	GRAYHAWK	СТ
Permit: PLUMBING REPLACE		Issue Date: 01/23/2025	Contractor: CENTER GUARD PLUME	BING	Phone	No: 847-406-8883
Application No: 65929	Project:	WATER HEATER/ SOFTENE	R Location:	18	STEVEN	СТ
Permit: PLUMBING REPLACE		Issue Date: 01/28/2025	Contractor: KWIK SERV PLUMBING		Phone	No: 847-957-3000
Application No: 65935	Project:	FENCE	Location:	216	RHINEBECK	WAY
Permit: FENCE		Issue Date: 01/29/2025	Contractor: PARAMOUNT FENCE		Phone	No: 847-628-5502
Application No: 65936	Project:	DOORS	Location:	7	KENSINGTON	СТ
Permit: DOOR		Issue Date: 01/30/2025	Contractor: HOME DEPOT USA		Phone	No: 630-832-4049
Application No: 65939	Project:	ROOF	Location:	71	N RIVER	RD
Permit: ROOF		Issue Date: 01/31/2025	Contractor: JASON BROOKS		Phone	No: 224-629-0323
End of Report						